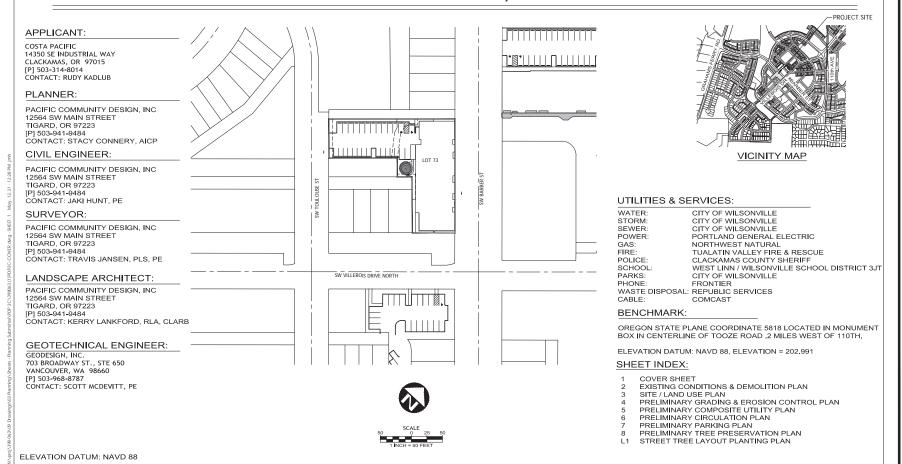
PHASE 2 CENTRAL MODIFICATION VILLEBOIS VILLAGE MIXED-USE PRELIMINARY DEVELOPMENT PLAN

TL 2100, TOWNSHIP 3 SOUTH, RANGE 1 WEST, SECTION 15 W.M. CITY OF WILSONVILLE. OREGON









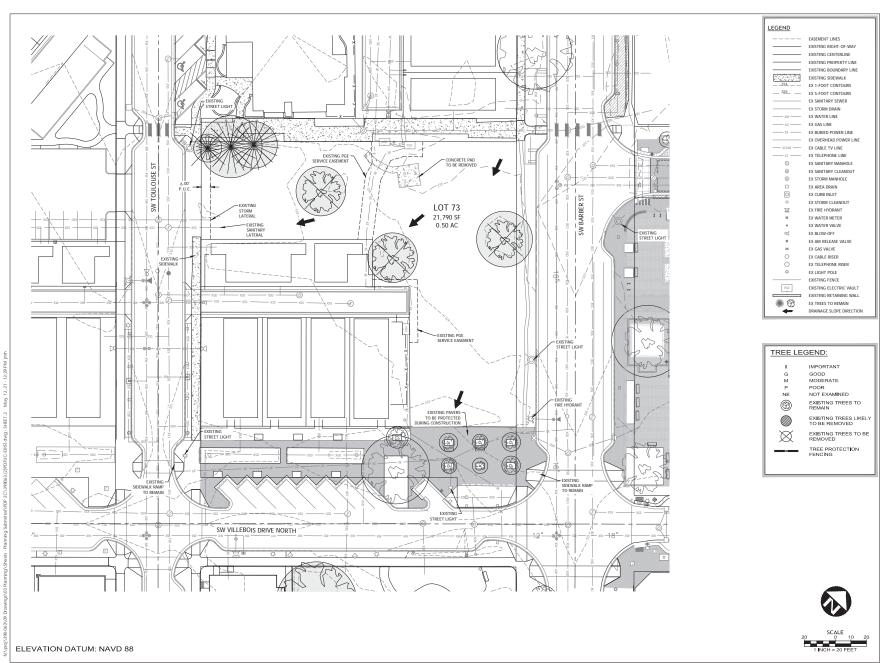
REVISIONS DATE DESCRIPTION

PDP 2C MOD VILLEBOIS VILLAGE MIXED-USE

> Preliminary Development Plan

> > COVER SHEET

2nd Submittal Date: 05/14/2021









(T) 503-941-9484 GEODESIGN, INC

REVISIONS
DATE DESCRIPTION

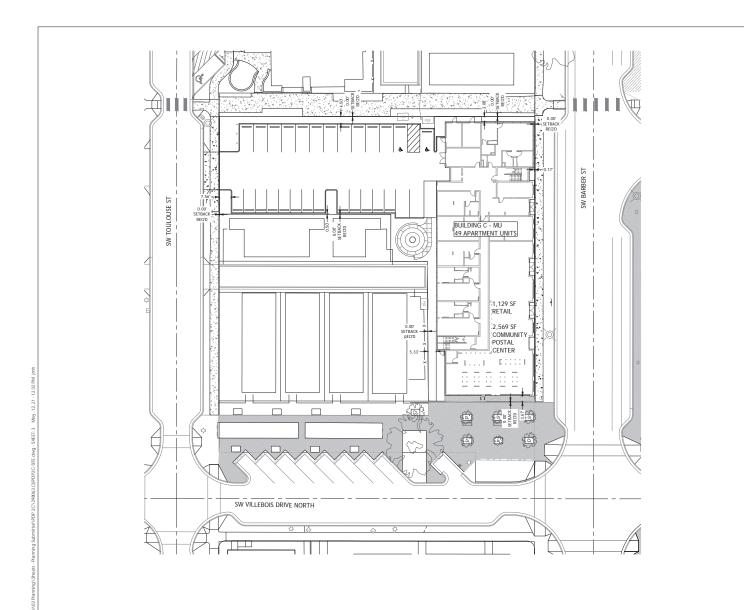
PDP 2C MOD VILLEBOIS VILLAGE MIXED-USE

> Preliminary Development Plan

EXISTING
CONDITIONS
AND
DEMOLITION
PLAN

2nd Submittal Date: 05/14/2021

2



LEGEND EXISTING RIGHT-OF-WAY - EXISTING CENTERLINE ---- PROPOSED PUBLIC UTILITY EASEMEN — — PROPOSED BUILDING SETBACK - PROPOSED PROPERTY LINE - EXISTING PROPERTY LINE PDP BOUNDARY LINE PROPOSED HANDICAP RAMP PROPOSED A.C. PAVING PROPOSED SIDEWALK PROPOSED SIDEWALK BY OTHERS EXISTING SIDEWALK

LEGEND:

MU MIXED USE OCCUPANCY

LOT/UNIT COUNT:

APARTMENT UNITS

TOTAL

LAND AREA TABLE:

TOTAL AREA: BUILDING: 0.25 AC PARKING LOT: 0.18 AC LANDSCAPE: 0.06 AG PATIO: 0.01 AC

AVG. DENSITY PER NET ACRE:

98 UNITS / AC









12564 SW Main Street Tigard, OR 97223 [T] 503-941-9484 GEODESIGN, INC

REVISIONS

DATE DESCRIPTION

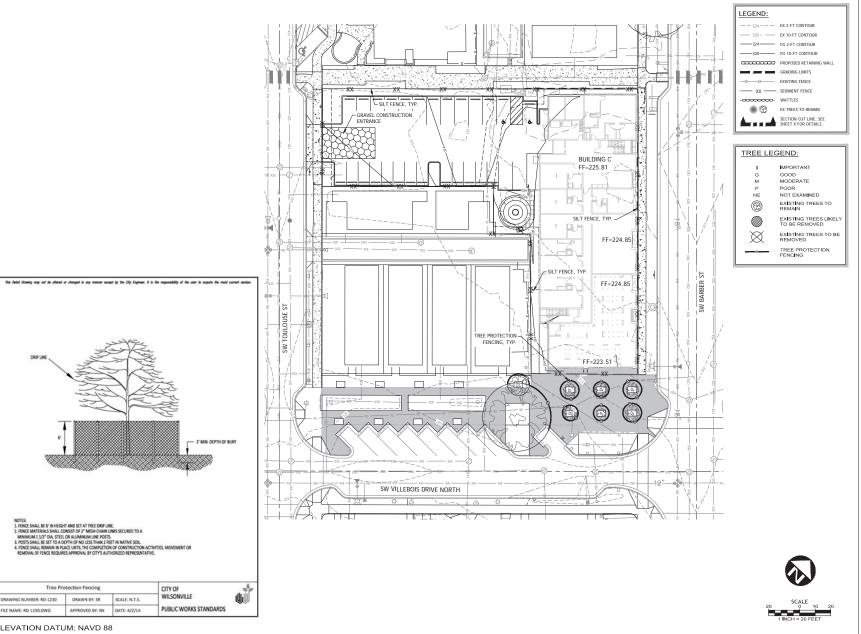
PDP 2C MOD VILLEBOIS VILLAGE MIXED-USE

> Preliminary Development Plan

SITE/ LAND USE PLAN

2nd Submittal Date: 05/14/2021

ELEVATION DATUM: NAVD 88









REVISIONS

DESCRIPTION

DATE

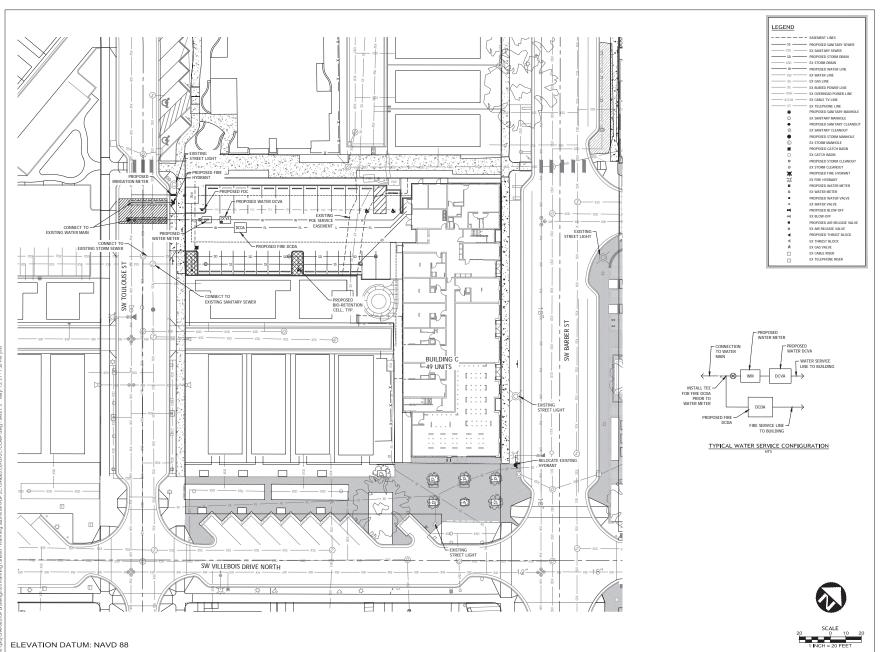
PDP 2C MOD VILLEBOIS VILLAGE MIXED-USE

> Preliminary Development Plan

PRELIMINARY GRADING & EROSION CONTROL PLAN

2nd Submittal Date: 05/14/2021

ELEVATION DATUM: NAVD 88









12564 SW Main Street Tigard, OR 97223 [T] 503-941-9484 GEODESIGN, INC

REVISIONS

DATE DESCRIPTION

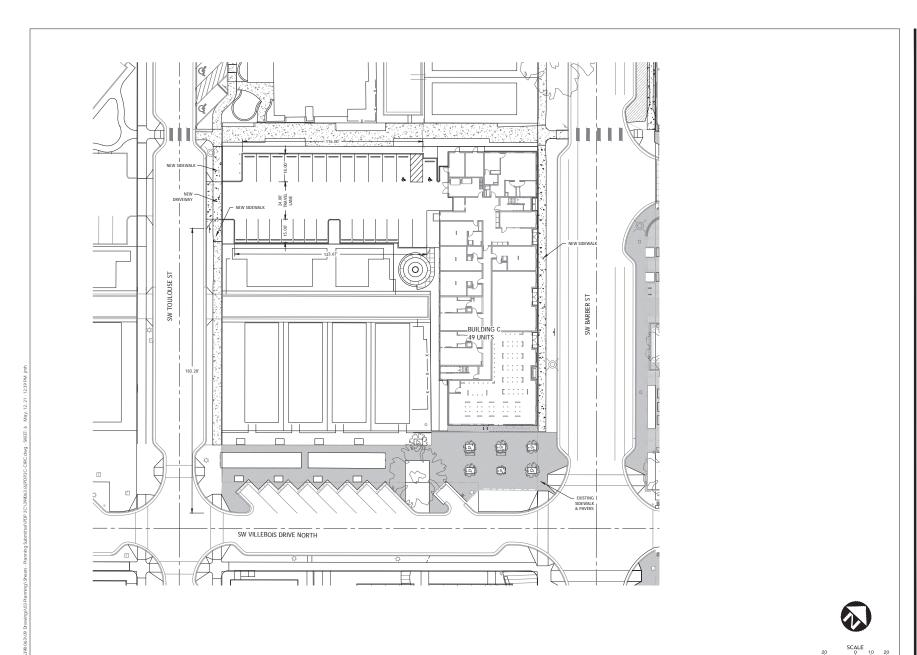
PDP 2C MOD VILLEBOIS VILLAGE MIXED-USE

> Preliminary Development Plan

PRELIMINARY COMPOSITE UTILITY PLAN

2nd Submittal Date: 05/14/2021

5



ELEVATION DATUM: NAVD 88







GEODESIGN, INC

REVISIONS
DATE DESCRIPTION

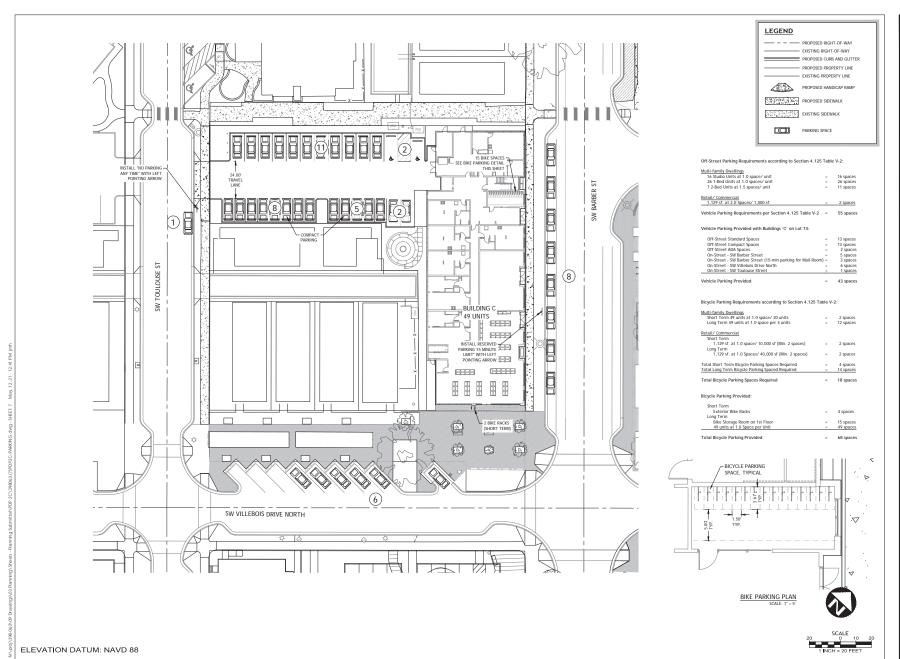
PDP 2C MOD VILLEBOIS VILLAGE MIXED-USE

> Preliminary Development Plan

PRELIMINARY CIRCULATION PLAN

2nd Submittal Date: 05/14/2021











97223 [T] 503-941-9484 GEODESIGN, INC

REVISIONS
DATE DESCRIPTION

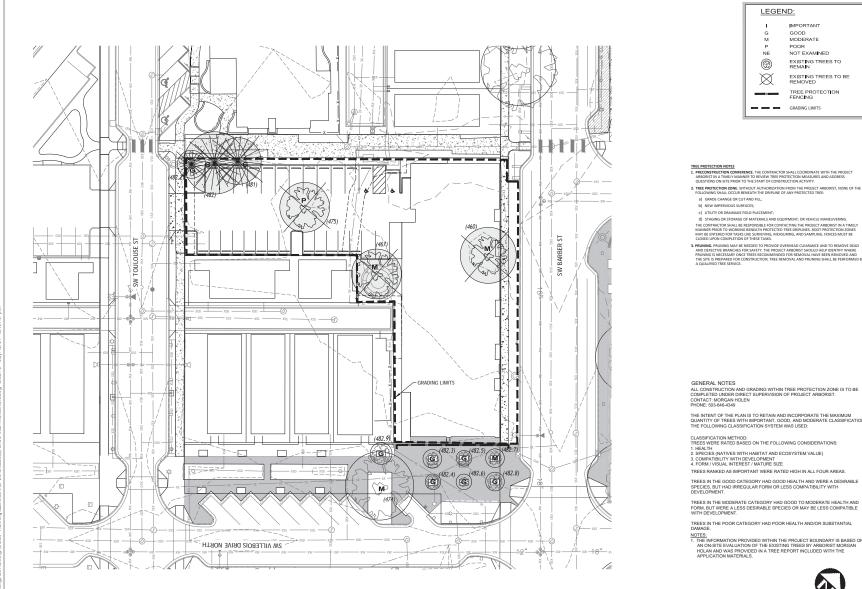
PDP 2C MOD VILLEBOIS VILLAGE MIXED-USE

> Preliminary Development Plan

PRELIMINARY PARKING PLAN

2nd Submittal Date: 05/14/2021

7



ELEVATION DATUM: NAVD 88



TREE PROTECTION FENCING GRADING LIMITS

12564 SW Main Street Tigard, OR 97223 [T] 503-941-9484

GEODESIGN, INC

REVISIONS DATE DESCRIPTION

PDP 2C MOD VILLEBOIS VILLAGE MIXED-USE

> Preliminary Development Plan

PRELIMINARY TREE PRESERVATION PLAN

2nd Submittal Date:

8

05/14/2021

ALL CONSTRUCTION AND GRADING WITHIN TREE PROTECTION ZONE IS TO BE COMPLETED UNDER DIRECT SUPERVISION OF PROJECT ARBORIST.

CONTACT: MORGAN HOLEN PHONE: 503-646-4349

THE INTENT OF THE PLAN IS TO RETAIN AND INCORPORATE THE MAXIMUM QUANTITY OF TREES WITH IMPORTANT, GOOD, AND MODERATE CLASSIFICATIONS. THE FOLLOWING CLASSIFICATION SYSTEM WAS USED:

CLASSIFICATION METHOD:
TREES WERE RATED BASED ON THE FOLLOWING CONSIDERATIONS:
1. HEALTH
2. SPECIES (NATIVES WITH HABITAT AND ECOSYSTEM VALUE)
3. COMPATBILITY WITH DEVELOPMENT
4. FORM / VISUAL INTEREST / MATURE SIZE

TREES RANKED AS IMPORTANT WERE RATED HIGH IN ALL FOUR AREAS.

TREES IN THE GOOD CATEGORY HAD GOOD HEALTH AND WERE A DESIRABLE SPECIES, BUT HAD IRREGULAR FORM OR LESS COMPATIBILITY WITH DEVELOPMENT.

TREES IN THE MODERATE CATEGORY HAD GOOD TO MODERATE HEALTH AND FORM, BUT WERE A LESS DESIRABLE SPECIES OR MAY BE LESS COMPATIBLE WITH DEVELOPMENT.

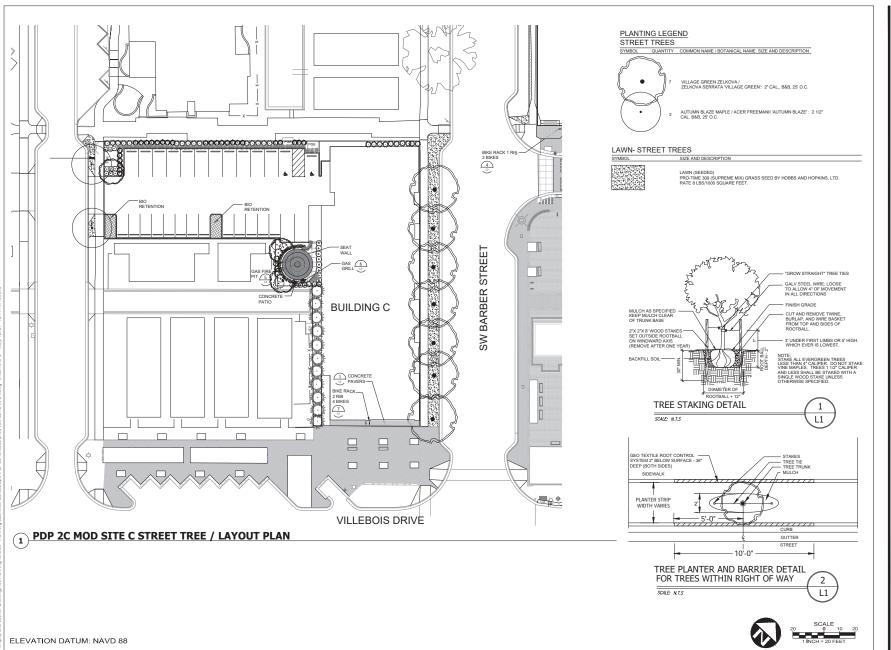
TREES IN THE POOR CATEGORY HAD POOR HEALTH AND/OR SUBSTANTIAL DAMAGE.

DAMAGE

NOTES:

1. THE INFORMATION PROVIDED WITHIN THE PROJECT BOUNDARY IS BASED ON AN ON-SITE EVALUATION OF THE EXISTING TREES BY ARBORIST MORGAN HOLAN AND WAS PROVIDED IN A TREE REPORT INCLUDED WITH THE APPLICATION MATERIALS.











12564 SW Main Street Tigard, OR 97223 [T] 503-941-9484

GEODESIGN, INC

DATE REVISIONS
DESCRIPTION

PDP 2C MOD VILLEBOIS VILLAGE MIXED-USE

> Final Development Plan

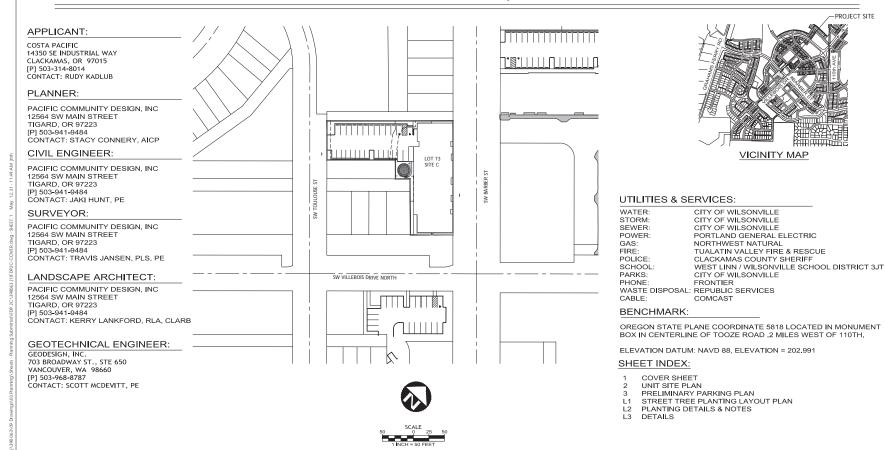
STREET TREE
PLANTING
LAYOUT
PLAN

2nd Submittal Date: 05/14/2021

L1

PHASE 2 CENTRAL MODIFICATION VILLEBOIS VILLAGE MIXED-USE FINAL DEVELOPMENT PLAN

TL 2100, TOWNSHIP 3 SOUTH, RANGE 1 WEST, SECTION 15 W.M. CITY OF WILSONVILLE. OREGON









-PROJECT SITE

REVISIONS DATE DESCRIPTION

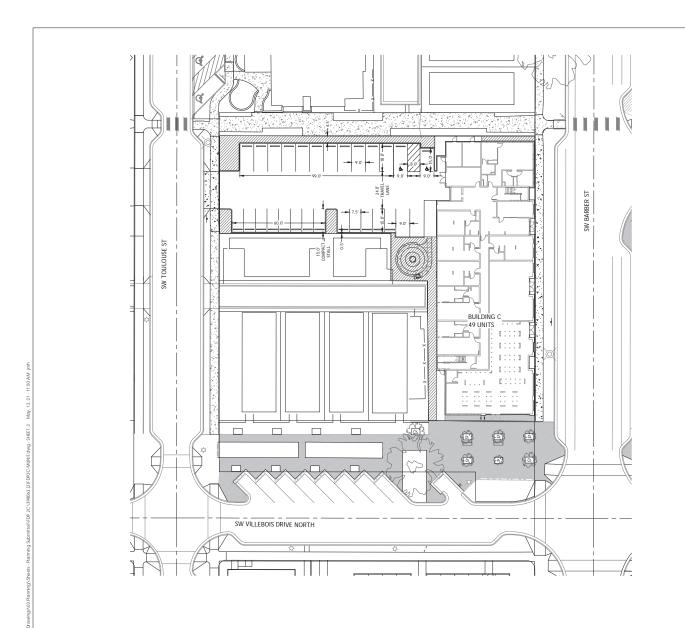
PDP 2C MOD VILLEBOIS VILLAGE MIXED-USE

> Final Development Plan

> > COVER SHEET

2nd Submittal Date: 05/14/2021

ELEVATION DATUM: NAVD 88



LAND COVERAGE TABLE:

TOTAL AREA: LOT COVERAGE: LANDSCAPING AREA: 0.50 AC 0.44 AC (88.2%) 0.06 AC (11.8%) C2K



12564 SW Main Street Tigard, OR 97223 [T] 503-941-9484 GEODESIGN, INC

REVISIONS DATE DESCRIPTION

PDP 2C MOD VILLEBOIS VILLAGE MIXED-USE

> Final Development Plan

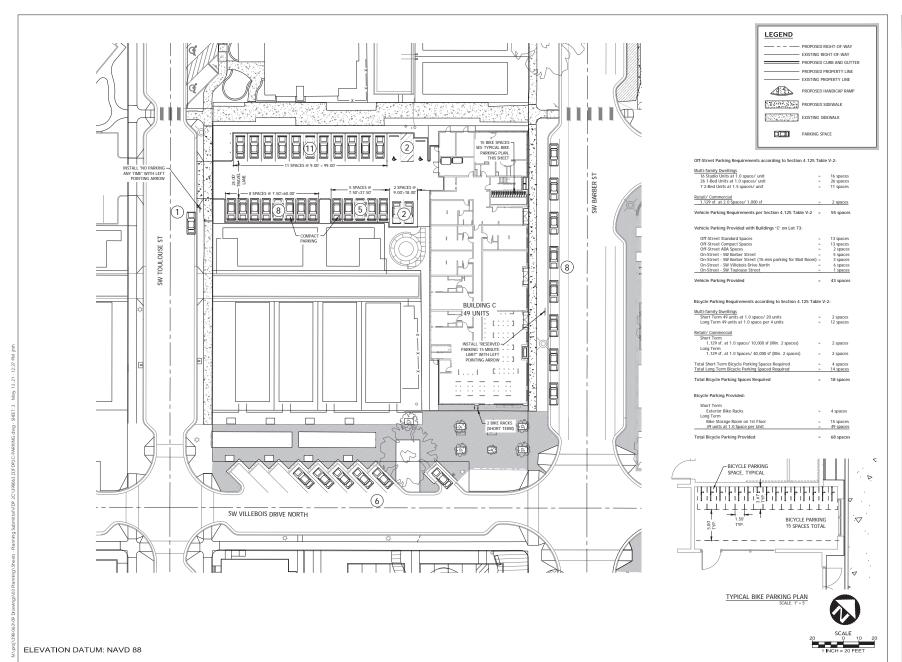
> UNIT SITE PLAN

2nd Submittal Date: 05/14/2021

2

1

ELEVATION DATUM: NAVD 88











CEUDESIGN INC

REVISIONS DATE DESCRIPTION


PDP 2C MOD VILLEBOIS VILLAGE MIXED-USE

> Final Development Plan

PRELIMINARY PARKING PLAN

2nd Submittal Date: 05/14/2021

3









12564 SW Main Street Tigard, OR 97223 [T] 503-941-9484

GEODESIGN, INC

DATE REVISIONS
DESCRIPTION


PDP 2C MOD VILLEBOIS VILLAGE MIXED-USE

> Final Development Plan

STREET TREE
PLANTING
LAYOUT
PLAN

2nd Submittal Date: 05/14/2021

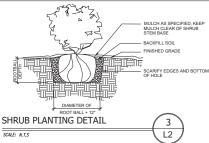
L1



- EXTRANEOUS MATERIAL OR DEBRIS EATRANEOUS MALERIAL OR DEBRIS.

 QUANTITIES SHOWN ARE INTENDED TO ASSIST CONTRACTOR IN EVALUATING THEIR OWN TAKE-OFFS AND ARE NOT GUARANTEED AS ACCURATE REPRESENTATIONS OF REQUIRED MATERIALS. THE
- CONTRACTOR SHALL BE RESPONSIBLE FOR HIS BID QUANTITIES AS REQUIRED BY THE PLANS AND SPECIFICATIONS. IF THERE IS A DISCREPANCY BETWEEN THE NUMBER LABELED ON THE PLANT

ELEVATION DATUM: NAVD 88



PLANTING LEGEND

TRFFS

. ŠHŘUBS

a

 $\langle \hat{} \rangle$

0

COMMON NAME / ROTANICAL NAME: SIZE AND DESCRIPTION CREENSPIRE LINDEN / TIL IA CORDATA "CREENSPIRE": 2" CAL. R&R. CHINESE KOUSA DOGWOOD / CORNUS KOUSA CHINESIS: 2" CAL INCENSE CEDAR / CALOCEDRUS DECURRENS: 8'-10' HT., B&B

> COMMON NAME / BOTANICAL NAME: SIZE AND DESCRIPTION EMERALD ARBORVITAE / THUJA OCCIDENTALIS 'EMERALD': 6' HT., B&B DOUBLFILE VIBURNUM / VIBURNUM P. TOMENTOSUM: 2 GAL. WICHITA BLUE JUNIPER / JUNIPERUS SCOPULORUM 'WICHITA': 6' HT., B&B DAVID VIBURNUM / VIBURNUM DAVIDII: 2 GAL. KELSEY REDOSIER DOGWOOD / CORNUS V. SERICEA 'KELSEYI': 2 GAL HYDRANGEA MACROPHYLLA 'RED SENSATION' P.P. #18 197: 2 GAL ANTHONY WATERER SPIREA / SPIREA BIJMAI DA 'ANTHONY WATERER': 2 GAI RHODODENDRON 'PJM': 2 GAL

ORNAMENTAL GRASS

ION NAME / BOTANICAL NAME: SIZE AND DESCRI DWARF FOUNTAIN GRASS PENNISETUM ALOPECUROIDES 'HAMELN': 2 GAL FOERSTER FEATHER REED GRASS / CALAMAGROSTIS X ACUTIFLORA 'KARL FOERSTER': 1 GAL

LANDSCAPE AREAS WILL BE PROVIDED WITH AN AUTOMATIC UNDERGROUND IRRIGATION SYSTEM DESIGNED BY CONTRACTOR, CONTRACTOR WILL PROVIDE MATERIALS AND INSTALL ALL IRRIGATION DOWNSTREAM OF THE WATER METER. 2.0 DNOT PROVIDE IRRIGATION WITHIN THE EXPINING TREES TO REMAIN DRIPLINE.

BIORETENTION CELL PLANTING LEGEND

QUANTITIES PER CITY OF WILSONVILLE STANDARDS CALCULATE PER 100 SF OF FACILITY AREA

MOISTURE ZONE (S): 115 HERBACEOUS PLANTS

MOISTURE ZONE (A): 3 LARGE SHRUBS/SMALL TREES.

4 SMALL SHRUBS, AND 115 GROUNDCOVER PLANTS

MOISTURE ZONE (B): 1 TREE, 3 LARGE SHRUBS, 4 SMALL SHRUBS, AND 115 GROUNDCOVER PLANTS

MOISTURE ZONE (C & D): 115 SEDUMS, AND HERBACEOUS PLANTS

ALL PLANTING PLANS MUST HAVE A NINIMUM OF 50% EVERGREEN PLANTS AND AT LEAST TWO SPECIES FROM THE HERBACEOUS AND SMALL SHRUBS/GROUNDCOVER PLANT COMMUNITIES.

MOISTURE ZONE (A)

SYMBOL COMMON NAME / Botanical name: Size and Description

WEEDING ALASKAN CEDAR / Champeoungrie nontkatengie 'Pendula' : 7-8' Ht R&R PACIFIC DOGWOOD / Cornus nuttallii: 2" Cal., B&B

NOOTKA ROSE / Rosa nutkana: #1 CONTAINER

RED TWIG DOGWOOD / Comus sericea: #1 CONTAINER

KELSEY DOGWOOD / Cornus sericea 'Kelsevi': #1 CONTAINER

MOISTURE ZONE (S): (4" PLUGS @ 12" O.C.)

SLOUGH SEDGE / Carex obnupta 34% SOFT RUSH / Juncus tenius SMALL FRUITED BULRUSH / Scirpus microcarpus

WATER USAGE

MODERATE WATER USAGE AREAS: LAWN 1,554 SF SHRUBS/TREES 1,766 SF

LOW WATER LISAGE AREAS: RIORETENTION CELLS 210 SE



12564 SW Main Street Tigard, OR 97223 [T] 503-941-9484 GEODESIGN, INC

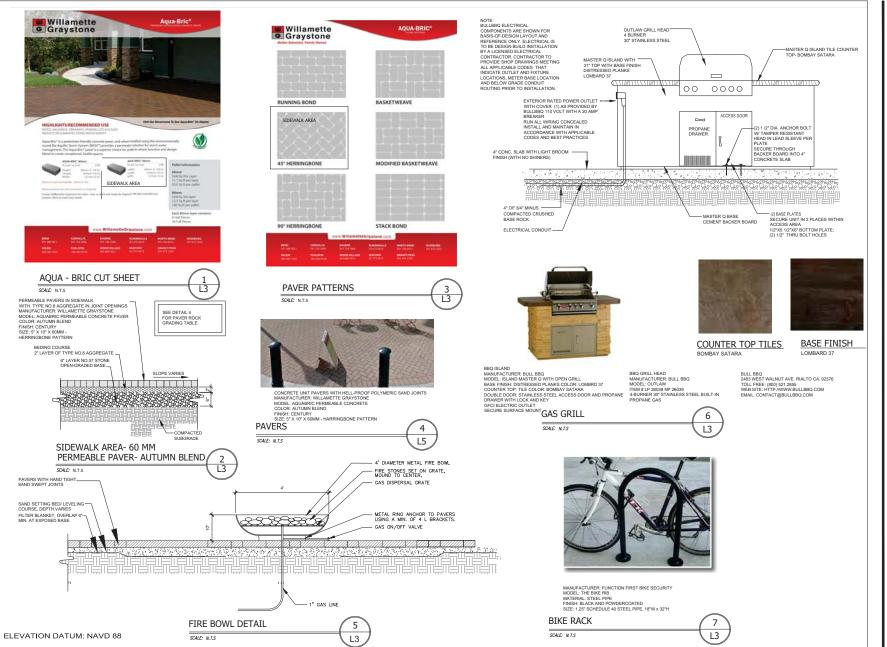
REVISIONS DATE DESCRIPTION

PDP 2C MOD VILLEBOIS VILLAGE MIXED-USE

> Final Development Plan

PLANTING **DETAILS & NOTES**

2nd Submittal Date: 05/14/2021



Villebois

C2K



97223 [T] 503-941-9484

GEODESIGN, INC

REVISIONS
DATE DESCRIPTION

PDP 2C MOD VILLEBOIS VILLAGE

MIXED-USE

Final Development Plan

DETAILS

2nd Submittal Date: 05/14/2021

_3

WILSONVILLE, OR RESIDENTIAL MIXED-USE DEVELOPMENT



BUILDING C

PROJECT DIRECTORY

ARCHITECT

C2K ARCHITECTURE INC. 1645 NW HOYT ST PORTLAND, OREGON 97209 P: 503.444.2200 CONTACT: JOHN WRIGHT


CIVIL/LANDSCAPE

PACIFIC COMMUNITY DESIGN 12564 SW MAIN STREET TIGARD, OR 97223 P: 503.828.5097 CONTACT: STACY CONNERY

BUILDING C OVERVIEW

SEE SEPARATE LUR APPLICATION PACKAGE FOR BLDGS A AND B, WHICH ARE INCLUDED WITHIN THIS PROPOSED PROJECT.

BUILDING C SUMMARY





DRAWING INDEX_BLDG C 2 BUILDING C ELEVATIONS SIGNAGE PLAN - BLDG C 2 SIGNAGE PLAN - BLDG C 3 SIGNAGE PLAN - BLDG C 4 SIGNAGE PLAN - BLDG C 2 SITE LIGHTING PLAN - BLC

VICINITY MAP

ARCHITECTURE

VILLEBOIS VILLAGE

COSTA PACIFIC COMMUNITIES

CENTER

SW BARBER ST WILSONVILLE, OR

REVIEW COVER SHEET - BLDG C

COVER SHEET - BLDG O

BUILDING C





FIBER CEMENT BOARD AND BATTEN PANEL: ALPACA (SW 7022)



FIBER CEMENT LAP SIDING: ROCK BOTTOM (SW 7062)

FIBER CEMENT REVEAL PANEL: MARIGOLD ORANGE (SW 6664)



FIBER CEMENT LAP SIDING: ALPACA (SW 7022)

ARCHITECTURE
1645 NW HOYT
PORTLAND OREGON 97209
503 444 2200

VILLEBOIS VILLAGE CENTER

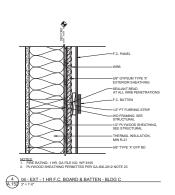
COSTA PACIFIC COMMUNITIES

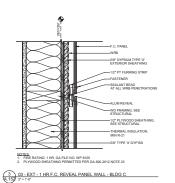
SW BARBER ST WILSONVILLE, OR

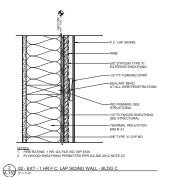
TAND USE REVIEW FOR CONSTRU

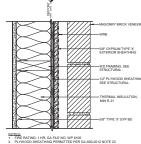
MATERIALS BOARD - BLDG C











1 01 - EXT - 1 HR BRICK VENEER WALL - BLDG C

ARCH SITE PLAN - GENERAL NOTES

PHASED DEVELOPMENT PLAN

- TOTAL CONSTRUCTION TIME FOR BULLDINGS A, B, AND C IS STRAINED TO LAST BETWEEN IS AND IS MONTHS

 CALL ROUNDLY 1 MONTH ARMY, FOLLOWED BY A THEN BY CALL ROUNDLY 1 MONTHS ARMY. FOLLOWED BY A THEN BY CALL ROUNDLY 1 MONTHS ARMY. THE WORK WILL BE COMPLETED DURING THE LAST 3 4 MONTHS OF CONSTRUCTION

 NOTE: SEE SEPARATE APPLICATION PACKAGE FOR BLOGS A & B, BLOG A AS I PECHANATION SHOWN HERE BY FOR REFERENCE ONLY.

ARCHITECTURE

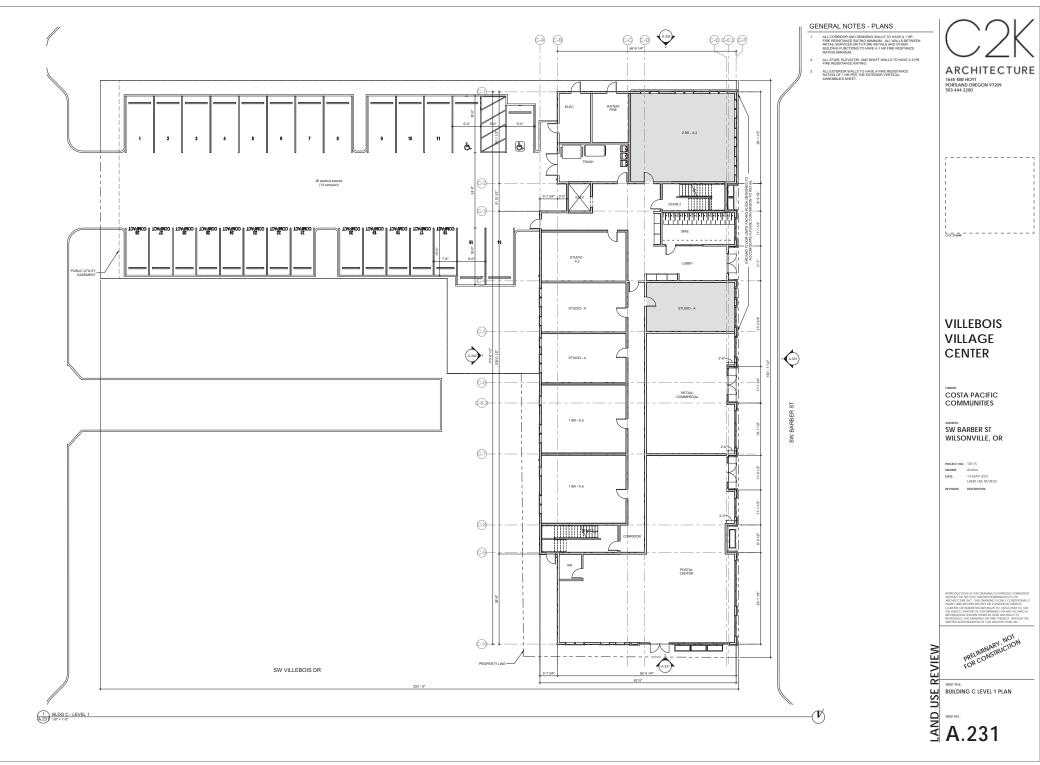
VILLEBOIS VILLAGE CENTER

COSTA PACIFIC COMMUNITIES

SW BARBER ST WILSONVILLE, OR

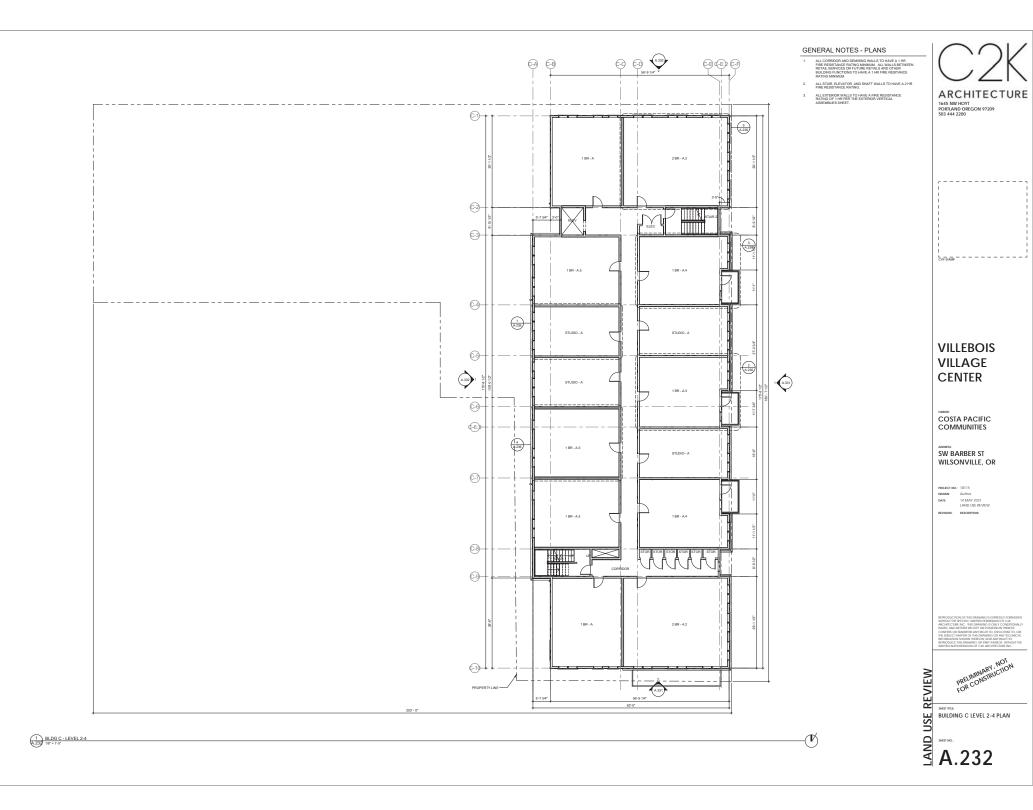
PRELIMINARY FOR CONSTRU

ARCHITECTURAL SITE PLAN -



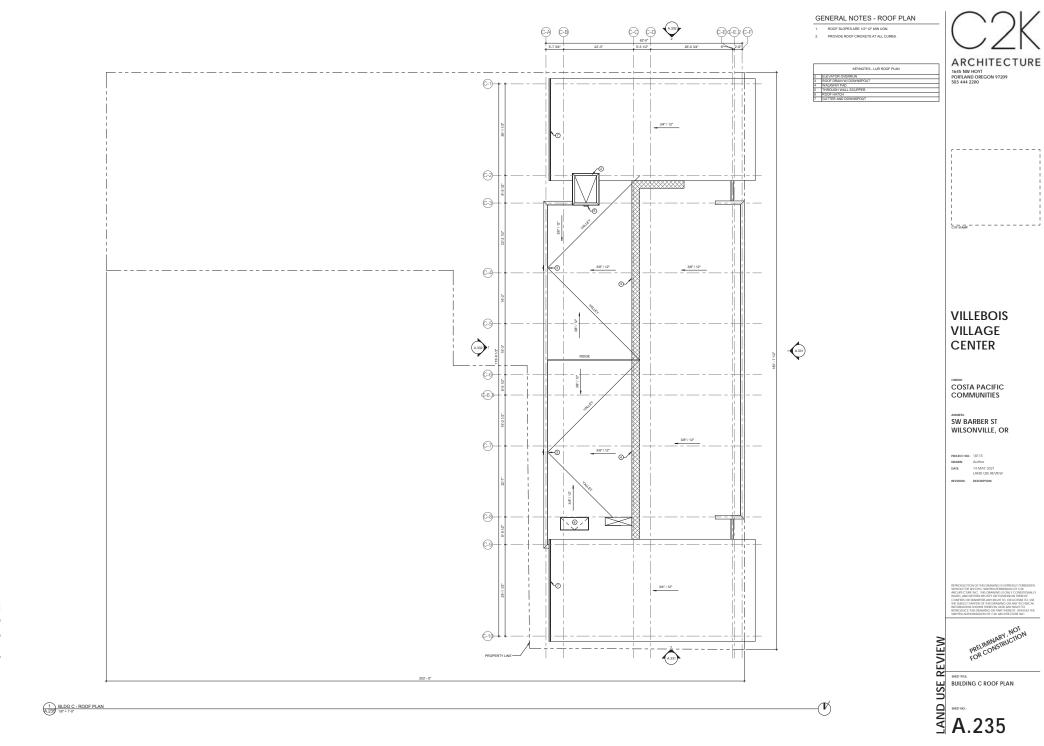
C:Revit_Local/18115_Vilebois_sahote

021112641AM



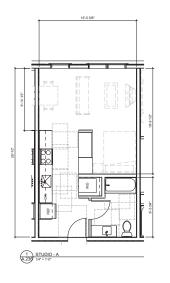
C:Revit_Local/18115_Vilebois_saholar.nrt

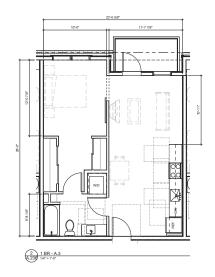
021 11:24:51 AM

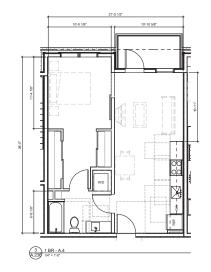


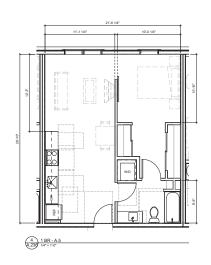
C:Revit_Local/18115_Villebois_seholar.

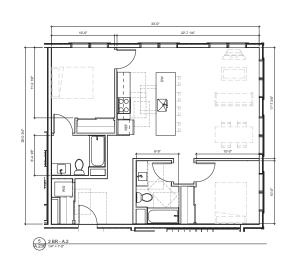
2021 11:24:52 AM











VILLEBOIS VILLAGE CENTER COSTA PACIFIC COMMUNITIES

SW BARBER ST WILSONVILLE, OR

TAND USE RELIGION PROPERTY INC. PROPERTY INC



1 BLDG C - ELEVATION - EAST 1/8" = 1'-0"



2 BLDG C - ELEVATION - SOUTH A.331 1/8" = 1'-0"

ARCHITECTURE

	KEYNOTES - LUR ELEVATIONS
1	FIBER CEMENT LAP SIDING - PEPPERCORN
2	FIBER CEMENT LAP SIDING - DRIFT OF MIST
3	FIBER CEMENT LAP SIDING - SUNFLOWER ORANGE
4	FIBER CEMENT LAP SIDING - ROCK BOTTOM
5	FIBER CEMENT LAP SIDING - ALPACA
6	FIBER CEMENT REVEAL PANEL - WHITE
7	FIBER CEMENT REVEAL PANEL - GAUNTLET GRAY
8	FIBER CEMENT REVEAL PANEL - MARIGOLD ORANGE
9	FIBER CEMENT REVEAL PANEL - SUNFLOWER ORANGE
10	BRICK VENEER - ASPEN
	BRICK VENEER - COAL CREEK
12	BRICK VENEER - MUANA LOA
13	FIBER CEMENT BOARD AND BATTEN PANEL - ALPACA
14	GUTTER AND DOWNSPOUT, PAINTED BLACK
15	FIBER CEMENT REVEAL PANEL - CAVIAR
16	CABLE RAILING BOLT-ON BALCONY (5'-6" x 8'-10" PLAN DIMS)
17	CABLE RAILING BOLT-ON BALCONY (5'-6" x 10'-6" PLAN DIMS)
18	PAINTED STEEL CHANNEL CANOPY
19	METAL COPING - BLACK
20	METAL COPING, 2-PIECE - BLACK
21	FIBER CEMENT - FASCIA BOARD - IRON ORE
22	PAINTED METAL ANGLE FLASHING BETWEEN LAP SIDING AND REVEAL PANEL, TYP
23	HARDIE REVEAL
24	METAL PRE-FORMED OUTSIDE CORNERS @ LAP SIDING
25	1x4 FIBER CEMENT EDGE TRIM
26	PAINTED PLATE STEEL CANOPY
27	VINYL WINDOW
28	STOREFRONT SYSTEM

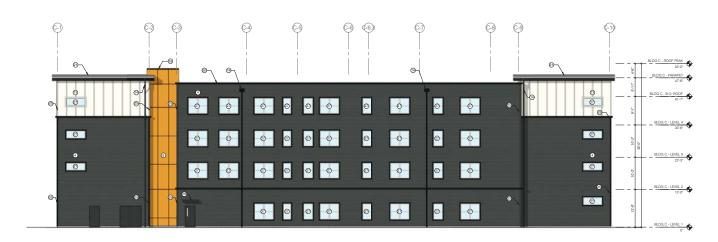
VILLEBOIS VILLAGE CENTER

COSTA PACIFIC COMMUNITIES

SW BARBER ST WILSONVILLE, OR

LOW DUST NO. 1981 NO.

BUILDING C ELEVATIONS



1 BLDG C - ELEVATION - WEST 18" = 1'-0"





ARCHITECTURE

KEYNOTES - LUR ELEVATIONS		
- 1	FIBER CEMENT LAP SIDING - PEPPERCORN	
2	FIBER CEMENT LAP SIDING - DRIFT OF MIST	
3	FIBER CEMENT LAP SIDING - SUNFLOWER ORANGE	
4	FIBER CEMENT LAP SIDING - ROCK BOTTOM	
5	FIBER CEMENT LAP SIDING - ALPACA	
6	FIBER CEMENT REVEAL PANEL - WHITE	
7	FIBER CEMENT REVEAL PANEL - GAUNTLET GRAY	
8	FIBER CEMENT REVEAL PANEL - MARIGOLD ORANGE	
9	FIBER CEMENT REVEAL PANEL - SUNFLOWER ORANGE	
10	BRICK VENEER - ASPEN	
11	BRICK VENEER - COAL CREEK	
12	BRICK VENEER - MUANA LOA	
13	FIBER CEMENT BOARD AND BATTEN PANEL - ALPACA	
14	GUTTER AND DOWNSPOUT, PAINTED BLACK	
15	FIBER CEMENT REVEAL PANEL - CAVIAR	
16	CABLE RAILING BOLT-ON BALCONY (5'-6" x 8'-10" PLAN DIMS)	
17	CABLE RAILING BOLT-ON BALCONY (5'-6" x 10'-6" PLAN DIMS)	
18	PAINTED STEEL CHANNEL CANOPY	
19	METAL COPING - BLACK	
20	METAL COPING, 2-PIECE - BLACK	
21	FIBER CEMENT - FASCIA BOARD - IRON ORE	
22	PAINTED METAL ANGLE FLASHING BETWEEN LAP SIDING AND REVEAL PANEL, TYP	
23	HARDIE REVEAL	
24	METAL PRE-FORMED OUTSIDE CORNERS @ LAP SIDING	
25	1x4 FIBER CEMENT EDGE TRIM	
26	PAINTED PLATE STEEL CANOPY	
27	VINYL WINDOW	

VILLEBOIS VILLAGE CENTER

COSTA PACIFIC COMMUNITIES

SW BARBER ST WILSONVILLE, OR

PART NO.

PART N

BUILDING C ELEVATIONS

SIGNAGE PLAN - GENERAL NOTES

S PLAN / Temporary Directores - Small

- SITE AND BUILDING SIGNAGE IS TO BE A DEFERRED SUBMITTAL AND WILL ADHERE BY THE SAP CENTRAL MASTER SIGNAGE AND WAYFINDING PLAN RELEVANT SHEETS FROM THE SAP CENTRAL MASTER SIGNAGE AND WAYFINDING PLAN HAVE BEEN PROVIDED FOR REFERENCE








EER ROLD COMERNSON A B C D E F G H I J K L M N O P Q R S T U V W X Y Z O 1 2 3 4 5 6 7 8 9 abcdefghijklmnopqrstuvwxyz., "!@#\$%^&*()

CARGAGNO ABCDEFGHIJKLMNOPQRSTUVWXYZ0123456789 a b c d e f g h i j k l m n o p q r s t u v w x y z . , " ! @ # \$ % ^ & " ()







3 PLAS / Semporary Directional - Large 3/8" = 1'-8"





1645 NW HOYT PORTLAND OREGON 97209 503 444 2200

VILLEBOIS VILLAGE

COSTA PACIFIC COMMUNITIES

CENTER

SW BARBER ST WILSONVILLE, OR

14 MAY 2021 LAND USE REVIEW

REVIEW

SIGNAGE PLAN - BLDG C

SIGNAGE PLAN - BLD

SIGNAGE PLAN - BLD

MELT NO.

A.411

- SITE AND BUILDING SIGNAGE IS TO BE A DEFERRED SUBMITTAL AND WILL ADHERE BY THE SAP CENTRAL MASTER SIGNAGE AND WAYFINDING PLAN RELEVANT SHEETS FROM THE SAP CENTRAL MASTER SIGNAGE AND WAYFINDING PLAN HAVE BEEN PROVIDED FOR REFERENCE



ARCHITECTURE

1645 NW HOYT PORTLAND OREGON 97209 503 444 2200

VILLEBOIS VILLAGE CENTER

COSTA PACIFIC COMMUNITIES

SW BARBER ST WILSONVILLE, OR

PROJECT NO.: 18115

DRAWN: Author

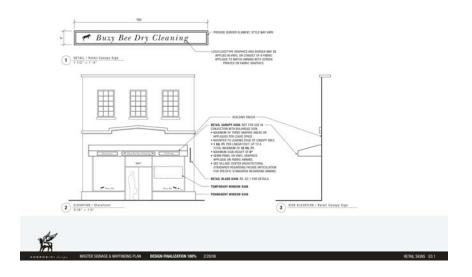
DATE: 14 MAY 2021


LAND USE REVIEW

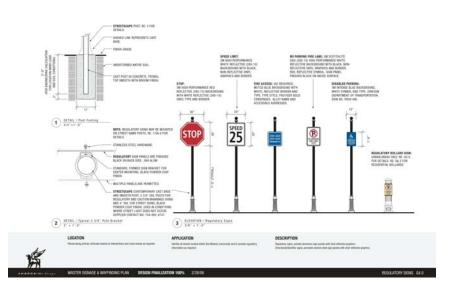
SIGNAGE PLAN - BLDG

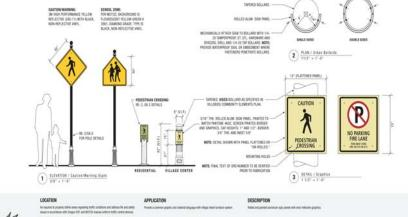
MEET NO.

A.412









CAUTION / WARNING SIGNS G5.0

REVIEW

SIGNAGE PLAN - BLDG C



- SITE AND BUILDING SKINAGE IS TO BE A DEFERRED SUBMITTAL AND WILL ADHERE BY THE SAP CENTRAL MASTER SIGNAGE AND MAYENDING PLAN RELEVANT SHEETS FROM THE SAP CENTRAL MASTER SKINAGE AND WAYENDING PLAN HAVE BEEN PROVIDED FOR REFERENCE



1645 NW HOYT PORTLAND OREGON 97209 503 444 2200

VILLEBOIS VILLAGE CENTER

COSTA PACIFIC COMMUNITIES

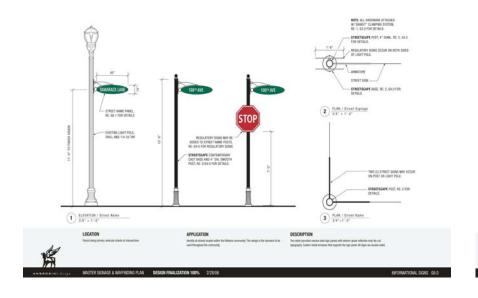
SW BARBER ST WILSONVILLE, OR

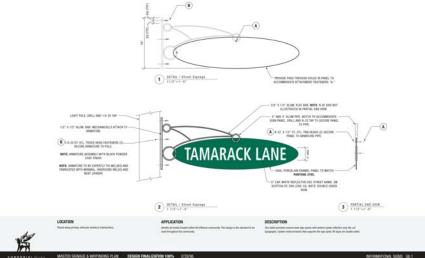
REVIEW SIGNAGE PLAN - BLDG C


SIGNAGE PLAN - BLDG


MEET NO.

A.413









SIGNAGE PLAN - GENERAL NOTES

- SITE AND BUILDING SKINAGE IS TO BE A DEFERRED SUBMITTAL AND WILL ADHERE BY THE SAP CENTRAL MASTER SIGNAGE AND MAYFINDING PLAN RELEVANT SHEETS FROM THE SAP CENTRAL MASTER SIGNAGE AND WAYFINDING PLAN HAVE BEEN PROVIDED FOR REFERENCE



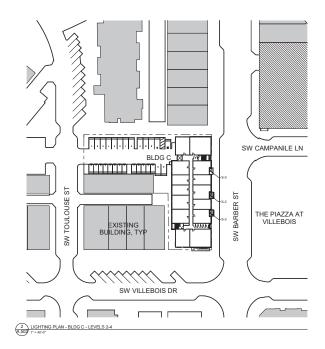


VILLEBOIS VILLAGE CENTER

COSTA PACIFIC COMMUNITIES

SW BARBER ST WILSONVILLE, OR

PRETINE FOR CONSTRUCTION PRETINE FOR CONSTRUCTION PRETINE FOR CONSTRUCTION PROPERTY. NO. 100 PROPERTY OF THE P





D-1

EXTERIOR RECESSED LED DOWNLIGHT

EATON RL6-DM OR SIMILAR



S-2

EXTERIOR RECESSED LED DOWNLIGHT

EATON ENV OR SIMILAR



EXTERIOR UP AND DOWNLIGHT SCONCE
 EATON LANTERRA 9004-W2-RW OR SIMILAR



S-3

EXTERIOR DOWNLIGHT SCONCE

EATON LANTERRA 9004-W1-RW OR SIMILAR

LIGHTING PLAN - GENERAL NOTES

- ALL OUTDOOR LIGHTING WILL BE DESIGNED TO MEET THE REQUIREMENTS OF LZ 2 OF THE LIGHT ZONE MAP.





COSTA PACIFIC COMMUNITIES

SW BARBER ST WILSONVILLE, OR

PRELIMINARY IN THE PROPERTY OF THE PROPERTY OF

SITE LIGHTING PLAN - BLDG C