

#### Exhibit A1 Staff Report Wilsonville Planning Division Precision Countertops

Development Review Board Panel 'A' Quasi-Judicial Public Hearing Amended and Adopted April 10, 2023 Added language <u>bold italics underline</u> Removed language struck through

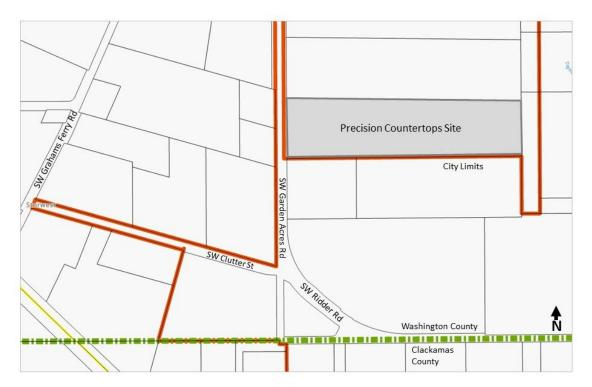
Hearing Date:	April 10, 2023				
Date of Report:	April 3, 2023				
Application No.:	DB22-0011 Precision Countertops				
Request/Summary:	The requests before the Development Review Board include a Stage 1 Preliminary Plan, Stage 2 Final Plan, Site Design Review, Waiver, Class 3 Sign Permit, and Type C Tree Removal Plan.				
Location:	25540 SW Garden Acres Road. The property is specifically known as Tax Lot 500, Section 2C, Township 3 South, Range 1 West, Willamette Meridian, Washington County, Oregon				
Owner/Applicant:	PCT NW Properties OR, LLC, dba Precision Countertops, Inc. (Contact: Robert Hausserman)				
Authorized Representative:	MDG Architecture/Interiors (Contact: Simone O'Halloran)				
Comprehensive Plan Designation:	Industrial				
Zone Map Classification (Current):	Future Development 20 Acre (FD-20; Washington County)				
Zone Map Classification (Proposed):	Planned Development Industrial-Regionally Significant Industrial Area (PDI-RSIA)				
Staff Reviewers:	Cindy Luxhoj AICP, Associate Planner Amy Pepper, Development Engineering Manager Kerry Rappold, Natural Resources Program Manager				

Staff Recommendation: <u>Approve with conditions</u> the requested Stage 1 Master Plan, Stage 2 Final Plan, Site Design Review, Waiver, Class 3 Sign Permit, and Type C Tree Removal Plan. Approval of these applications is contingent upon City Council approval of the Annexation and Zone Map Amendment requests currently under review.

# Applicable Review Criteria:

Development Code:			
Section 4.008	Application Procedures-In General		
Section 4.009	Who May Initiate Application		
Section 4.010	How to Apply		
Section 4.011	How Applications are Processed		
Section 4.014	Burden of Proof		
Section 4.031	Authority of the Development Review Board		
Subsection 4.035 (.04)	Site Development Permit Application		
Subsection 4.035 (.05)	Complete Submittal Requirement		
Section 4.110	Zones		
Section 4.118	Standards Applying to Planned Development Zones		
Section 4.117 and 4.135.5	Planned Development Industrial - RSIA Zone and		
	Industrial Standards		
Section 4.134	Coffee Creek Industrial Design Overlay District		
Section 4.140	Planned Development Regulations		
Section 4.154	On-site Pedestrian Access and Circulation		
Section 4.155	Parking, Loading, and Bicycle Parking		
Section 4.167	Access, Ingress, and Egress		
Section 4.171	Protection of Natural Features and Other Resources		
Section 4.175	Public Safety and Crime Prevention		
Section 4.176	Landscaping, Screening, and Buffering		
Sections 4.199.20 through 4.199.60	Outdoor Lighting		
Sections 4.300 through 4.320	Underground Utilities		
Sections 4.400 through 4.440 as	Site Design Review		
applicable			
Sections 4.600-4.640.20	Tree Preservation and Protection		
Other Planning Documents:			
Wilsonville Comprehensive Plan			
Coffee Creek Master Plan			
Coffee Creek Industrial Design			
Overlay District Pattern Book			

## Vicinity Map



## Background:

The subject area has long been rural/semi-rural adjacent to the growing City of Wilsonville. Metro added the +/-216 gross acre area now known as the Coffee Creek Industrial Area to the Urban Growth Boundary in 2002 to accommodate future industrial growth. To guide development of the area, the City of Wilsonville adopted the Coffee Creek Industrial Master Plan in 2007. In 2018, the City adopted the Coffee Creek Industrial Area Form-based Code and accompanying Pattern Book to establish clear and objective regulations and guidelines for the street design and connectivity, site design, circulation, building form and architecture, and landscaping for future development in Coffee Creek. As part of this adoption, the Development Code was amended to enable administrative review of applications meeting all of the Form-based Code standards. Projects requesting one or more waivers are reviewed by the Development Review Board. The City also modified procedures governing City Council review of annexations and Zone Map amendments in Coffee Creek, allowing for City Council review of these requests without prior review or recommendation by the Development Review Board. This modification allows for the concurrent processing of the annexation and Zone Map amendment requests with the other related development permit applications.

The applicant, PCT NW Properties OR, LLC, dba Precision Countertops, Inc., proposes to construct a 65,800 square foot headquarters and countertop fabrication facility with a showroom, office space, storage, and fabrication spaces. The proposed development will occupy approximately 4.73 acres of the overall 9.33-acre site (after 0.30 acre right-of-way dedication for

SW Garden Acres Road), leaving the eastern portion of the site undeveloped at this time with the possibility of future expansion. Operations will primarily include receiving, unloading, storing, cutting, and delivering kitchen countertops. The proposed development is the fourth to be reviewed under the Coffee Creek standards.

The Development Review Board will review these land use applications since the applicant is requesting a waiver to Form-based Code standards. City Council held public hearings for the annexation (ANNX22-0004) and Zone Map amendment (ZONE22-0005) requests on March 20, 2023, adopting ordinances approving these requests on first reading. Second reading of these ordinances will occur on April 3, 2023. The annexation and Zone Map amendment ordinances will expire 120 days from City Council adoption if the Stage 2 Final Plan application is not approved by the Development Review Board.

## Summary:

Stage 1 Preliminary Plan

The Stage 1 Preliminary Plan proposes a corporate headquarters/fabrication facility for Precision Countertops, Inc. The overall development and layout are consistent with the Coffee Creek Master Plan, Industrial Design Overlay District and Pattern Book.

Stage 2 Final Plan

The proposed Stage 2 Final Plan reviews the function and design of the Precision Countertops project, including assuring the proposal meets all the performance standards of the PDI-RSIA Zone and the Coffee Creek Industrial Design Overlay District.

## Site Design Review

The proposed building is consistent with the building design standards in the Coffee Creek Industrial Design Overlay District, with an exception as noted in the waiver request. The applicant proposes a corporate headquarters/fabrication facility that contains a showroom and office space on the front façade of the building facing SW Garden Acres Road. The project will provide landscape plantings to create a natural character along the SW Garden Acres Road, including an industrial wayside in the west central part of the site consistent with the Coffee Creek Industrial Design Overlay District requirements.

#### Waivers

As shown in the table below, the applicant requests a waiver from Section 4.134 (.11) Development Standards Table CC-3 Site Design.

Waiver Request					
Waiver 1: Table CC-3 1. Parcel Access/Parcel Driveway Width/Supporting Streets					
<b>Standard:</b> 24 feet maximum, or complies with Supporting Street Standards; allowed adjustment: 10%	<b>Request:</b> The applicant proposes to increase the width of the east driveway to 40 feet to accommodate truck turning movements into the site from the Supporting Street, exceeding the maximum allowed width.				

Class 3 Sign Permit

The subject property has frontage on SW Garden Acres Road (to west) and a public building entrance and parking area on the west side of the building. One (1) building sign is proposed on the west sign-eligible elevation of the building. No ground-mounted sign is proposed on the site.

Type C Tree Removal Plan

The subject property is generally flat, with trees located on the northwest part of the site where a house and outbuildings were located and in the north central and southeast, with numerous mature trees on the south property boundary both on and off site. A discussion of proposed tree removal is included in the Discussion Points – Verifying Compliance with the Standards section, below.

## Public Comments:

No public comments were received during the comment period for the project.

## Discussion Points – Verifying Compliance with Standards:

This section provides a discussion of key clear and objective development standards that apply to the proposed applications. The Development Review Board will verify compliance of the proposed applications with these standards. The ability of the proposed applications to meet these standards may be impacted by the Development Review Board's consideration of discretionary review items as noted in the next section of this report.

Coffee Creek Land Use Review Process

Development Code Section 4.134 (Coffee Creek Industrial Design Overlay District) was written to contain clear and objective standards intended to result in automatic project approval if all criteria are met. The standards were written to allow for limited adjustments to some of the building and site design standards. Projects meeting these standards, including any limited adjustments, are reviewed and approved by the Planning Director under the Class 2 Administrative Review Process (Clear and Objective Track). The Development Code acknowledges there may be instances were proposed development is generally consistent with the goals of the Coffee Creek Industrial Design Overlay District, but flexibility may be desired by the applicant for one or more of the clear and objective standards. In this instance, applicants may elect to request waivers to these standards, which are then reviewed by the Development Review Board (Waiver Track). When choosing the Waiver Track the applicant must demonstrate that the waiver request is consistent with the intent of the Coffee Creek Industrial Design Pattern Book and the guidelines contained therein. As this project meets all other standards intended to be clear and objective, the primary focus of the Development Review Board's review should be the waiver requested by the applicant.

#### Traffic

The Traffic Impact Analysis (see Exhibit B1) performed by the City's consultant, DKS Associates, identifies the most probable used intersections for evaluation as:

- SW Garden Acres Road/SW Ridder Road/SW Clutter Street
- SW Ridder Road/SW 95<sup>th</sup> Avenue

The Level of Service (LOS) D standard will continue to be met by existing street improvements at the studied intersections with existing, planned, and this proposed development as follows:

#### TABLE 3: EXISTING 2021 STUDY INTERSECTION OPERATIONS

	OPERATING	PM PEAK HOUR			
INTERSECTION	STANDARD	V/C	DELAY	LOS	
UNSIGNALIZED					
SW GARDEN ACRES ROAD/SW RIDDER ROAD/SW CLUTTER STREET*	LOS D	0.29	9.8	A/A	
SIGNALIZED					
SW RIDDER ROAD/SW 95TH AVENUE	LOS D	0.69	21.0	С	
*TWO-WAY STOP INTERSECTIONS: Delay = Average Stopped Delay per Vehicle (sec) at Worst Movement LOS = Level of Service of Major Street/Minor Street v/c = Volume-to-Capacity Ratio of Worst Movement	<b>SIGNALIZED INTER</b> Delay = Average Inte v/c = Total Volume-tc LOS = Total Level of S	rsection Delay o-Capacity Ratio			

#### **TABLE 5: FUTURE INTERSECTION OPERATIONS**

INTERSECTION	OPERATING	OPERATING PROJECT P			EXISTING + STAGE II PM			EXISTING + STAGE II + PROJECT PM		
	STANDARD	V/C	DELAY	LOS	V/C	DELAY	LOS	V/C	DELAY	LOS
UNSIGNALIZED										
SW GARDEN ACRES RD/SW RIDDER RD/SW CLUTTER ST*	LOS D	0.31	10.3	A/B	0.29	9.8	A/A	0.31	10.3	A/B
SIGNALIZED										
SW RIDDER ROAD/SW 95TH AVENUE	LOS D	0.72	21.2	С	0.72	22.0	С	0.74	22.2	С
*TWO-WAY STOP INTERSECTIONS	TOP INTERSECTIONS: SIGNALIZED INTERSECTION:									

v/c = Volume-to-Capacity Ratio of Worst Movement

The project will add an additional 43 PM peak hour trips (13 in, 30 out) with a total of 294 daily trips. Of the additional trips, 19 new PM peak hour trips are estimated to pass through the I-5/ Elligsen Road interchange area and 2 PM peak hour trips through the I-5/Wilsonville Road interchange area.

#### **TABLE 4: VEHICLE TRIP GENERATION**

	LAND USE		PI	DAILY		
LAND USE	CODE	SIZE (KSF <sup>A</sup> )	ENTER TRIPS	EXIT TRIPS	TOTAL TRIPS	TRIPS
MANUFACTURING <sup>B</sup>	140	18.0	5	9	14	86
OFFICE	710	7.8	4	16	20	126
FURNITURE STORE <sup>B</sup>	890	3.0	1	1	2	19
WAREHOUSE/STORAGE B	150	37.0	3	4	7	63
	TOTAL	65.8	13	30	43	294

 $^{A}$  KSF = 1,000 square feet

<sup>B</sup> Number of trips is based on the average rate.

#### Industrial Performance Standards

The PDI-RSIA zone prohibits development not meeting an extensive list of performance standards including wholly enclosed operations, no off-site vibrations, no off-site odors, screened outdoor storage, no heat or glare, no dangerous substances, no waste storage attracting pests, sewer conveyance meeting City standards, no noise violating the City's noise ordinance, no electrical disturbances, limits on air pollution, and no open burning. The proposed development can meet all the performance standards.

#### Vehicular and Bicycle Parking

The Precision Countertops project requires a minimum of 62 vehicle parking spaces and, as it contains a planned manufacturing component, no maximum limit exists for the number of spaces. The applicant proposes 71 stalls, 15 in the west parking area at the front of the building and 56 in the east parking area for employees, the exceeding the minimum amount required.

Delay = Average Stopped Delay per Vehicle (sec) at Worst Movement LOS = Level of Service of Major Street/Minor Street

Delay = Average Intersection Delay (secs) v/c = Total Volume-to-Capacity Ratio LOS = Total Level of Service

Required bicycle parking is calculated as the sum of the requirements for the individual primary uses. The applicant proposes 13 bicycle parking spaces, six (6) at the front of the building and seven (7) long-term spaces inside the warehouse portion of the building, which is three (3) fewer than the minimum required for the project. A condition of approval has been included to ensure 16 spaces are provided consistent with the standard.

## Tree Removal and Replacement

Of 22 inventoried on-site trees, four (4) are stumps, two (2) are dead, nine (9) in the west part of the site are proposed for removal, and seven (7) will be retained on the east side of the site where development is expected to occur in the future. Of an additional 57 inventoried trees along the south property boundary, most are off-site, but some have not been determined to be on-site or off-site. All 57 trees are proposed to be retained and protected during construction (see Exhibit B6). The Tree Removal Plan in the applicant's plan set (Sheet L1.1 in Exhibit B2 and Exhibit B6) includes tree protection fencing around the root protection zone of the retained trees in the development area (west half of the site) for the current application to protect them during construction.

## **Discussion Points – Discretionary Review:**

This section provides a discussion of discretionary review requests that are included as part of the proposed applications. The Development Review Board may approve or deny items in this section based upon a review of evidence submitted by the applicant.

Waiver to Coffee Creek Industrial Design Overlay District Standards

The applicant requests to waive the driveway width standards from the Coffee Creek Design Overlay District for the east site access from the Supporting Street. This driveway is proposed to be 40 feet wide to accommodate truck turning movements into the site from the Supporting Street. This requires a waiver from Subsection 4.134 (.11) Table CC-3 1. Parcel Access/Parcel Driveway Width/Supporting Streets, which allows a driveway width of 24 feet maximum or compliance with the Supporting Street standards. This is the only waiver requested by the applicant to the Coffee Creek Design Overlay District standards. The waiver request is outlined in the Summary section, above, and discussed in detail under Request D, later in this staff report.

# Conclusion and Conditions of Approval:

Staff has reviewed the applicant's analysis of compliance with the applicable criteria. The Staff Report adopts the applicant's responses as Findings of Fact except as noted in the Findings. Based on the Findings of Fact and information included in this Staff Report, and information received from a duly advertised public hearing, staff recommends that the Development Review Board approve, with the conditions below, the proposed Stage 1 Preliminary Plan, Stage 2 Final Plan, Site Design Review, Waiver, Class 3 Sign Permit, and Type C Tree Plan (DB22-0011).

## Planning Division Conditions:

#### Request A: Stage 1 Preliminary Plan (STG122-0006)

PDA 1.General: Minor changes in an approved preliminary development plan may be<br/>approved by the Planning Director through the Class 1 Administrative Review<br/>Process if such changes are consistent with the purposes and general character of<br/>the development plan and other changes as authorized by the Development Code<br/>to be reviewed through a Class 2 Administrative Review Process. All other<br/>modifications, including extension or revision of the staged development<br/>schedule, shall be processed in the same manner as the original application and<br/>shall be subject to the same procedural requirements.

## Request B: Stage 2 Final Plan (STG222-0007)

PDB 1.	General: The approved final plan and staged development schedule shall control		
	the issuance of all building permits and shall restrict the nature, location and design		
	of all uses. Minor changes in an approved final development plan may be approved		
	by the Planning Director through the Class 1 Administrative Review Process if such		
	changes are consistent with the purposes and general character of the development		
	plan and other changes as authorized by the Development Code to be reviewed		
	through a Class 2 Administrative Review Process. All other modifications,		
	including extension or revision of the staged development schedule, shall be		
	processed in the same manner as the original application and shall be subject to the		
	same procedural requirements.		
PDR 2	Prior to Final Occupancy All exterior read and ground mounted machanical and		

- **PDB 2.** <u>**Prior to Final Occupancy:**</u> All exterior, roof and ground mounted, mechanical and utility equipment shall be screened from ground level off-site view from adjacent streets or properties. See Finding B40.
- **PDB 3.** Prior to Non-Grading Building Permit Issuance: The applicant shall provide an additional three (3) bicycle parking spaces, one (1) of which shall be long-term, in addition to the 13 spaces shown on the site plans, to comply with the required 16 spaces based on proposed mix of uses within the building. The applicant shall provide details of the long-term (interior) bicycle racks and demonstrate how the racks will meet dimensional, spacing, and anchoring standards. See Findings B81 through B90.

**PDB 4.** <u>**Prior to Final Occupancy:**</u> All travel lanes shall be constructed to be capable of carrying a twenty-three (23) ton load. See Finding B113.

## Request C: Site Design Review (SDR22-0007)

- **PDC 1.** <u>**Ongoing:**</u> Construction, site development, and landscaping shall be carried out in substantial accord with the DRB-approved plans, drawings, sketches, and other documents. Minor revisions may be approved by the Planning Director through administrative review pursuant to Section 4.030.
- **PDC 2. Prior to Temporary Occupancy:** All landscaping required and approved by the DRB shall be installed prior to occupancy of the proposed development unless security equal to one hundred and ten percent (110%) of the cost of the landscaping as determined by the Planning Director is filed with the City assuring such installation within six (6) months of occupancy. "Security" is cash, certified check, time certificates of deposit, assignment of a savings account or such other assurance of completion as shall meet with the approval of the City Attorney. In such cases the developer shall also provide written authorization, to the satisfaction of the City Attorney, for the City or its designees to enter the property and complete the landscaping as approved. If the installation of the landscaping is not completed within the six-month period, or within an extension of time authorized by the DRB, the security may be used by the City to complete the installation. Upon completion of the installation, any portion of the remaining security deposited with the City will be returned to the applicant. See Finding C27.
- **PDC 3.** <u>**Ongoing:**</u> The approved landscape plan is binding upon the applicant/owner. Substitution of plant materials, irrigation systems, or other aspects of an approved landscape plan shall not be made without official action of the Planning Director or DRB, pursuant to the applicable sections of Wilsonville's Development Code. See Findings C28 and C30.
- **PDC 4.** <u>**Ongoing:**</u> All landscaping shall be continually maintained, including necessary watering, weeding, pruning, and replacing, in a substantially similar manner as originally approved by the DRB, unless altered as allowed by Wilsonville's Development Code. See Finding C29.
- **PDC 5.** <u>**Prior to Temporary Occupancy:**</u> The following requirements for planting of shrubs and ground cover shall be met:
  - Non-horticultural plastic sheeting or other impermeable surface shall not be placed under landscaping mulch.
  - Native topsoil shall be preserved and reused to the extent feasible.
  - Surface mulch or bark dust shall be fully raked into soil of appropriate depth, sufficient to control erosion, and shall be confined to areas around plantings.
  - All shrubs shall be well branched and typical of their type as described in current AAN Standards and shall be equal to or better than 2-gallon containers and 10- to 12-inch spread.
  - Shrubs shall reach their designed size for screening within 3 years of planting.

	• Ground cover shall be equal to or better than the following depending on the
	type of plant materials used: gallon containers spaced at 4 feet on center
	minimum, 4-inch pot spaced 2 feet on center minimum, 2-1/4-inch pots spaced
	at 18 inches on center minimum.
	No bare root planting shall be permitted.
	• Ground cover shall be sufficient to cover at least 80% of the bare soil in required
	landscape areas within 3 years of planting.
	• Appropriate plant materials shall be installed beneath the canopies of trees and
	large shrubs to avoid the appearance of bare ground in those locations.
	• Compost-amended topsoil shall be integrated in all areas to be landscaped,
	including lawns. See Finding C36.
PDC 6.	Prior to Temporary Occupancy: All trees shall be balled and burlapped, and
	conform in grade to "American Standards for Nursery Stock" current edition. Tree
	size shall be a minimum of two (2)-inch caliper. See Finding C37.
PDC 7.	Prior to Temporary Occupancy: Plant materials shall be installed and irrigated to
	current industry standards and be properly staked to ensure survival. Plants that
	die shall be replaced in kind, within one growing season, unless appropriate
	substitute species are approved by the City. See Finding C42.
PDC 8.	Prior to Non-Grading Building Permit Issuance: Final review of the proposed
	building lighting's conformance with the Outdoor Lighting Ordinance will be
	determined at the time of Building Permit issuance. See Findings C45 through C53.

## Request D: Waiver (WAIV22-0003)

No conditions for this request

## Request E: Class 3 Sign Review (SIGN22-0011)

Ittequest E				
PDE 1.	<b><u>Ongoing</u></b> : The approved sign shall be installed in a manner substantially similar to			
	the plans approved by the DRB and stamped approved by the Planning Division.			
PDE 2.	Prior to Sign Installation/Ongoing: The applicant/owner of the property shall			
	obtain all necessary building and electrical permits for the approved sign, prior to			
	installation, and shall ensure that the sign is maintained in a commonly-accepted,			
	professional manner.			
PDE 3.	Prior to Sign Installation/Ongoing: The applicant/owner of the property shall			
	apply for a Class 1 Sign Permit to determine compliance of the proposed wall sign			
	with the standard for placement within a definable sign band, fascia, or architectural			
	feature that allows a definable space between the sign and the top and bottom of the			
	sign band, fascia, or architectural feature; and with the standard for allowed area,			
	based on length of the west building façade, use of the individual elements			
	measurement method, and Site Design Review standards. See Findings E8, E9 and			
	E12.			

Request F: Type C Tree Removal Plan (TPLN22-0006)

Request i				
PDF 1.	General: This approval for removal applies only to the nine (9) on-site trees			
	identified in the applicant's submitted materials. All other trees on the property and			
	off-site along the south property boundary shall be maintained unless removal is			
	approved through separate application.			
PDF 2.	Prior to Grading Permit Issuance: The applicant shall submit an application for a			
	Type 'C' Tree Removal Permit, together with the applicable fee. In addition to the			
	application form and fee, the applicant shall provide the City's Planning Division			
	an accounting of trees to be removed within the project site, corresponding to the			
	approval of the DRB. The applicant shall not remove any trees from the project site			
	until the tree removal permit, including the final tree removal plan, have been			
	approved by Planning Division staff.			
PDF 3.	Prior to Temporary Occupancy/Ongoing: The permit grantee or the grantee's			
	successors-in-interest shall cause the replacement trees to be staked, fertilized and			
	mulched, and shall guarantee the trees for two (2) years after the planting date. A			
	"guaranteed" tree that dies or becomes diseased during the two (2) years after			
	planting shall be replaced. See Findings F10 through F12.			
PDF 4.	Prior to Commencing Site Grading: Prior to site grading or other site work that			
	could damage trees, the applicant/owner shall install 6-foot-tall chain-link fencing			
	around the drip line of preserved trees. Removal of the fencing around the			
	identified trees shall only occur if it is determined the trees are not feasible to retain.			
	The fencing shall comply with Wilsonville Public Works Standards Detail Drawing			
	RD-1230. Fencing shall remain until authorized in writing to be removed by			
	Planning Division. See Finding F13.			

The following Conditions of Approval are provided by the Engineering, Natural Resources, or Building Divisions of the City's Community Development Department or Tualatin Valley Fire and Rescue, all of which have authority over development approval. A number of these Conditions of Approval are not related to land use regulations under the authority of the Development Review Board or Planning Director. Only those Conditions of Approval related to criteria in Chapter 4 of Wilsonville Code and the Comprehensive Plan, including but not limited to those related to traffic level of service, site vision clearance, recording of plats, performance standards, and concurrency, are subject to the Land Use review and appeal process defined in Wilsonville Code and Oregon Revised Statutes and Administrative Rules. Other Conditions of Approval are based on City Code chapters other than Chapter 4, state law, federal law, or other agency rules and regulations. Questions of Approval should be directed to the City Department, Division, or non-City agency with authority over the relevant portion of the development approval.

# Engineering Division Conditions:

PFA 1.	Prior to Issuance of Public Works Permit: Public Works Plans and Public
	Improvements shall conform to the "Public Works Plan Submittal Requirements and
	Other Engineering Requirements" in Exhibit C1.
<b>PFA 2.</b>	<b>Prior to Issuance of Public Works Permit</b> : Submit site plans to Engineering showing
	street improvements including the driveway approach along SW Garden Acres Road,
	public water main and hydrants, and stormwater facilities. Improvements shall be
	constructed in accordance with the Public Works Standards.
PFA 3.	With the Public Works Permit: The construction drawings shall show all necessary
	temporary water line looping to avoid long dead-end water lines.
PFA 4.	Prior to the Issuance of Public Works Permit: A final stormwater report shall be
	submitted for review and approval. The stormwater report shall include information
	and calculations to demonstrate how the proposed development meets the treatment
	and flow control requirements.
PFA 5.	Prior to Issuance of any City Permits: Applicant shall obtain an NPDES 1200C permit
	from the Oregon Department of Environmental Quality and a Local Erosion Control
	Permit from the City of Wilsonville. All erosion control measures shall be in place
	prior to starting any construction work, including any demolition work. Permits shall
	remain active until all construction work is complete and the site has been stabilized.
<b>PFA 6.</b>	With the Building Permit: The construction drawings shall show the location of any
	existing septic system(s). Prior to Final Building Certificate of Occupancy: Submit
	documentation that any existing on-site septic system(s) were properly
	decommissioned per the requirements of OAR 340-071-0185.
PFA 7.	With the Building Permit: The construction drawings shall show the location of the
	existing well(s). Prior to Final Building Certificate of Occupancy: Submit
	documentation that the existing well serving this property was properly abandoned
	in accordance with OAR 690-240 and the Water Resources Department requirements.
<b>PFA 8.</b>	Prior to Final Building Certificate of Occupancy: The applicant shall record a public
	access and utility easement agreement over the Supporting Street.
<b>PFA 9.</b>	Prior to Final Building Certificate of Occupancy: The applicant shall dedicate all
	necessary 15-foot water line easements. All fire hydrants and water lines serving those
	fire hydrants shall be publicly owned. Any portion of that system that is located
	outside of the right-of-way shall be located in a 15-foot easement.
PFA 10.	Prior to Issuance of Any Occupancy Permits: All public infrastructure improvements
	including but not limited to street, stormwater drainage, water quality and flow
	control, sanitary sewer, and water facilities shall be substantially complete with
	approval from the Community Development Director pursuant to Section 4.220 of the
	Development Code.
PFA 11.	Prior to Issuance of Final Building Certificate of Occupancy: The applicant shall
	provide a site distance certification by an Oregon Registered Professional Engineer for
	all driveway access per the Traffic Impact Study.

- PFA 12. Prior to Issuance of Final Building Certificate of Occupancy: A 12-inch public water main extension along the Supporting Street shall be constructed and completed. Oversized water mains larger than 8 inches are eligible for System Development Charge (SDC) Credits. When eligible, SDC credits will be issued in accordance with City Code Section 11.110.
- **PFA 13.** <u>**Prior to Any Paving:**</u> Onsite stormwater facilities must be constructed and vegetated facilities planted. <u>**Prior Issuance of Final Building Certificate of Occupancy:**</u> The applicant must execute and record with the County a Stormwater Maintenance and Access Easement Agreement with the City.

## Master Exhibit List:

Entry of the following exhibits into the public record by the DRB confirms its consideration of the application as submitted. The exhibit list below includes exhibits for Planning Case File DB22-0011 and reflects the electronic record posted on the City's website and retained as part of the City's permanent electronic record. Any inconsistencies between printed or other electronic versions of the same Exhibits are inadvertent and the version on the City's website and retained as part of the City's permanent electronic record shall be controlling for all purposes.

Planning Staff Materials

- A1. Staff report and findings (this document)
- A2. Staff's Presentation Slides for Public Hearing (to be presented at Public Hearing)
- A3. Staff Memorandum to Development Review Board Dated March 27, 2023

#### Materials from Applicant

#### **B1**. **Applicant's Narrative and Materials** – Available Under Separate Cover Land Use Application Form Land Use Narrative **Development Schedule** Stage 1 Site Plan Materials Board Drainage Analysis and Geotechnical Report Letter Regarding Maintenance of Stormwater Facility Memorandum Regarding Gravel Access Road **Transportation Impact Study Republic Services Provider Letter TVF&R** Permit Inventory of South Boundary Trees **B2**. Applicant's Drawings and Plans – Available Under Separate Cover **B3**. Incompleteness Response Dated November 9, 2022

- B4. Compliance Response Dated January 6, 2023
- B5. 120-day Waiver Request Dated 02.09.2023
- **B6.** Memorandum with Supplemental Information Dated April 3, 2023
- **B7.** Revised Arborist Report Dated April 4, 2023

Development Review Team Correspondence

C1. Public Works Plan Submittal and Other Engineering Requirements

Other Correspondence

None Received

# Procedural Statements and Background Information:

1. The statutory 120-day time limit applies to this application. The application was received on July 8, 2022. Staff conducted a completeness review within the statutorily allowed 30-day review period and found the application to be incomplete on August 5, 2022. The applicant submitted additional materials on November 14, 2022. Staff conducted a second completeness review within the statutorily allowed 30-day review period and deemed the application complete on December 14, 2022. Based on this completeness date, the 120-day period within which the City must render a final decision for the request, including any appeals, was April 13, 2023. However, on February 9, 2023, the applicant requested a waiver of the 120-day rule to allow additional time for the City to process their land use application, extending the review period to and through May 3, 2023.

<b>Compass Direction</b>	Zone:	Existing Use:
North:	FD-20 (Washington County)	Rural Residential
East:	FD-20	Rural Residential
South:	PDI	Rural Residential
West:	FD-20	Rural Residential and Contractors' Establishment

**2.** Surrounding land uses are as follows:

- **3.** Previous Planning Approvals:
  - ANNX22-0004 Annexation (under concurrent review by City Council; Ordinance No. 875)
  - ZONE22-0005 Zone Map Amendment (under concurrent review by City Council; Ordinance No. 876)
- **4.** The applicant has complied with Sections 4.008 through 4.011, 4.013-4.031, 4.034 and 4.035 of the Wilsonville Code, said sections pertaining to review procedures and submittal requirements. The required public notices have been sent and all proper notification procedures have been satisfied.

## Findings of Fact:

NOTE: Pursuant to Section 4.014 the burden of proving that the necessary findings of fact can be made for approval of any land use or development application rests with the applicant in the case.

#### **General Information**

Application Procedures-In General Section 4.008

The application is being processed in accordance with the applicable general procedures of this Section.

Initiating Application Section 4.009

The application has been submitted on behalf of the property owner, PCT NW Properties OR, LLC, dba Precision Countertops, Inc., and is signed by an authorized representative.

Pre-Application Conference Subsection 4.010 (.02)

A pre-application conference was held on July 22, 2021 (PA21-0019) in accordance with this subsection.

Lien Payment before Approval Subsection 4.011 (.02) B.

No applicable liens exist for the subject property. The application can thus move forward.

General Submission Requirements Subsection 4.035 (.04) A.

The applicant has provided all of the applicable general submission requirements contained in this subsection.

Zoning-Generally Section 4.110

This proposed development is in conformity with the applicable zoning district and City review uses the general development regulations listed in Sections 4.150 through 4.199.

## Request A: Stage 1 Preliminary Plan (STG122-0006)

As described in the Findings below, the request meets the applicable criteria or will by conditions of approval.

#### Planned Development Regulations

Planned Development Purpose & Lot Qualifications Subsections 4.140 (.01) and (.02)

**A1.** The property is of sufficient size to be developed in a manner consistent the purposes and objectives of Section 4.140. The subject property is greater than 2 acres and is designated for industrial development in the Comprehensive Plan. Concurrent with the request for a Stage 1 Preliminary Plan, the applicant has requested annexation of the property and rezoning to PDI-RSIA (Planned Development Industrial-Regionally Significant Industrial Area). These requests were approved on 1<sup>st</sup> Reading by the City Council on March 20, 2023, and are scheduled for 2<sup>nd</sup> Reading on April 3, 2023 (Ordinances No. 875 (ANNX22-0004) and No. 876 (ZONE22-0005)). The property will be developed as a planned development in accordance with this subsection.

Ownership Requirements Subsection 4.140 (.03)

**A2.** All the land subject to change under the proposal is under a single ownership.

Professional Design Team Subsection 4.140 (.04)

**A3.** As can be found in the applicant's submitted materials, appropriate professionals have been involved in the planning and permitting process. Simone O'Halloran, with MDG Architecture/Interiors, is the applicant's representative.

Planned Development Permit Process Subsection 4.140 (.05)

**A4.** The subject property is greater than two (2) acres, is designated for industrial development in the Comprehensive Plan, and is proposed to be zoned Planned Development Industrial-Regionally Significant Industrial Area (PDI-RSIA); see Finding A1. The property will be developed as a planned development in accordance with this subsection.

Consistency with Comprehensive Plan and Other Applicable Plans Subsection 4.140 (.06) and 4.140 (.09) J. 1.

**A5.** The proposed project, as found elsewhere in this report, complies with the Planned Development Industrial-Regionally Significant Industrial Area zoning designation, which implements the Comprehensive Plan designation of Industrial for this property.

#### Application Requirements Subsection 4.140 (.07)

- **A6.** Review of the proposed Stage 1 Preliminary Plan has been scheduled for a public hearing before the Development Review Board, in accordance with this subsection, and the applicant has met all the applicable submission requirements as follows:
  - The property affected by the Stage 1 Preliminary Plan is under the sole ownership of PCT NW Properties OR, LLC, dba Precision Countertops, Inc., and the application has been signed by the property owners.
  - The application for a Stage 1 Preliminary Plan has been submitted on a form prescribed by the City.
  - The professional design team and coordinator have been identified. See Findings A3 and B3.
  - The applicant has stated the various uses involved in the Stage 1 Preliminary Plan and their locations.
  - The boundary affected by the Stage 1 Preliminary Plan has been clearly identified and legally described.
  - Sufficient topographic information has been submitted.
  - Information on the land area to be devoted to various uses has been provided.
  - Any necessary performance bonds will be required.
  - Waiver information has been submitted.

# Planned Development Industrial-Regionally Significant Industrial Area (PDI-RSIA) Zone

Purpose of PDI-RSIA Subsection 4.135.5 (.01)

**A7.** The uses proposed in the Stage 1 Preliminary Plan area are limited to industrial uses allowed in the PDI-RSIA zone, supporting the purpose stated in this subsection.

Uses Typically Permitted Subsection 4.135.5 (.03)

**A8.** The proposed development consists of a corporate headquarters/fabrication facility where the intended uses include showroom, office, storage, and fabrication spaces for receiving, unloading, storing, cutting, and delivering kitchen countertops. These uses are consistent with the uses typically permitted in the PDI-RSIA zone and are, therefore, allowed uses.

Prohibited Uses Subsection 4.135.5 (.04)

**A9.** No prohibited uses are proposed by the applicant. Performance standards will be required to be met as part of the Stage 2 Final Plan review.

Block and Access Standards Subsections 4.135.5 (.05) and 4.131 (.03)

**A10.** The subject property is located within the Coffee Creek Design Overlay District and, therefore, subject to the Regulating Plan in Figure CC-1, which identifies SW Garden Acres Road as "Existing/Planned Addressing Street" and "Required Supporting Streets" along the property's north and east boundaries. No additional required Supporting Streets are identified abutting the subject property. Therefore, no additional streets are required at this location to satisfy the applicable block and access standards.

## PDI-RSIA Performance Standards

Industrial Performance Standards Subsections 4.135 (.06) A. through N.

**A11.** The Stage 1 Preliminary Plan enables conformance with the industrial performance standards. Final compliance will be reviewed with the Stage 2 Final Plans. See Finding B26.

## Other Standards for PDI-RSIA Zone

Lot Size Subsections 4.135.5 (.07) A.

**A12.** Nothing in the Stage 1 Preliminary Plan would prevent lot size requirements from being met.

Setbacks Subsections 4.135.5 (.07) C. through E.

**A13.** Nothing in the Stage 1 Preliminary Plan would prevent setback requirements from being met.

## Coffee Creek Industrial Design Overlay District

Purpose of Coffee Creek Industrial Design Overlay District – High Quality Site Design Subsection 4.134 (.01) A.

**A14.** The proposed development features a high-quality industrial building as a corporate headquarters/fabrication facility for a single tenant. The proposed site plan responds to the existing site by orienting the building and circulation areas to occupy roughly the western half of the subject site, maintaining the eastern half in its undeveloped state until it is developed in the future. Proposed high quality landscaping is consistent with the Coffee Creek Design Overlay District by providing a dense planted area along SW Garden Acres Road, along with a wayside area that has been designed to connect with the public sidewalk system and provide sightlines into the seating area for additional safety. Dense landscaping along the Supporting Street helps to soften the profile of the building along the street and obscure views of the truck maneuvering and loading berth area located on the east side of the proposed building.

Purpose of Coffee Creek Industrial Design Overlay District – Multi-Modal **Transportation Network** Subsection 4.134 (.01) B.

**A15.** Street improvements, including sidewalks and a buffered bike lane providing multi-modal access to the site, were recently constructed on the east side of SW Garden Acres Road as part of a City-funded capital improvement project. The applicant proposes on-site landscaping and circulation that integrate with these improvements consistent with the SW Garden Acres Road cross-section as prescribed in the Coffee Creek Industrial Design Pattern Book. The applicant also proposes Supporting Street improvements on the north side of the property to the eastern extent of the developed area in two phases, including an interim driveway access on SW Garden Acres Road that will transition to a driveway off the Supporting Street when the property to the north develops in the future. The proposed Supporting Street cross-section is consistent with that prescribed in the Coffee Creek Industrial Design Pattern Book. The east half of the Supporting Street along the north property boundary and the Supporting Street along the east boundary will be constructed when the remainder of the site is developed in the future.

Purpose of Coffee Creek Industrial Design Overlay District – Preservation of Natural Features

Subsection 4.134 (.01) C.

A16. The site contained a house and outbuildings for residential and agricultural use on the western portion of the property; however, these structures have since been demolished by the property owner. There is an open area in the center and mature trees in the western and eastern parts of the property. As described in the applicant's narrative, in an effort to maintain and create habitat-friendly development, the applicant has elected to leave more than half the overall site in a natural grassy state until future development occurs and maintained existing trees where possible, concentrated in the site's southeast corner.

Purpose of Coffee Creek Industrial Design Overlay District - Minimize Adverse Impacts

Subsection 4.134 (.01) D.

**A17.** The proposed development will meet the required buffering and screening requirements and industrial performance standards, thereby minimizing impacts on adjacent properties.

Purpose of Coffee Creek Industrial Design Overlay District – Minimize Visibility of Parking and Circulation Areas Subsection 4.134 (.01) E.

**A18.** The applicant has minimized the visibility of parking, circulation, and loading areas to the greatest extent possible by including plantings along SW Garden Acres Road and the Supporting Street. Vehicular parking areas have been provided along the west and east sides of the property and are screened by landscaping from adjacent properties.

Purpose of Coffee Creek Industrial Design Overlay District – Pleasant and Functional Industrial District Subsection 4.134 (.01) F.

A19. The proposed landscaping, wayside, pedestrian pathways, and parking screening will contribute toward the creation of a pleasant and functional industrial district for employees and visitors.

Purpose of Coffee Creek Industrial Design Overlay District – Timely and Predictable Process

Subsection 4.134 (.01) G.

**A20.** The proposed application is being reviewed consistent with the procedures identified in the Development Code and Coffee Creek Industrial Design Pattern Book.

Applicability of Coffee Creek Industrial Design Overlay District Subsection 4.134 (.02) A.-D.

A21. The proposal is for the construction of a new building, therefore, the regulations of Section 4.134 apply.

Exceptions to Coffee Creek Industrial Design Overlay District Subsection 4.134 (.03) A.-D.

**A22.** The proposed development does not include any activities subject to these exceptions.

Uses Typically Permitted Subsection 4.134 (.04)

**A23.** The proposed use as a corporate headquarters/fabrication facility is permitted per Section 4.135.5 (.03). See Finding A8.

**Prohibited Uses** Subsection 4.134 (.05)

**A24.** The proposed use is not prohibited per Subsection 4.135.5 (.03).

## Request B: Stage 2 Final Plan (STG222-0007)

As described in the Findings below, the request meets the applicable criteria or will by conditions of approval.

#### **Planned Development Regulations-Generally**

Planned Development Purpose and Lot Qualifications Subsections 4.140 (.01) and (.02)

**B1**. The proposed Stage 2 Final Plan is consistent with the Planned Development Regulations and is of sufficient size to be developed in a manner consistent with the purposes and objectives of Section 4.140. The subject property is greater than two (2) acres and is designated for industrial development in the Comprehensive Plan. Concurrently with the request for a Stage 2 Final Plan, the applicant proposes to rezone the property to PDI-RSIA (Planned Development Industrial-Regionally Significant Industrial Area); see Finding A1. The property will be developed as a planned development in accordance with this subsection.

Ownership Requirements Subsection 4.140 (.03)

**B2.** The land included in the proposed Stage 2 Final Plan is under the ownership of PCT NW Properties OR, LLC, dba Precision Countertops, Inc. and the application has been signed by an authorized representative.

Professional Design Team Subsection 4.140 (.04)

**B3.** As can be found in the applicant's submitted materials, appropriate professionals have been involved in the planning and permitting process. Simone O'Halloran, with MDG Architecture/Interiors, has been designated the coordinator for the planning portion of the project.

Planned Development Permit Process Subsection 4.140 (.05)

**B4.** The subject property is greater than two (2) acres, is designated for industrial development in the Comprehensive Plan, and is intended to be zoned PDI-RSIA. The property will be developed as a planned development in accordance with this subsection.

## Stage 2 Final Plan Submission Requirements and Process

Timing of Submission Subsection 4.140 (.09) A.

**B5.** The applicant is requesting both Stage 1 Preliminary Plan and Stage 2 Final Plan approval, together with Site Design Review, as part of this application. The Stage 2 Final Plan provides sufficient information regarding conformance with both the Stage 1 Preliminary Plan and Site Design Review.

Development Review Board Role Subsection 4.140 (.09) B.

**B6.** The Development Review Board (DRB) is considering all applicable permit criteria set forth in the Planning and Land Development Code and staff is recommending the DRB approve the application with conditions of approval.

Stage 1 Conformance, Submission Requirements Subsection 4.140 (.09) C.

**B7.** The Stage 2 Final Plan substantially conforms to the proposed Stage 1 Preliminary Plan, which has been submitted concurrently. The applicant has provided the required drawings and other documents showing all the additional information required by this subsection.

Stage 2 Final Plan Detail Subsection 4.140 (.09) D.

**B8.** The applicant has provided sufficiently detailed information to indicate fully the ultimate operation and appearance of the development, including a detailed site plan, landscape plans, and elevation drawings.

Submission of Legal Documents Subsection 4.140 (.09) E.

**B9.** No additional legal documentation is required for dedication or reservation of public facilities.

Expiration of Approval Subsection 4.140 (.09) I. and Section 4.023

**B10.** The Stage 2 Final Plan approval, along with other associated applications, will expire two (2) years after approval, unless an extension is approved in accordance with these subsections. The applicant intends to construct the proposed building in one (1) implementation phase promptly after land use approval, and well within the allotted time period.

Consistency with Plans Subsection 4.140 (.09) J. 1.

**B11.** As documented in the applicant's materials, the proposed development of a corporate headquarters/fabrication facility is consistent with the planned economic uses and activities and the form of development the City's planning work has been designed to foster and support. This project is the fourth project in the Coffee Creek Master Plan area that is being reviewed with the Coffee Creek Industrial Design Overlay District and Pattern Book. The property is intended to be zoned Planned Development Industrial-Regionally Significant Industrial Area (PDI-RSIA) consistent with the Industrial designation in the Comprehensive Plan. To staff's knowledge, the location, design, size, and uses are consistent with other applicable plans, maps, and ordinances, or will be by specific conditions of approval.

Traffic Concurrency Subsection 4.140 (.09) J. 2.

- **B12.** As shown in Traffic Impact Study, included in Exhibit B1, the LOS D standard will continue to be met by existing street improvements at the studied intersections with existing, planned, and this proposed development as follows:
  - SW Garden Acres Road/SW Ridder Road/SW Clutter Street: LOS A/B, Volume-to-Capacity Ratio 0.31
  - SW Ridder Road/SW 95th Avenue: LOS C, Volume-to-Capacity Ratio 0.74

Facilities and Services Concurrency Subsection 4.140 (.09) J. 3.

**B13.** The proposed development will be adequately served by existing or immediately planned facilities and services as required by this standard. Frontage improvements were previously completed as part of the SW Garden Acres capital improvement project and right-of-way dedications in SW Garden Acres Road and the new Supporting Street along the north property boundary are required by Engineering conditions of approval consistent with City design sections for these streets. These facilities will provide access to the site consistent with access spacing requirements that apply to SW Garden Acres Road and will enable the property to the north and east to obtain access via the Supporting Street without adding driveways on this SW Garden Acres Road. Utility services capable of serving the site are in place in SW Garden Acres Road. Extensions and connections will be made pursuant to Public Works standards and permitting.

Adherence to Approved Plans Subsection 4.140 (.10) A.

**B14.** A condition of approval ensures adherence to approved plans except for minor revisions by the Planning Director.

## Standards Applying in All Planned Development Zones

Additional Height Guidelines Subsection 4.118 (.01)

**B15.** Staff does not recommend the Development Review Board require a height less than the applicant proposes as the building height provides for fire protection access, does not abut a low density zone, and does not impact scenic views of Mt. Hood or the Willamette River.

Underground Utilities Subsection 4.118 (.02)

**B16.** All utilities on the property are required to be underground.

Waivers Subsection 4.118 (.03)

**B17.** The applicant is requesting one (1) waiver, see Request D.

Other Requirements or Restrictions Subsection 4.118 (.03) E.

**B18.** No additional requirements or restrictions are recommended pursuant to this subsection. Performance standards and requirements of the PDI-RSIA zone address potential impacts from noise, odor, glare, etc.

Impact on Development Cost Subsection 4.118 (.04)

**B19.** In staff's professional opinion, the determination of compliance or attached conditions of approval do not unnecessarily increase the cost of development, and no evidence has been submitted to the contrary.

Requiring Tract Dedications Subsection 4.118 (.05)

**B20.** No additional tracts are being required. A public access and utility easement agreement is required over the Supporting Street per Engineering conditions of approval.

Habitat Friendly Development Practices Subsection 4.118 (.09)

**B21.** Grading will be limited to that needed for the proposed improvements, no significant native vegetation would be retained by an alternative site design, the City's stormwater standards will be met limiting adverse hydrological impacts on water resources, and no impacts on significant wildlife corridors or fish passages have been identified.

# Planned Development Industrial-Regionally Significant Industrial Area (PDI-RSIA) Zone

Purpose of PDI-RSIA Subsection 4.135.5 (.01)

**B22.** The proposed development consists of a corporate headquarters/fabrication facility where the intended uses include showroom, office, storage, and fabrication spaces for receiving, unloading, storing, cutting, and delivering kitchen countertops. This meets the purpose statement of the PDI-RSIA zone as it provides for a regionally significant industrial operation and employment opportunities on an underutilized industrial site.

Uses Typically Permitted Subsection 4.135.5 (.03)

**B23.** A corporate headquarters/fabrication facility with showroom, office, storage, and fabrication spaces is consistent with the permitted uses in the PDI-RSIA zone.

Prohibited Uses Subsection 4.135.5 (.04)

**B24.** The applicant is not requesting approval for any prohibited use.

Block and Access Standards Subsections 4.135.5 (.05) and 4.131 (.03)

**B25.** The subject property is in the Coffee Creek Industrial Design Overlay District and, therefore, subject to the Regulating Plan in Figure CC-1, which identifies SW Garden Acres as an existing/planned Addressing Street. The regulating plan also identifies future required Supporting Streets bordering the subject property along its north and east boundaries.

## PDI-RSIA Performance Standards

Industrial Performance Standards Subsections 4.135 (.06) A. through N.

**B26.** The proposed project meets the performance standards of this subsection as follows:

- **Pursuant to Standard A** (enclosure of uses and activities), all non-parking/loading activities and uses are completely enclosed within the proposed building.
- **Pursuant to Standard B** (vibrations), there is no indication that the proposed development will produce vibrations detectable off site without instruments; as described by the applicant, fabrication cutting tools will be installed on raised sleepers and sound dampeners to ensure vibration or sound of machinery is not detectable offsite.
- **Pursuant to Standard C** (emissions), there is no indication that odorous gas or other odorous matter will be produced by the proposed use; as described in the applicant's narrative, water used to assist with cutting will reduce particles going airborne.
- Pursuant to Standard D (open storage), there are no open storage areas proposed.
- **Pursuant to Standard E** (operations and residential areas), no residential districts exist within 100 feet of building openings and proposed loading zones and, as described by the applicant, operations will be limited to typical business hours of 9:00 am to 4:00 pm.
- **Pursuant to Standard F** (heat and glare, exterior lighting), per the applicant's narrative, the proposed building has been designed with exterior materials chosen and incorporated to eliminate heat or glare; operations are wholly enclosed and will not produce glare or heat impacting the surrounding area; exterior lighting is required to meet outdoor lighting standards as is not expected to produce light on adjacent properties.

- **Pursuant to Standard G** (dangerous substances), there are no prohibited dangerous substances expected on the development site.
- **Pursuant to Standard H** (liquid and solid wastes), there is no evidence that the standards for liquid and solid waste will be violated.
- **Pursuant to Standard I** (noise), there is no evidence that noise generated from the proposed operations will violate the City's Noise Ordinance. Noises produced in violation of the Noise Ordinance would be subject to the enforcement procedures established in Wilsonville Code (WC) 6.204 for such violations.
- **Pursuant to Standard J** (electrical disturbances), no functions or construction methods are proposed that would interfere with electrical systems, and any construction activity that may require temporary electrical disruption for safety or connection reasons will be limited to the project site and coordinated with appropriate utilities.
- **Pursuant to Standard K** (discharge of air pollutants), there is no evidence that any prohibited discharge will be produced by the proposed project.
- **Pursuant to Standard L** (open burning), no open burning is proposed on the development site.
- **Pursuant to Standard M** (outdoor storage), no outdoor storage is proposed on the development site.
- **Pursuant to Standard N** (unused area landscaping), the west portion of the subject property will be completely developed with buildings, circulation areas, and landscaping; the east portion of the property, which is not proposed for development in the current application, will be maintained through the applicant's landscape maintenance program until future development occurs.

# Other Standards for PDI-RSIA Zone

Lot Size Subsections 4.135.5 (.07) A.

**B27.** The existing parcel is less than 50 acres. The applicant has not submitted a request for land division, therefore, this subsection is not applicable.

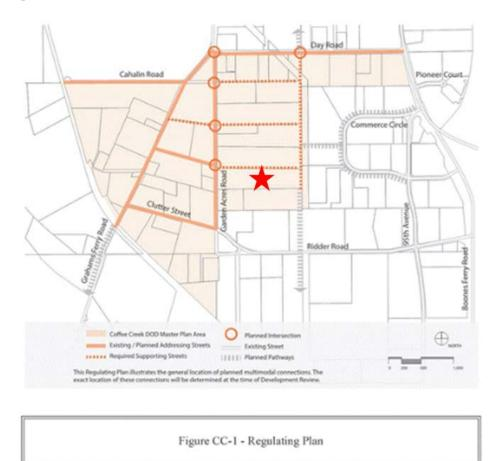
Setbacks and Corner Vision Subsections 4.135.5 (.07) C. through F.

**B28.** The proposed building is setback at least 30 feet on all sides of the property. The Supporting Street required by the Coffee Creek Regulating Plan (Figure CC-1) will be constructed in a public access and utility easement along the north property boundary rather than in a public right-of-way. The northwest property corner is an identified intersection, and landscape plantings and maintenance practices at this location will ensure that adequate sight distances are maintained for safe operations. See Finding B40 for additional information on setbacks within the Coffee Creek Industrial Design Overlay District.

## Coffee Creek Design Overlay District Standards

Regulating Plan Subsection 4.134 (.06) A.

**B29.** As shown below, the proposed development, indicated with a red star, fronts on SW Garden Acres Road (primary frontage), which is classified as an Addressing Street on the Regulating Plan. A Required Supporting Street is proposed along the north boundary of the property to the east extent of the developed area as an access easement providing connection to SW Garden Acres Road for the subject property and the one to the north. The remainder of this Supporting Street and a second Supporting Street on the property's east boundary will be constructed in the future when the eastern part of the property is developed.



#### Connectivity Standards Subsection 4.134 (.06) B. 1.-2.

**B30.** The proposed development has primary frontage on SW Garden Acres Road, an Addressing Street. There are two required Supporting Streets on the north and east sides

of the property, and no Through Connections shown on Figure CC-4 adjacent to the property.

Review Process Subsection 4.134 (.07)

**B31.** The applicant has addressed provisions of Sections 4.197, 4.700, and 4.140, as applicable, for the proposed development.

Waivers Subsection 4.134 (.08) A. 1.-3.

**B32.** The applicant requests one (1) waiver in accordance with this subsection. See Request D.

## Coffee Creek Design Overlay District Regulating Plan

Addressing Streets Subsection 4.134 (.09) A. 1.

**B33.** The project abuts SW Garden Acres Road on west, which is designated an Addressing Street on the Regulating Plan, and the building's designated primary frontage faces this street.

Overlay District Subsection 4.134 (.09) A. 2.

**B34.** The subject property is located within the Coffee Creek Industrial Design Overlay District and is subject to the Connectivity Standards shown on Figures CC-4 and Table CC-1.

Connectivity Standards Subsection 4.134 (.10) A.

**B35.** The subject property is not located within the area shown on Figure CC-1 bounded by Addressing Streets; however, it must meet the connectivity standards for Addressing and Supporting Streets in the Regulating Plan. It is bounded on the west by Addressing Street SW Garden Acres Road. Pursuant to this standard, Figure CC-1 and Figure CC-2, the applicant will construct a Supporting Street within a public access and utility easement along the north boundary of the site, to the east extent of the site development area. Initially the Supporting Street will include an interim driveway access on SW Garden Acres Road; this will transition to a driveway off the Supporting Street when the property to the north develops in the future, meeting the minimum driveway spacing and curb-to-curb distance requirements on the primary frontage and creating the planned intersection at SW Garden Acres Road and the Supporting Street. The Supporting Street will be extended in the future to intersect with a second Supporting Street on the site's east boundary when that half of the property is developed.

Street Types Subsection 4.134 (.10) A. 1.-2.

**B36.** The subject property abuts Addressing Street SW Garden Acres Road and two (2) required Supporting Streets along the north and east property boundaries. Frontage improvements meeting Addressing Street requirements already have been constructed along the SW Garden Acres Road frontage. The Supporting Street requirements along the north boundary of the site to the east extent of the development area also will be met.

Planned Pathways Subsection 4.134 (.10) B.

**B37.** The subject property is not located near a planned pathway as shown in the Transportation System Plan or Figure CC-1 – Regulating Plan.

Maximum Connection Spacing Subsection 4.134 (.10) C.

**B38.** A Supporting Street on the north property boundary is proposed that meets the maximum connection spacing requirements as shown in Finding B40.

Connectivity Master Plan Requirement Subsection 4.134 (.02) D.

**B39.** The applicant's site plans (Sheet A1.1 and A1.2 in Exhibit B2) provide the information necessary to determine compliance with applicable connectivity requirements. Frontage improvements have already been made along the east side of SW Garden Acres Road, along the property's west boundary, including interim driveway access to existing rural residential development that may not meet driveway spacing standards for this arterial street. This driveway will be closed and access taken from the proposed Supporting Street as development occurs in the future. As the fourth project within the Coffee Creek Industrial Design Overlay District, there are no existing walkways, waysides or other features located near the subject property.

Development Standards Subsection 4.134 (.11)

**B40.** The proposed development is bounded by Addressing Street SW Garden Acres Road on the west, with a Supporting Street proposed along the north property boundary and required in the future along the east boundary, and is designated as a parcel subject to the Development Standards in Tables CC-1 through CC-4. Responses to the applicable criteria in Tables CC-1 through CC-4 are shown in the tables below.

Table CC-1 Street Design and Connectivity			
	Addressing Streets	Supporting Streets	
General	Development Standards within this table	are not adjustable.	
	<u>Response</u> : The applicant does not propose any adjustments to the standards within Table CC-1 Street Design and Connectivity.		
Connection Spacing	Not applicable, Addressing Streets exist or are planned	600 feet, maximum, centerline to centerline.	
		Supporting Streets and Through Connections shall intersect with Garden Acres Road as shown on Figure CC-1, Regulating Plan; or if the Addressing Street is Day Road, no less than 1,000 feet apart, centerline to centerline.	
connection spacing s Required Supporting	osed development abuts Addressing Street standards are not applicable to this street. T g Streets along its north and east sides cons shown on Figure CC-1.	The proposed development also abuts	
Connection Type	Addressing Streets are Day Road, Grahams Ferry Road, Cahalin Road, Garden Acres Road, Garden Acres Road, and "Future" Street.	Supporting Streets are those meeting Specifications, Figure CC-2. A Required Supporting Street is one that intersects with an Addressing Street. The exact location and design of these connections will be determined at the time of development review.	
	osed development abuts Addressing Street orting Streets on its north and east sides, co		
Connection Hierarchy and Primary Frontage			
<u>Response</u> : The building is designed to face Addressing Street SW Garden Acres Road as the primary frontage. The Required Supporting Street on the property's north side provides a connection to this Addressing Street as well as driveway access to the interior of the site and, in the future, to a second Required Supporting Street on the property's east boundary.			

Development Review Board Panel 'A' Staff Report <u>Amended and Adopted April 10, 2023</u> DB22-0011 Precision Countertops

Table CC-2 District Wide Planning and Landscaping			
	Addressing Streets	Supporting Streets	
General	• Section 4.610.10 for tree removal,	<ul> <li>Section 4.176 for landscaping standards</li> <li>Section 4.610.10 for tree removal, relocation or replacement.</li> <li>Section 4.610.10 (.01) C. for consideration of development alternatives to</li> </ul>	
The project's pla	applicant has addressed the above provisions in anting plan meets or exceeds the General Lands ides a range of Low Screen to High Screen land	scaping standard along SW Garden Acres	

Road, and provides a range of Low Screen to High Screen landscaping along this Addressing Street and the Supporting Street on the north side of the property. See Request F for the Type C Tree Removal Plan.

Table CC-3 Site Design			
	Addressing Streets	Supporting Streets	
1. Parcel Access	1. Parcel Access		
northeast corners of configuration suitab the east driveway at	<ul> <li>Unless noted otherwise below, the following provisions apply:</li> <li>Section 4.177 (.02) for street design;</li> <li>Section 4.177 (.03) to (.10) for sidewalks, bike facilities, pathways, transit improvements, access drives &amp; intersection spacing.</li> <li>The following Development Standards are adjustable:</li> <li>Parcel Driveway Spacing: 20%</li> <li>Parcel Driveway Width: 10%</li> </ul> riveways are proposed on the northern Supporting Street, near the northwest and the building. Each of the driveways is designed with a location, width, and le to accommodate turning movements by all types of vehicles, including trucks via the back of the building. The applicant has requested a waiver to address proposed veway. With the requested waiver, the project complies. See Request D.		
Parcel Driveway Access	Not applicable	Limited by connection spacing standards Parcel Driveway Access may be employed to meet required connectivity, if it complies with Supporting Street Standards for Connection Spacing and Connection Type, see Figure CC-6. Subject to approval by City Engineer	

Table CC-3 Site Design		
	Addressing Streets	Supporting Streets
<u>Response</u> : Two (2) driveways are proposed on the northern Supporting Street, therefore, this standard applies.		
Parcel Driveway Spacing	Not applicable	150 feet, minimum See Figure CC-6
<u>Response</u> : The two (2) proposed driveways on the northern Supporting Street are spaced approximately 425 feet apart, which exceeds this standard.		
Parcel Driveway Width	Not applicable	24 feet, maximum or complies with Supporting Street Standards
<u>Response</u> : As discussed above, two (2) driveways are proposed on the northern Supporting Street. The applicant has requested a waiver to increase the width of the east driveway to accommodate truck turning movements to access the loading area on the east side of the building. With the requested waiver, the project complies. See Request D.		
2. Parcel Pedestrian	Access	
General	<ul> <li>Unless noted otherwise below, the following provisions apply:</li> <li>Section 4.154 (.01) for separated &amp; direct pedestrian connections between parking, entrances, street right-of-way &amp; open space</li> <li>Section 4.167 (.01) for points of access</li> </ul>	
<u>Response</u> : General p 63.	parcel pedestrian access standards are addro	essed in this staff report in Findings B54-
Parcel Pedestrian Access Spacing	No restriction	
-	pproximately 100 feet between parcel pede the primary frontage on SW Garden Acres	-
Parcel Pedestrian Access Width	8 feet wide minimum	
Acres Road into the	cant provides one 8-foot-wide pedestrian a site at the center front of the building (wes porting Street north of the main building er	t of the main entry) and from the

Table CC-3 Site Design		
	Addressing Streets	Supporting Streets
Parcel Pedestrian Access to Transit	Provide separated & direct pedestrian connections between transit stops and parking, entrances, street right-of-way & open space.	
Garden Acres Road a conflict with drivewa entrance that have g access to SW Garden	s between the public sidewalk and the mai are located at the center and northwest cor ays and provides drive aisle crossings at lo bod visibility for safety. These connections Acres Road, which connects to the closest as to any other transit stops that may serve	ner of the building. Routing avoids ocations near the primary building provide direct and separated pedestrian existing transit service in SW Grahams
3. Parcel Frontage		
Parcel Frontage, Defined	Parcel Frontage shall be defined by the linear distance between centerlines of the perpendicular Supporting Streets and Through-Parcel Connections. Where Parcel Frontage occurs on a curved segment of a street, Parcel Frontage shall be defined as the linear dimension of the Chord.	
-	nce along the primary frontage, SW Garder t on the property's north side and south pr	
Primary Frontage, Defined	The Primary Frontage is the Parcel Frontage on an Addressing Street. If the parcel is not bounded by Addressing Streets, it is the Parcel Frontage on a Supporting Street. See Figure CC-5.	
<u>Response</u> : The site has Addressing Street SW Garden Acres Road on its west side, which is designated as the Primary Frontage.		
Parcel Frontage Occupied by a Building	A minimum of 100 feet of the Primary Frontage shall be occupied by a building. The maximum Primary Frontage occupied by a building shall be limited only by required side yard setbacks.	No minimum
Garden Acres Road, front (primary) façac practically the full av	psed building is sited with its short axis par and its long access parallel to the Supporti le is roughly 240 feet long, with the west w vailable length of the frontage, except to the ss, parking, and circulation around the bui	ng Street along its north boundary. Its vall of the proposed building extending e extent needed to provide landscaping
4. Parking Location and Design		

	Table CC-3 Site Design		
	Addressing Streets	Supporting Streets	
General	<ul> <li>Unless noted otherwise below, the following provisions apply:</li> <li>Section 4.155 (03) Minimum and Maximum Off-Street Parking Requirements</li> <li>Section 4.155 (04) Bicycle Parking</li> <li>Section 4.155 (06) Carpool and Vanpool Parking Requirements</li> <li>Section 4.176 for Parking Perimeter Screening and Landscaping - permits the parking landscaping and screening standards as multiple options</li> <li>The following Development Standards are adjustable:</li> <li>Parking Location and Extent: up to 20 spaces permitted on an Addressing Street</li> </ul>		
	osed 15 passenger vehicle parking stalls sho W Garden Acres Road frontage are within t		
Parking Location and Extent	Limited to one double-loaded bay of parking, 16 spaces, maximum, designated for short-term (1 hour or less), visitor, and disabled parking only between right-of-way of Addressing Street and building.	Parking is permitted between right-of- way of Supporting Street and building.	
Building Entrance a	ing area near the northwest corner of the bund SW Garden Acres Road, an Addressing paces in a double-loaded bay designated for	Street, provides 15 of the site's 71	
Parking Setback	20 feet minimum from the right-of-way of an Addressing Street.	15 feet minimum from the right-of-way of a Supporting Street.	
and Addressing Stre	parking area near the Primary Building En eet SW Garden Acres Road is set back 20 fee south side of the Supporting Street is set ba the standard.	et from the right-of-way line, and the east	
Parking Lot Sidewalks	Where off-street parking areas are designed for motor vehicles to overhang beyond curbs, sidewalks adjacent to the curbs shall be increased to a minimum of seven (7) feet in depth.	Where off-street parking areas are designed for motor vehicles to overhang beyond curbs, planted areas adjacent to the curbs shall be increased to a minimum of nine (9) feet in depth.	

Table CC-3 Site Design				
	Addressing Streets	Supporting Streets		
Street SW Garden A Street are locations v to parking spaces at minimum depth. Th	ng bays adjacent to the public entrance of t cres Road and one bay of parking in the eas where motor vehicles may overhang beyon the front of the building is eight (8) feet de e landscape area adjacent to parking space et deep, which exceeds the nine (9) foot min	st parking area adjacent to the Supporting d the curb. The sidewalk shown adjacent ep, which exceeds the seven (7)-foot s along the Supporting Street in the east		
Parking Perimeter Screening and Landscaping	Screen parking area from view from Add means of one or more of the following: a. General Landscape Standard, Section 4 b. Low Berm Standard, Section 4.176 (.02) perpendicular Supporting Street or Throw centerline.	.176 (.02) C. E., except within 50 feet of a		
from Addressing Str high screening woul Building Entrance at requirements of Low	osed project includes dense landscape plan reet SW Garden Acres Road. One exception d conflict with the Design Standard requir the northwest corner of the building. The v and High Screen Landscape Standards in en addressed under Findings B105-110 and	is that low screening is proposed where ing a direct line of sight to the Primary Supporting Street will meet the accordance with Section 4.176 (.02) D.		
Off-Street Loading Berth	One loading berth is permitted on the front façade of a building facing an Addressing Street. The maximum dimensions for a loading berth are 16 feet wide and 18 feet tall. A clear space 35 feet, minimum is required in front of the loading berth. The floor level of the loading berth shall match the main floor level of the primary building. No elevated loading docks or recessed truck wells are permitted. Access to a Loading Berth facing an Addressing Street may cross over, but shall not interrupt or alter, a required pedestrian path or sidewalk. All transitions necessary to accommodate changes in grade between access aisles and the loading berth shall be integrated into adjacent site or landscape areas.	No limitation. Shall meet minimum standards in Section 4.155(.05).		

Table CC-3 Site Design				
	Addressing Streets Supporting Streets			
	Architectural design of a loading berth on an Addressing Street shall be visually integrated with the scale, materials, colors, and other design elements of the building.			
-	façade (west elevation) of the building face ths. All loading berths are located at the rea t.			
Carpool and Vanpool Parking	No limitation			
-	ur (4) proposed ADA accessible parking spa none of the other proposed passenger veh pol/carpool parking.	· · · · · ·		
5. Grading and Reta	aining Walls			
General	<ul><li>The following Development Standards are adjustable:</li><li>Retaining Wall Design: 20%</li></ul>			
<u>Response</u> : No retaini	ing walls are needed as the site is fairly flat	and does not require substantial grading.		
Maximum height	Where site topography requires adjustments to natural grades, landscape retaining walls shall be 48 inches tall maximum. Where the grade differential is greater than 30 inches, retaining walls may be stepped.			
Required Materials	Materials for retaining walls shall be unpainted cast-in-place, exposed-aggregate, or board-formed concrete; brick masonry; stone masonry; or industrial-grade, weathering steel plate.			
Retaining Wall Design	Retaining walls longer than 50 linear feet shall introduce a 5-foot, minimum horizontal offset to reduce their apparent mass.			
Response: No retaining walls are proposed.				
6. Planting				
General	<ul><li>Unless noted otherwise below, the following provisions apply:</li><li>Section 4.176 Landscaping and Screening Standards</li></ul>			

Table CC-3 Site Design					
	Addressing Streets Supporting Streets				
Landscaping Standards Permitted	General Landscape Standard, Section 4.176 (.02) C. Low Berm Standard, Section 4.176 (.02) E., except within 50 feet of a perpendicular Supporting Street or Through Connection as measured from the centerline	General Landscape Standard, Section 4.176(.02)C. Low Screen Landscape Standard, Section 4.176(.02)D. Screen loading areas with High Screen Landscaping Standard, Section 4.176(.02)F., and High Wall Standard, Section 4.176(.02)G.			
Landscape or Low Se	cant has prepared landscaping plans that c creen Landscape standard along SW Garde oading berths will be screened with High S Wall standard.	en Acres Road and the Required			
7. Location and Scre	eening of Utilities and Services				
General	<ul> <li>Unless noted otherwise below, the following provisions apply:</li> <li>Sections 4.179 and 4.430. Mixed Solid Waste and Recyclables Storage in New Multi-Unit Residential and Non-Residential Buildings</li> </ul>				
	cant has addressed the standards for trash/ n Republic Services supporting the propose				
Location and Visibility	Site and building service, equipment, and outdoor storage of garbage, recycling, or landscape maintenance tools and equipment is not permittedSite and building service, utility equipment, and outdoor storage of garbage, recycling, or landscape maintenance tools and equipment is no permitted within the setback				
	osed trash/recycling area is located at the b sing Street SW Garden Acres Road or with rth side.				
Required Screening	Not permitted	High Screen Landscaping Standard, Section 4.176(.02)F. and/or High Wall Standard, Section 4.176 (.02) G.			
-	/recycling area at the back (east side) of the h Wall standard consistent with this requir				

Table CC-4 Building Design				
	Addressing Streets Supporting Streets			
1. Building Orient	ation			
Front Façade	<ul> <li>Buildings shall have one designated front façade and two designated side façades.</li> <li>If one of the streets or connections bounding a parcel is an Addressing Street, the front façade of the building shall face the Addressing Street.</li> <li>If two of the streets or connections bounding a parcel are Addressing Streets, the front façade of the building may face either Addressing Street, except when one of the Addressing Streets is Day Road. In that case, the front façade must face Day Road.</li> <li>If none of the bounding streets or connections is an Addressing Street, the front façade of the building streets or connections for the Addressing Street, the front façade must face Day Road.</li> <li>If none of the bounding streets or connections is an Addressing Street, the front façade of the building shall face a Supporting Street.</li> <li>See Figure CC-5.</li> </ul>			
and the north side of	t façade of the proposed building faces Add of the proposed building faces a Required Su rural residential or undeveloped land.	8		
Length of Front Façade	A minimum of 100 feet of the Primary Frontage shall be occupied by a building. The maximum Primary Frontage occupied by a building shall be limited only by required side yard setbacks.			
-	ding frontage faces Addressing Street SW Ga in excess of the minimum standard of 100 fe			
Articulation of Front Façade	culation of Applies to a Front Façade longer than 175 feet that has more than 5,250 square feet			
of street-facing faça roughly 3,500 sf or or 20% of the front warehouse area, wh entry and showrood	t façade of the proposed building is approxi- ide area. The office area, which is most forwa 47% of the front façade area. The building er façade area, is recessed by about 4.5 feet beh nich is roughly 2,300 sf or 31% of the front fa m by 60 feet and the office area by 65 feet. Th nd office occupy a total of roughly 5,000 sf or is standard.	ard portion of the building, occupies htry and showroom, with about 1,500 sf hind the office area. The fabrication and hçade, is recessed behind the building he front building plane, comprised of the		

Table CC-4 Building Design						
	Addressing Streets Supporting Streets					
2. Primary Building	g Entrance					
General	<ul> <li>The following Development Standards are adjustable:</li> <li>Required Canopy: 10%</li> <li>Transparency: 20%</li> </ul>					
facing Addressing S	osed Primary Building Entrance is at the no treet SW Garden Acres Road. The entrance ns for canopy coverage (i.e., width and dep at adjustment.	area is designed to meet the required				
Accessible Entrance	The Primary Building Entrance shall be visible from, and accessible to, an Addressing Street (or a Supporting Street if there is no Addressing Street frontage). A continuous pedestrian pathway shall connect from the sidewalk of an Addressing Street to the Primary Building Entrance with a safe, direct and convenient path of travel that is free from hazards and provides a reasonably smooth and consistent surface consistent with the requirements of Americans with Disabilities Act (ADA). The Primary Building Entrance shall be 15 feet wide, minimum and 15 feet tall, minimum.					
primary building en second pathway froi	ous pedestrian pathway from the sidewalk trance is safe, direct and convenient with g n the Supporting Street also provides acces trance is 20.5 ft wide and 16 ft tall, exceedir	ood visibility for pedestrian safety. A ss to the primary building entrance. The				
Location	150 feet, maximum from right-of-way of an Addressing Street, see Figure CC-7.150 feet, maximum from right-of-way of a Supporting Street, if there is no Addressing Street Frontage, see Figure CC-7.					
-	ary Building Entrance, at the northwest bui an Addressing Street.	lding corner, is within 150 feet from SW				
Visibility	Direct line of sight from an Addressing Street to the Primary Building Entrance.					
<u>Response</u> : The prope frontage.	osed public entrance is visible from points a	along the SW Garden Acres Road				
Accessibility	Safe, direct, and convenient path from adjacent public sidewalk.					

Table CC-4 Building Design						
	Addressing Streets Supporting Streets					
<u>Response</u> : Proposed entrance.	paths provide direct connections from the	sidewalk to the primary building				
Required Canopy	Protect the Primary Building Entrance with a canopy with a minimum vertical clearance of 15 feet and an all-weather protection zone that is 8 feet deep, minimum and 15 feet wide, minimum.					
	py over the main entry doorways will cove e Primary Building Entrance with a canopy	-				
Transparency	Walls and doors of the Primary Building transparent.	Entrance shall be a minimum of 65%				
	cant's plans (Sheet A3.2) indicate glazing p )% of the wall area of 320 sf, exceeding the :					
Lighting	The interior and exterior of the Primary Building Entrance shall be illuminated to extend the visual connection between the sidewalk and the building interior from day to night. Pathway lighting connecting the Primary Building Entrance to the adjacent sidewalk on an Addressing Street shall be scaled to the needs of the pedestrian. Comply with Outdoor Lighting, Section 4.199					
illuminated with a v public sidewalk and wall mounted lighti commerce while min sky to protect natura	pplicant's narrative, the interior and exterior ariety of lighting types to provide visual co entry lobby. The lighting design includes l ng. The lighting design will promote night nimizing glare, light islands, and spotlighti al environments and habitat. The proposed requirements of Section 4.199; see Finding	r of the primary building entrance will be onnection between the entry plaza and collard lighting, pathway lighting, and time safety, security, enjoyment, and ng. The plan will also preserve dark night lighting plan is designed to comply with				
3. Overall Building	Massing					
General	<ul> <li>The following Development Standards are adjustable:</li> <li>Required Minimum Height: 10%</li> <li>Ground Floor Height: 10%</li> <li>Base, Body, and Top Dimensions: 10%</li> <li>Base Design: 10%</li> <li>Top Design: 10%</li> </ul>					
-	below, the proposed building elevations m e need for adjustments.	eet the requirements for Overall Building				

Development Review Board Panel 'A' Staff Report <u>Amended and Adopted April 10, 2023</u> DB22-0011 Precision Countertops

Table CC-4 Building Design				
	Addressing Streets	Supporting Streets		
Front Setback	30 feet, minimum, except as provided below	30 feet maximum		
feet on the north, 85	setbacks range from approximately 30 feet feet on the west and in excess of 800 feet fr excess of the 30 feet minimum requirement.	om the east property. All setbacks either		
Allowance of Primary Building Entrance	<ul> <li>Where the Primary Building Entrance is located on an Addressing Street it may extend into the required front yard setback by 15 feet maximum provided that:</li> <li>a. It has a two-story massing with a minimum height of 24 feet;</li> <li>b. The Parcel Frontage on the Addressing Street is limited to 100 feet;</li> <li>c. The building extension is 65% transparent, minimum;</li> <li>d. The entrance is protected with a weather-protecting canopy with a minimum vertical clearance of 15 feet; and</li> <li>The standards for site design and accessibility are met.</li> </ul>	Not applicable		
<u>Response</u> : This secti	on is not applicable as the building does no	ot extend into the front setback.		
Required Minimum Height	30 feet minimum.			
the manufacturing/	osed building height 30 feet to the office are abrication area, exceeding the 30-foot heig ea is 27 feet, which is within the allowed ad	nt minimum. Height to the parapet of the		
Ground Floor Height	The Ground Floor height shall measure 15 feet, minimum from finished floor to finished ceiling (or 17.5 feet from finished floor to any exposed structural member).			
<u>Response</u> : The prop	osed building meets or exceeds the ground	floor height standard of 15 feet.		

Table CC-4 Building Design						
Addressing Streets Supporting Streets						
Base, Body, and Top Dimensions	building. iii. The top of the building shall be 1 b. For Buildings between 30 feet and 5 sto i. The base shall be 30 inches, minin ii. The body shall be equal to or gre building. iii. The top of the building shall be 1 c. For Buildings greater than 6 stories in i. The base shall be 1 story, minimu	lower by adjustment): mum. ater than 75% of the overall height of the 8 inches, minimum. ories in height: mum; 2 stories, maximum. ater than 75% of the overall height of the 8 inches, minimum. height: um, 3 stories, maximum. ater than 75% of the overall height of the				
adjustment) to 30 fe of the gable) of the f development. With surfacing is provide the side façade facir ranges from 22.5 fee 83% of the overall b subparagraph b.iii., 5-foot-wide cap flas	osed building height varies from 27 feet at t et at the offices area and 36 feet to the roof p fabrication/warehouse area. Therefore, subp respect to subparagraph b.i., a 30-inch base ed at the base of the front façade on Address of the Supporting Street. With respect to sub et on the front façade to 24 feet on the north uilding height, meeting or exceeding the reo the entry/showroom has a top of metal cap hing top to the office area, and the sloped ro ent 9.5 feet wide, exceeding the minimum 1	beak (or roughly 31 feet to the mid-point aragraph b. is applicable to the of insulated metal panel with granistone ing Street SW Garden Acres Road and oparagraph b.ii., the body height, which side, calculates to approximately 75% to quired 75%. In compliance with flashing 24 inches wide, there is a similar oof along the north side of the building				
<ul> <li>Base Design</li> <li>The design of the building Base shall: <ul> <li>a. Use a material with a distinctive appearance, easily distinguished from the building Body expressed by a change in material, a change in texture, a change in color or finish;</li> <li>b. Create a change in surface position where the Base projects beyond the Body of the building by 1 -1/2 inches, minimum; and/ or</li> <li>c. Low Berm Landscape Standard, Section 4.176 (.02) E.</li> </ul> </li> </ul>						
distinctive color, ma	of insulated metal panel with granistone su aterial, and texture change consistent with s l surface creating a change in surface positic	ubparagraph a., and the base projects 1.5				

Development Review Board Panel 'A' Staff Report <u>Amended and Adopted April 10, 2023</u> DB22-0011 Precision Countertops

Table CC-4 Building Design					
	Addressing Streets Supporting Streets				
Top Design	<ul> <li>Building Tops define the skyline.</li> <li>The design of the Building Top shall:</li> <li>a. Use a material with a distinctive appearance, easily distinguished from the building Body expressed by a change in material, a change in texture, a change in color or finish; and/ or</li> <li>b. Create a change in surface position where the Top projects beyond, or recesses behind, the Body of the building by 1 -1/2 inches, minimum.</li> </ul>				
provides a change in flashing projects 2 in of the building, the r the sloped roof of th slopes away from th	cap flashing at the top of the entry/showron material and color from the walls, consistent inches from the wall surface, consistent with metal cap flashing wraps the corner of the e e fabrication/warehouse area projects from e wall surface toward the roof peak, provid and color, as well as surface position, consi	ent with subparagraph a., and the subparagraph b. On the north facing side entry/showroom area, while the eave of the building wall and the roof surface ling a distinctive appearance through			
Required Screening Screen roof-mounted equipment with architectural enclosures using the materials of Roof-mounted equipment of the building Body and/ or the building Top. No roof-mounted equipment shall be visible from an Addressing Street or Supporting Street.					
incorporates a series wholly within the st	in the applicant's narrative, the building ele of pitched roof assemblies and parapets, th ructure of the building and not visible from of approval ensures any rooftop mechanica s standard.	nus the roof-mounted equipment is n the adjacent Addressing or Supporting			

## Waysides

Waysides Purpose Subsection 4.134 (.12) A.

**B41.** The proposed wayside complies with the purpose of Industrial Waysides by providing a passive recreation destination that is visually accessible from SW Garden Acres Road, an Addressing Street. The design is inviting and provides attractive landscaping features and seating areas with well-placed lighting features. The materials proposed for the wayside are durable and allow for easy maintenance.

Waysides Applicability Subsection 4.134 (.12) B.

**B42.** The site is located within the Coffee Creek Master Plan area, therefore this section applies to the proposed development.

Table CC-5: Waysides				
Parcel Area	Required Wayside Area	Number of Waysides	Enhanced Transit Plaza ‡	
Greater than 8.0 acres, less than or equal to 13.0 acres	600 square feet, minimum	One	Not permitted	

Response: The net site area (less right-of-way) is 9.33 acres, therefore the provisions that apply to the site require a 600 square foot minimum wayside area. The proposed wayside is rectangular in design, measuring roughly 20 feet by 30 feet, providing 600 sf of passive recreation space. It is located at the front of the building on the south side of the pedestrian path between the primary building entrance and the east sidewalk of SW Garden Acres Road.

**‡** In the future when SMART serves Coffee Creek, Industrial Waysides may comply with the standards for Enhanced Transit Plazas. See Table CC-5 in Subsection 4.134 (.12) B. for sites greater than 13.0 acres in size.

Development Standards Applying to Waysides Subsection 4.134 (.12) C. 1.-2.

**B43.** The proposed wayside is exclusive of the required landscape screening and has at least one minimum dimension of 20 feet.

# Waysides – Criteria

Perimeter Landscaping Subsection 4.134 (.12) D. 1.

**B44.** The wayside is landscaped on the west, south, and east sides, with the north side opening onto the pedestrian pathway from the sidewalk in SW Garden Acres Road to the primary building entrance. Dense landscaping is provided on the north side of the pedestrian pathway to visually screen the parking area at the northwest corner of the site for users of the wayside. The plantings are designed to visually define and enclose the wayside, while not obscuring views of the wayside, thus allowing visual access into the wayside for safety.

Visibility Subsection 4.134 (.12) D. 2.

**B45.** The proposed wayside abuts Addressing Street SW Garden Acres Road and is visible and accessible from the frontage, consistent with this standard.

Accessible Pathway Subsection 4.134 (.12) D. 3.

**B46.** The pedestrian pathway on the north side that connects the wayside to the public sidewalk along SW Garden Acres Road is a concrete-paved walking surface 8 feet wide, exceeding the minimum width requirement of 5 feet for wayside access.

Accessible Surface Subsection 4.134 (.12) D. 4.

**B47.** The wayside provides an accessible surface between benches that is roughly 24.5 feet by 16.5 feet, or 400 sf, exceeding the minimum 100 sf area and 10 feet length dimensions.

Required Amenities Subsection 4.134 (.12) D. 5.

**B48.** The wayside is required to include one (1) linear foot of seating for each 40 sf of plaza; therefore, the 600-sf wayside in the current application requires 15 linear feet of seating. As shown in the plans, the wayside includes four (4) freestanding benches, each six (6) feet long, providing 24 linear feet of seating area, exceeding the requirement. The wayside is landscaped on three sides as required, and illumination is provided by bollards on the east and west sides. A waste/recycling receptacle is located near the northeast corner of the plaza.

Installation and Maintenance Subsection 4.134 (.12) D. 6.

**B49.** As required, per the applicant's narrative, the wayside will be installed and maintained at the owner's expense, and the landscaped areas of the property will be placed under a maintenance and repair schedule to keep the property organized and free from waste and unsanitary conditions.

Solar Access Subsection 4.134 (.12) D. 7.

**B50.** The applicant provided a sunlight study (Sheet LT3.0 in Exhibit B2) showing that the wayside will receive partial to full sun exposure from 10:00 am – 5:00 pm throughout the year, consistent with this standard.

Lighting Subsection 4.134 (.12) D. 8.

**B51.** Four (4) bollard lights are included in the wayside in close proximity to the benches on the east and west sides of the plaza to permit reasonable use, utility, security, and nighttime safety. As shown in the lighting cut sheets (Sheet LT2.0 in Exhibit B2), the 42-inch-tall bollards are L-shaped with downward facing lights on the underside of the light arm, and arranged and shielded so as not to shine into adjacent areas or cause any undue glare or reflection on adjoining streets or property.

Optional Amenities Subsection 4.134 (.12) E.

**B52.** No optional amenities, such as picnic tables, arbors, drinking fountains, works of art, bicycle repair stations, exercise stations, or pet waste stations are proposed as part of the wayside.

#### Signs

Signs – General Requirements Subsection 4.134 (.13) B.

**B53.** The proposed development contains one (1) wall-mounted sign on the front façade facing SW Garden Acres Road. No monument signs are proposed. Signage is addressed in the staff report in Request E.

#### **On-site Pedestrian Access and Circulation**

Conformance with Standards Section 4.154 (.01) B. 1.

**B54.** All of the on-site pedestrian access and circulation standards are being applied to the proposed development.

Continuous Pathway System Section 4.154 (.01) B. 1.

**B55.** A continuous pathway system will connect from the proposed public sidewalk improvements on SW Garden Acres Road with two (2) pedestrian paths to the primary building entrance: one from the SW Garden Acres Road sidewalk and a second from the Supporting Street sidewalk. Internal walkways connect to adjacent sidewalks and extend throughout the development site on all sides of the proposed building.

Safe, Direct, and Convenient Section 4.154 (.01) B. 2.

**B56.** The plans show the two (2) pedestrian connections from SW Garden Acres Road and the Supporting Street to the primary building entrance. The pathways are reasonably direct and convenient. Lighting is shown along the pathways ensuring safety for all users.

Free from Hazards/Smooth Surface Section 4.154 (.01) B. 2. a.

**B57.** The proposed pathways are planned to be free from hazards and will be a smooth hard surface.

Reasonably Direct Section 4.154 (.01) B. 2. b.

**B58.** Proposed pathways provide a direct connection to the primary building entrance and do not involve a significant amount of unnecessary out-of-direction travel.

Building Entrance Connectivity/Meets ADA Section 4.154 (.01) B. 2. c.

**B59.** Direct pathways connect the visitor parking area at northwest corner of the site and the sidewalks in SW Garden Acres Road and the Supporting Street to the primary building entrance and are consistent with ADA requirements.

Vehicle/Pathway Separation Section 4.154 (.01) B. 3.

**B60.** All pedestrian facilities, besides crosswalks, are raised to provide vertical separation or horizontally separated by landscaping.

Crosswalks Section 4.154 (.01) B. 4.

**B61.** Where pathways cross parking areas or drives contrasting material and striping is proposed to clearly mark the crosswalks.

Pathway Width and Surface Section 4.154 (.01) B. 5.

**B62.** All internal proposed pathways are constructed of concrete and have a minimum width of six (6) feet. As required by the Coffee Creek standards, a parcel pedestrian access width of eight (8) feet is provided on the primary building frontage from the sidewalk in SW Garden Acres Road and the sidewalk in the Supporting Street to the primary building entrance.

Pathway Signs Section 4.154 (.01) B. 6.

**B63.** No pathways needing directional signage are proposed.

## Parking Area Design Standards

Minimum and Maximum Parking Subsection 4.155 (.03) G.

**B64.** The proposed project requires a minimum of 62 parking spaces and, because the project contains one use without a parking maximum, there are no limits on maximum parking spaces. The applicant proposes 71 parking spaces, exceeding the minimum. The calculation of parking spaces is as follows:

Use and Parking Standard	Square Feet	Minimum Off- street Spaces Required	Maximum Off-street Spaces Allowed	Proposed Off-street Spaces	Minimum Bicycle Parking Spaces	Proposed Bicycle Parking Spaces
Manufacturing	15,600 sf	1.6 per	No limit		1.0 per	
(Fabrication)		1,000 = 25			10,000 sf	
					$(\min 6) = 6$	
Warehouse	39,800 sf	0.3 per	0.5 per		1.0 per	
		1,000 = 12	1,000 = 20		20,000 sf	
					$(\min 2) = 6$	
Retail/Showroom	3,000 sf	1.67 per	6.2 per		1.0 per	
		1,000 = 5	1,000 = 19		8,000 sf	
					(min 2) = 2	
Office	7,400 sf	2.7 per	4.1 per		1.0 per	
		1,000 = 20	1,000 = 30		5,000 sf	
					(min 2) = 2	
Total	65,800 sf	62	No limit	71	16	12

Other Parking Area Design Standards Subsections 4.155 (.02) and (.03)

**B65.** The applicable standards are met as follows:

Sta	andard	Met	Explanation
Sul	osection 4.155 (.02) General Standards		
В.	All spaces accessible and usable for	$\boxtimes$	Standard parking lot design
	parking		
I.	Parking lot screen of at least 6 feet	$\boxtimes$	Parking is not adjacent to a residential district
	adjacent to residential district.		
J.	Sturdy bumper guards or curbs of at		Parking area is surrounded by a six (6)-inch
	least 6 inches to prevent parked		curb
	vehicles crossing property line or	$\boxtimes$	
	interfering with screening or		
	sidewalks.		
К.	Surfaced with asphalt, concrete or	$\boxtimes$	Surfaced with asphalt
	other approved material.		_
	Drainage meeting City standards	X	Drainage is professionally designed and being
			reviewed to meet City standards
L.	Lighting will not shine into adjoining		Lighting is proposed to be fully shielded and
	structures or into the eyes of passers-	$\boxtimes$	subject to the City's Outdoor Lighting
	by.		Ordinance
N.	No more than 40% of parking		Eight (8) of 71 proposed parking spaces are
	compact spaces.	$\boxtimes$	compact, or 11%, are compact, which is less
			that the allowed maximum

Development Review Board Panel 'A' Staff Report Amended and Adopted April 10, 2023

Exhibit A1

O. Where vehicles overhand curb,	$\boxtimes$	All parking area planting areas are at least 7
planting areas at least 7 feet in depth.		feet in depth
Subsection 4.155 (.03) General Standards		
A. Access and maneuvering areas	$\boxtimes$	Access to the parking areas is adequate and
adequate.		maneuvering area is plentiful
A.1. Loading and delivery areas and		Applicant proposes employee parking at east
circulation separate from	$\boxtimes$	side of building. ADA and short-term parking
customer/employee parking and	Ø	is proposed along front (west side) of building
pedestrian areas.		away from loading and delivery areas.
Circulation patterns clearly marked.	$\boxtimes$	No markings needed to clarify circulation
A.2. To the greatest extent possible,		Vehicle and pedestrian traffic are clearly
vehicle and pedestrian traffic	$\boxtimes$	delineated and separated except for
separated.		crosswalks
C. Safe and Convenient Access, meet	$\boxtimes$	The proposed parking and access allow ADA
ADA and ODOT Standards.		and ODOT standards to be met
For parking areas with more than 10		The applicant proposes four (4) ADA parking
spaces, 1 ADA space for every 50	$\boxtimes$	spaces and 67 standard spaces, eight (8) of
spaces.		which are compact spaces
D. Where possible, parking areas	X	New parking area is part of a single
connect to adjacent sites.	Ø	development
Efficient on-site parking and		Proximity to destination and pedestrian
circulation	$\boxtimes$	connections, and adequate maneuvering area
		make circulation efficient

#### **Other Parking Standards and Policies and Procedures**

Parking Variances and Waivers Subsection 4.155 (.02) A. 1.-2.

B66. The applicant has not requested variances or waivers pursuant to this subsection.

Multiple Use Parking Calculations Subsection 4.155 (.02) D.

**B67.** The review considers all proposed uses including retail/showroom, office, manufacturing (fabrication), and warehousing for the purpose of parking calculations.

Shared Parking Subsection 4.155 (.02) E.

**B68.** The review only considers the proposed new use and no shared parking as described by this subsection is proposed.

Off-Site Parking Allowance Subsection 4.155 (.02) G.

**B69.** No off-site parking was used for calculating the parking spaces provided.

Non-Parking Use of Parking Areas Subsection 4.155 (.02) H.

**B70.** All parking areas are expected to be maintained and kept clear for parking unless a temporary use permit is granted or the Stage 2 Final Plan approval is revised. Particularly no container or other storage is permitted in the parking areas.

Parking for Uses Not Listed Subsection 4.155 (.02) M.

**B71.** The parking calculation is based on the listed uses of retail/showroom, office, manufacturing (fabrication), and warehousing.

On-Street Parking for Parking Calculations Subsection 4.155 (.03) F.

**B72.** The parking calculations do not include any on-street parking.

Electrical Vehicle Charging Stations Subsection 4.155 (.03) H.

**B73.** The applicant does not propose electrical charging stations; however, as required by Oregon Administrative Rules (OAR) 918-460-0200, the applicant has included electric vehicle charging infrastructure adjacent to parking spaces in parking areas on the west and east sides of the building.

Substituting Motorcycle Parking for Vehicle Parking Subsection 4.155 (.03) I.

**B74.** The applicant does not propose motorcycle parking.

# Parking Area Landscaping

Minimizing Visual Dominance of Parking Subsection 4.155 (.03) B.

**B75.** As described by the applicant and illustrated on Sheet L1.0 (Exhibit B2), the site's landscaping seeks to minimize the visual dominance of the parking and loading areas. Overall site landscaping of 55,509 square feet, or 26.9%, of the 206,217-square-foot site development area is provided, which exceeds the 15% landscaping standard. As indicated in the applicant's materials, the west parking area is roughly 5,936 square feet in area of which 1,569 square feet (26.4%) is landscaped. Approximately 3,054 square feet (18.8%) of the east parking area of 16,197 square feet is landscaped. Parking area landscaping has been counted as contributing to overall site landscaping, consistent with this provision. The

visual appearance of the parking and circulation areas is sufficiently minimized by the proposed landscaping.

10% Parking Area Landscape Requirement Subsection 4.155 (.03) B. 1.

**B76.** As stated above, the landscaping provided within the parking areas is 4,623 square feet, which is 20.9% of the 22,133 square feet of the site dedicated to parking area.

Landscape Screening of Parking Subsection 4.155 (.03) B. 1.

**B77.** Proposed landscaping will substantially shield the parking area from view from the public right-of-way.

Tree Planting Area Dimensions Subsection 4.155 (.03) B. 2.

**B78.** All tree planting areas meet or exceed the 8-foot minimum width and length.

Parking Area Tree Requirement Subsection 4.155 (.03) B. 2. and 2. a.

**B79.** For a parking lot with a total of 71 parking spaces, one (1) tree per eight (8) parking spaces is required for a total of 8.9 rounded to 9 total trees. Fifteen (15) trees are shown within the landscaped islands within the parking areas, which exceeds the requirement.

Parking Area Tree Clearance Subsection 4.155 (.03) B. 2. b.

**B80.** All trees planting in the parking area are varieties that could typically be maintained to provide a 7-foot clearance.

# **Bicycle Parking-General Provisions**

Determining Minimum Bicycle Parking Subsection 4.155 (.04) A. 1.

**B81.** As shown in the parking calculations table in Finding B64, above, the proposed building will include retail/showroom, office, manufacturing (fabrication), and warehousing uses. Table 5 indicates that retail/showroom uses require one (1) bicycle space per 8,000 square feet with a minimum of two (2) spaces, office uses required one (1) bicycle space per 5,000 square feet with a minimum of two (2) spaces, manufacturing (fabrication) uses require one (1) bicycle space per 10,000 square feet with a minimum of six (6) spaces, and warehousing uses require one (1) bicycle space per 20,000 square feet with a minimum of six (6) spaces. Based on the proportion of these uses within the proposed building, 16 bicycle parking spaces are required, of which 50% or eight (8) spaces must be long-term, secure spaces. The applicant proposes six (6) short-term bicycle parking spaces south of the primary building

entrance and seven (7) long-term spaces inside the north wall adjacent to one of the access doors to the warehouse portion of the building (see Sheet A1.1 in Exhibit B2) for a total of 13 spaces, which is three (3) fewer than the required 16. A condition of approval will ensure the requirement is met.

Bicycle Parking for Multiple Uses Subsection 4.155 (.04) A. 3.

**B82.** As noted in Finding B81, the required bicycle parking is the sum of the requirements for all uses on site. Based on this, a total of 16 spaces is required and 13 spaces are provided. A condition of approval will ensure the requirement is met.

Bicycle Parking Waivers Subsection 4.155 (.04) A. 4.

**B83.** The applicant proposes no waivers to bicycle parking.

## Bicycle Parking Standards

Bicycle Parking Space Dimensions Subsection 4.155 (.04) B. 1.

**B84.** The bicycle parking details (see Sheet A1.3 in Exhibit B2) demonstrate that short-term spaces comply with the two (2) foot by six (6) foot spacing dimension for short-term parking. However, a detail is not provided for the long-term parking racks inside the building. Therefore, a condition of approval ensures the long-term bicycle parking spaces provide the appropriate spacing.

Access to Bicycle Parking Spaces Subsection 4.155 (.04) B. 1.

**B85.** All short-term bicycle parking spaces provide adequate space to be accessible without moving another bicycle. A detail is not provided for long-term spaces; therefore, a condition of approval ensures these spaces provide adequate accessible space.

Bicycle Maneuvering Area Subsection 4.155 (.04) B. 2.

**B86.** An aisle at least five (5) feet wide is shown behind the required short-term bicycle parking to allow room for bicycle maneuvering. Long-term bicycle parking spaces are located on the north wall of the open warehouse area and, therefore, provide adequate space for maneuvering.

Spacing of Bicycle Racks Subsection 4.155 (.04) B. 3. **B87.** Both short-term and long-term bicycle parking, as shown on the site plan (Sheet A1.1 in Exhibit B2), provide enough space between the racks and any obstructions to use the space property.

Bicycle Racks and Lockers Anchoring Subsection 4.155 (.04) B. 4.

**B88.** The bicycle parking details (see Sheet A1.3 in Exhibit B2) demonstrate that short-term spaces will be securely anchored. However, a detail is not provided for the long-term parking racks inside the building. Therefore, a condition of approval ensures the long-term bicycle parking racks are securely anchored.

Bicycle Parking Location Subsection 4.155 (.04) B. 5.

**B89.** As shown on the site plan (Sheet A1.1 in Exhibit B2), the short-term bicycle parking is located within 30 feet of the main building entrance, and long-term parking is provided inside the building in a location that is easily accessible for bicyclists.

## Long-term Bicycle Parking

Required Long-term Bicycle Parking Subsection 4.155 (.04) C. 1. and 2.

**B90.** As the proposed building includes retail/showroom and office uses and requires six (6) or more bicycle parking spaces, 50% of the required spaces must be provided in a weather-protected, secure place for employees. As discussed in Finding B81, the applicant proposes seven (7) long-term bicycle parking spaces inside the north wall of the warehousing portion of the building. As 16 bicycle parking spaces are required, at least eight (8) must be provided as long-term spaces; therefore, at least one (1) additional long-term space must be provided. A condition of approval ensures this requirement is met.

## Minimum Off-Street Loading Requirements

Determining Required Loading Berths Subsection 4.155 (.05) A. 1.-2.

**B91.** The proposed development is an industrial development with 65,800 square feet of floor area, therefore, a minimum of two (2) loading berths is required. The applicant proposes at least two (2) loading berths at the back (east side) of the building, exceeding the standard.

Loading Berth Dimensions Subsection 4.155 (.05) A. 3.

**B92.** As shown in the applicant's plan set, no loading berths are proposed on the front façade of the building facing SW Garden Acres Road. All proposed loading berths, as well as roll-up delivery doors, are located at the back (east side) of the building. As shown in the table below from the applicant's narrative and demonstrated in Sheets A2.1 and A3.1 (Exhibit

Proposed Loading Berths						
Loading area	Size (Length, width, height)	Meets Standards				
2	16x40x16'	Yes				
3	12x53x14'	Yes				
1	9x40x10'	No				

B2), at least two (2) of the loading berths meet the minimum dimensional standards of 12 feet wide by 35 feet long with a height clearance of 14 feet.

Existing Loading Berths Subsection 4.155 (.05) A. 4.

**B93.** There are no existing uses or loading berths on the subject property.

Use of Off-Street Parking Areas for Loading Subsection 4.155 (.05) A. 5.

B94. Off-street parking areas are not proposed to be used for loading and unloading operations.

Exception for On-Street Loading Subsection 4.155 (.05) B.

**B95.** No loading area adjacent to or within a street right-of-way is proposed.

#### Access, Ingress, and Egress

Access at Defined Points Subsection 4.167 (.01)

**B96.** As illustrated on the applicant's plans, the site will initially take access from the existing driveway on SW Garden Acres Road at the northwest corner of the site, which connects to two (2) driveways from the Supporting Street at the northwest and northeast parts of the site. When the property to the north develops and the Supporting Street is fully constructed, the driveway on SW Garden Acres Road will be closed and access limited to the two (2) driveways from the Supporting Street (see Sheets A1.1 and A1.2 in Exhibit B2). All driveways are at defined access points approved by the City.

Health, Safety, and Welfare Subsection 4.167 (.01)

**B97.** By virtue of meeting applicable standards of Chapter 4, as well as being required to meet Public Works Standards, the access points will be consistent with the public's health, safety and general welfare.

Approval of Access Points Subsection 4.167 (.01)

B98. The Engineering Division is reviewing and approving all points of access to public streets.

## **Other Development Standards**

Double-Frontage Lots Section 4.169

**B99.** The site is not a double-frontage lot, no homeowners association is appropriate for this industrial property, and the applicant intends to comply with all applicable landscaping and maintenance regulations.

## Natural Features and Other Resources

Section 4.171

**B100.** The subject property is not located in a regulated flood hazard area. It is generally flat, sloping gently from the west and east toward the center of the site by approximately six (6) feet in elevation. Removal of on-site trees will not result in unstable slopes or other erosive impacts. Tree removal is being limited to the extent possible and trees in the southeastern part of the site, which will not be developed with the current application, are being retained. No hillsides, power line easements, or other resources needing protection exist on the site.

# Public Safety and Crime Prevention

Design for Public Safety Subsection 4.175 (.01)

**B101.** The proposed site plan is designed to provide visibility of active use parts of the building from points in SW Garden Acres Road and the Supporting Street right-of-ways. This facilitates surveillance by law enforcement, and also enables citizens passing by on the public streets to observe activity within the site. Security fencing around the loading dock area on the east side of the building and lighting throughout the site, including in parking/circulation areas and along pedestrian pathways, contribute to safety during hours of darkness.

Addressing and Directional Signing Subsection 4.175 (.02)

B102. Addressing will be as required by Tualatin Valley Fire and Rescue.

Surveillance and Access Subsection 4.175 (.03)

**B103.** As discussed in Finding B101, the proposed site plan is designed to facilitate surveillance and access. Further, by locating the loading and docking area where it can be surveilled from the Supporting Street, and proposing a wrought iron fence that is visually permeable,

the design facilitates routine surveillance by police without requiring them to enter and circulate within the secure area of the site. Parking areas, located on the west and east sides of the building, can be observed from points along SW Garden Acres Road and the Supporting Street, and all parts of the site are easily accessible from both right-of-ways.

Lighting to Discourage Crime Subsection 4.175 (.04)

**B104.** Lighting has been designed in accordance with the City's outdoor lighting standards, which will provide sufficient lighting to discourage crime.

# Landscaping Standards

Landscaping Standards Purpose Subsection 4.176 (.01)

**B105.** In complying with the various landscape standards in Section 4.176, the applicant has demonstrated the Stage 2 Final Plan is in compliance with the landscape purpose statement.

Landscape Code Compliance Subsection 4.176 (.02) B.

**B106.** No waivers or variances to landscape standards have been requested. Thus all landscaping and screening must comply with standards of this section.

Intent and Required Materials Subsections 4.176 (.02) C. through I.

- **B107.** As shown on Sheet L1.0 (Exhibit B2), landscape areas are located on all sides of the proposed building. The project's landscape plan meets or exceeds the General Landscaping standard along SW Garden Acres Road, and provides a range of Low Screen to High Screen landscaping along this Addressing Street and the Supporting Street on the north side of the property to screen parking and loading areas. Required materials will be provided as follows.
  - Area Description: Along all sides of the subject property
  - Landscaping Standard: General, Low Screen, High Screen (west, central east)
  - **Comments on Intent:** Screens development from adjoining sites and Addressing Street right-of-way
  - **Required Materials:** General Standard: shrubs, trees every 30 feet or one tree per 800 square feet of area. Low Screen: three-foot hedge 95% opaque year round, trees every 30 feet or as required to provide canopy over landscape area. High Screen: six-foot hedge 95% opaque year round, trees every 30 feet or as required to provide canopy over landscape area.
  - **Materials Provided:** Tree and understory plantings. Predominant new tree species include maple (along SW Garden Acres Road), Alaskan cedar, dogwood (as street trees on the Supporting Street), tupelo (in west parking area, along loading

area and parking on Supporting Street), cherry, and Zelkova (in east parking area). No trees are proposed along the south property boundary along the south side of the building as numerous mature off-site trees, including Ponderosa pine, Douglasfir, grand fir, madrone, and giant sequoia, which will be retained, reduce the likelihood that newly planted trees will grow or thrive in the understory of these trees. Shrubs include a variety of species such as abelio, rockrose, myrtle, nandina, pieris, spirea, yew, and viburnum. Groundcover includes reed and maiden grass kinnick, lily turf, honeysuckle, Oregon grape, and amber rose. A condition of approval ensures specific code requirements are met.

Landscape Area and Locations Subsection 4.176 (.03)

**B108.** Landscaping is proposed in more than three (3) distinct areas within the site, including the wayside area, surrounding the parking lot and circulation areas, along the SW Garden Acres and Supporting Street right-of-ways, and perimeter landscaping on the south side of the building. Overall site landscaping of 55,509 square feet, or 26.9%, of the 206,217-square-foot site development area is provided, which exceeds the 15% landscaping standard.

Buffering and Screening Subsection 4.176 (.04)

**B109.** The subject property's location in the Coffee Creek Industrial Area, with industrially-zoned neighboring properties, does not require buffering and screening to protect adjacent sensitive uses. The building's parapet-roof design provides screening of rooftop mechanical equipment from view from adjacent streets or properties and the site plan does not include any outdoor storage areas. To secure the loading area on the east side of the building, an 8-foot-high wrought iron fence and access-control gates is proposed (see details on Sheet A1.3 in Exhibit B2). As described in Findings B40 and B105, the applicant has prepared landscaping plans that comply with or exceed the General Landscape standard along SW Garden Acres Road and the Supporting Street.

Landscape Plans Subsection 4.176 (.09)

**B110.** Sufficient information has been provided regarding landscaping and a condition of approval ensures final construction landscape plans meet the City's objective landscape standards.

## Mixed Solid Waste and Recyclables Storage

DRB Review of Adequate Storage Area, Minimum Storage Area Subsections 4.179 (.01)

**B111.** As described by the applicant, the proposed development has 65,800 square feet of gross floor area (GFA), of which warehouse/manufacturing is the primary use. Other uses include

office and retail/showroom, but these uses do not make up 20% of the overall building square footage. Therefore, the project requires at least 405 square feet of solid waste/recyclables storage area (10 square feet plus 65,800/1,000 x 6 square feet = 404.8 square feet). The proposed storage area is at the back of the building as shown on the site plan (Sheets A1.0-A1.1 and G3.0 in Exhibit B2), contained within a covered area located on the east side of the building.

Review by Franchise Garbage Hauler Subsection 4.179 (.07).

**B112.** The applicant's Exhibit B1 includes a letter from Republic Services indicating coordination with the franchised hauler, and that the proposed storage area and site plan meets Republic Services requirements.

## Other Development Standards

Access Drives and Travel Lanes Subsection 4.177 (.01) E.

**B113.** These criteria are satisfied or will be satisfied by conditions of approval:

- All access drives are designed to provide a clear travel lane, free from obstructions.
- All travel lanes will be asphalt. A condition of approval will ensure they are capable of carrying a 23-ton load.
- Emergency access lanes are improved to a minimum of 12 feet and the development design has been reviewed and approved by Tualatin Valley Fire and Rescue (Sheet FS1.0 in Exhibit B2).

Outdoor Lighting Sections 4.199.20 through 4.199.60

**B114.** The proposal is required to meet the Outdoor Lighting Standards. See Findings C45 through C53.

Underground Installation Sections 4.300-4.320

**B115.** Utilities will be installed underground.

# Request C: Site Design Review (SDR22-0007)

As described in the Findings below, the request meets the applicable criteria or will by conditions of approval.

#### Site Design Review

Excessive Uniformity, Inappropriateness Design Subsection 4.400 (.01) and Subsection 4.421 (.03)

- **C1.** Staff summarizes the compliance with this subsection as follows:
  - **Excessive Uniformity:** The proposed development is unique to the particular development context and does not create excessive uniformity.
  - **Inappropriate or Poor Design of the Exterior Appearance of Structures:** The proposed corporate headquarters/fabrication facility is attractively designed with emphasis on the office and retail/showroom areas at the front of the building and provides color and material changes to add interest to all visible sides of the building.
  - **Inappropriate or Poor Design of Signs**: One (1) building sign is proposed. The sign is designed to visually fit in with the building architecture and appropriately sized.
  - Lack of Proper Attention to Site Development: The appropriate professional services have been used to design the site, demonstrating appropriate attention being given to site development.
  - Lack of Proper Attention to Landscaping: Landscaping is provided exceeding the area requirements, has been professionally designed by a landscape architect, and includes a variety of plant materials, all demonstrating appropriate attention being given to landscaping.

# **Objectives of Site Design Review**

Proper Functioning of the Site Subsection 4.400 (.02) A. and Subsection 4.421 (.03)

**C2.** The applicant does not propose any functional site changes affecting proper function of the site as part of this application.

High Quality Visual Environment Subsection 4.400 (.02) A. and Subsection 4.421 (.03)

**C3.** A professionally designed building, landscaping, and a professional, site-specific layout supports a high-quality visual environment.

Encourage Originality, Flexibility, and Innovation Subsection 4.400 (.02) B. and Subsection 4.421 (.03)

**C4.** The applicant proposes a corporate headquarters/fabrication facility that contains office and retail/showroom on the front façade (west side of the building). This adds significantly more visual interest and originality than a typical industrial development, thus providing a flexible and innovative design.

Discourage Inharmonious Development Subsection 4.400 (.02) C. and Subsection 4.421 (.03)

**C5.** The project is the fourth development within the Coffee Creek Industrial Area to be reviewed under the Coffee Creek Industrial Design Overlay District and Pattern Book. This project will continue the positive design precedent set by the Coffee Creek Logistics Center

and Black Creek Group Industrial developments in the area to encourage future harmonious industrial development.

Proper Relationships with Site and Surroundings Subsection 4.400 (.02) D. and Subsection 4.421 (.03)

**C6.** The applicant's proposed building and site improvements have been designed with thoughtful consideration of their relationship with the environment. As described by the applicant and shown on the site plan (Sheets A1.0-A1.1 in Exhibit B2), the building is located at the northwest corner of the site, close to the intersection of SW Garden Acres Road and future Supporting Street. This is the most urbanized area of the site, where, according to the Coffee Creek DOD Connectivity Plan, an Addressing Street intersects with a Supporting Street. The rest of the site, including the entire eastern half, is allowed to remain in its undeveloped state. The building is set back from SW Garden Acres Road to provide space for the large LIDA planters that will treat the site's stormwater. The site does not contain any steep slopes or other significant wildlife habitat areas. The lot to the south is wholly undeveloped at this time. To buffer that lot from the proposed development, the majority of the site activity, including access, the building main entrance, loading and most of the parking, are oriented as far north as possible on the subject site.

Attention to Exterior Appearances Subsection 4.400 (.02) D. and Subsection 4.421 (.03)

**C7.** The applicant used appropriate professional services to design the exterior of the building. See also Finding B40 for Coffee Creek standards relating to building design.

Protect and Enhance City's Appeal Subsection 4.400 (.02) E. and Subsection 4.421 (.03)

**C8.** The proposal adds future jobs to the City and enhances the appeal of SW Garden Acres Road by providing a high quality industrial development in the Coffee Creek Industrial Area.

Stabilize Property Values/Prevent Blight Subsection 4.400 (.02) F. and Subsection 4.421 (.03)

**C9.** The site is located on SW Garden Acres Road, and adding services and amenities with a quality design add value to the Coffee Creek Industrial Area properties and prevent blight.

Adequate Public Facilities Subsection 4.400 (.02) G. and Subsection 4.421 (.03)

**C10.** Adequate public facilities will be provided as part of development.

Pleasing Environments and Behavior Subsection 4.400 (.02) H. and Subsection 4.421 (.03) **C11.** Adding a new industrial development to the Coffee Creek Industrial Area with a quality design and wayside area will provide a pleasing environment and much needed pedestrian amenities.

Civic Pride and Community Spirit Subsection 4.400 (.02) I. and Subsection 4.421 (.03)

**C12.** Adding a new development with a high quality design and creating additional jobs in the community will enhance SW Garden Acres Road and contribute to civic pride and community spirit.

Favorable Environment for Residents Subsection 4.400 (.02) J. and Subsection 4.421 (.03)

**C13.** Adding a new industrial development with a quality design will create jobs, improve the Coffee Creek Industrial Area, and provide a favorable environment to residents and potential employees.

#### Jurisdiction and Power of the DRB for Site Design Review

Development Must Follow DRB Approved Plans Section 4.420

**C14.** A condition of approval ensures construction, site development, and landscaping are carried out in substantial accord with the Development Review Board approved plans, drawings, sketches, and other documents.

## **Design Standards**

Harmony of Proposed Buildings to Environment Subsection 4.421 (.01) B.

**C15.** The proposed site design preserves off-site trees along the south property boundary and at the southeast corner of the project site, integrating to the extent possible with existing tree groves, and provides additional landscaping features that harmonize with the surrounding natural environment. See also Finding C6.

Advertising Features Do Not Detract Subsection 4.421 (.01) F.

**C16.** No advertising features are proposed as part of the development. The building sign is sized and located appropriately to not detract from the design of the proposed structure and existing development on surrounding properties. See also Request E.

Design Standards Apply to All Buildings, Structures, Signs, and Features Subsection 4.421 (.02)

**C17.** The project does not include any accessory structures on site.

Conditions of Approval to Ensure Proper and Efficient Function Subsection 4.421 (.05)

**C18.** Staff does not recommend any additional conditions of approval to ensure the proper and efficient functioning of the development.

Color or Materials Requirements Subsection 4.421 (.06)

**C19.** As described by the applicant and illustrated in their materials and renderings (Sheets G2.0 through G2.2, and A3.1-3.2 in Exhibit B2), the proposed development presents an alternative approach to industrial building design, utilizing an architectural palette of materials that provides a more approachable, enjoyable aesthetic experience than what is typically seen in nearby industrial spaces. The project will incorporate wood accent siding, and accent slats over glazing elements. The exterior components of the project are shown in four different colors that blend with the natural landscape: Cool Dark Bronze (roof, lobby area walls, wall accent panels), Cool Zinc Gray (office area walls, walls at manufacturing and storage area), Teton Gray (wall base), and Dark Bronze (door and window frames, canopies, parapet cap, flashing). The colors and materials chosen are appropriate for the development. Staff does not recommend any additional requirements or conditions related to colors and materials.

## Standards for Mixed Solid Waste and Recycling Areas

Mixed Solid Waste and Recycling Areas Colocation Subsection 4.430 (.02) A.

**C20.** The proposal provides the required storage area for solid waste and recyclables located at the back (east side) of the proposed building in the loading/receiving area.

Exterior vs Interior Storage, Fire Code, Number of Locations Subsections 4.430 (.02) C.-F.

**C21.** The applicant proposes a single location on the east side of the building. The area is appropriately screened. Review of the Building Permit will ensure that the building and fire code standards are met.

Collection Vehicle Access, Not Obstruct Traffic or Pedestrians Subsections 4.430 (.02) G.

**C22.** The letter from Republic Services, included in the applicant's materials in Exhibit B1, indicates the location and arrangement is accessible to collection vehicles. The location of the storage area does not impede sidewalks, parking area aisles, or public street right-ofway.

Dimensions Adequate to Accommodate Planned Containers Subsections 4.430 (.03) A. **C23.** Pursuant to the letter from Republic Services, the dimensions are adequate to accommodate the planned containers.

6-Foot Screen, 10-Foot Wide Gate Subsections 4.430 (.03) C.

**C24.** The solid waste and recyclables storage area is screened by a wall and landscaping in the loading area on the east side of the building and exceeds the minimum standards (Sheet G3.0 in Exhibit B2).

#### Site Design Review Submission Requirements

Submission Requirements Section 4.440

**C25.** The applicant submitted a site plan drawn to scale, digital renderings and physical materials illustrating proposed finishes and paint colors.

## Time Limit on Site Design Review Approvals

Void after 2 Years Section 4.442

**C26.** The applicant plans to develop the proposed project within two (2) years and understands that the approval will expire after two (2) years unless the City grants an extension.

## Installation of Landscaping

Landscape Installation or Bonding Subsection 4.450 (.01)

**C27.** A condition of approval will assure installation or appropriate security equal to one hundred and ten percent (110%) of the cost of the landscaping as determined by the Planning Director is filed with the City assuring such installation within six (6) months of occupancy.

Approved Landscape Plan Subsection 4.450 (.02)

**C28.** A condition of approval will ensure that substitution of plant materials, irrigation systems, or other aspects of an approved landscape plan will not be made without official action of the Planning Director or DRB and provide ongoing assurance the criterion is met.

Landscape Maintenance and Watering Subsection 4.450 (.03)

**C29.** A condition of approval will ensure landscaping is continually maintained in accordance with this subsection.

Modifications of Landscaping Subsection 4.450 (.04)

**C30.** A condition of approval will provide ongoing assurance that this criterion is met by preventing modification or removal of landscaping without appropriate City review.

#### Natural Features and Other Resources

Protection Section 4.171

**C31.** The proposed design of the site provides for protection of natural features and other resources consistent with the proposed Stage 2 Final Plan for the site, as well as the purpose and objectives of Site Design Review.

#### Landscaping

Landscape Standards Code Compliance Subsection 4.176 (.02) B.

**C32.** No waivers or variances to landscape standards have been requested. Thus all landscaping and screening must comply with the standards of this section.

Intent and Required Materials Subsections 4.176 (.02) C. through I.

**C33.** The minimum or higher standard has been applied throughout different landscape areas of the site and landscape materials are proposed to meet each standard in the different areas. Site Design Review is being reviewed concurrently with the Stage 2 Final Plan, which includes a thorough analysis of the functional application of the landscaping standards.

Landscape Area and Locations Subsection 4.176 (.03)

**C34.** As indicated in the applicant's narrative and plan set, overall site landscaping of 55,509 square feet, or 26.9%, of the 206,217-square-foot site development area is provided, which exceeds the 15% landscaping standard. In addition, the landscaping provided within the parking areas is 4,623 square feet, which is 20.9% of the 22,133 square feet of the site dedicated to parking area.

Buffering and Screening Subsection 4.176 (.04)

**C35.** Consistent with the proposed Stage 2 Final Plan, adequate screening is proposed.

Shrubs and Groundcover Materials Subsection 4.176 (.06) A.

**C36.** All of the proposed shrubs on the applicant's Landscape Plans (Sheet L1.0 in Exhibit B2) meet the required two (2)-gallon minimum. A condition of approval will ensure that the detailed requirements of this subsection are met.

Plant Materials-Trees Subsection 4.176 (.06) B.

**C37.** Not all trees in the applicant's landscape plan (Sheet L1.0) are proposed to be two (2)-inch caliper (deciduous); therefore, a condition of approval will ensure the requirement is met. Conifers as proposed to be eight (8) feet in height, exceeding the six (6)-foot requirement of this subsection. A condition of approval will require all trees to be balled and burlapped (B&B), well-branched and typical of their type as described in current American Association of Nurserymen (AAN) Standards.

Plant Materials-Buildings Larger than 24 Feet in Height or Greater than 50,000 Square Feet in Footprint Area

Subsection 4.176 (.06) C.

**C38.** The proposed building, as shown on Sheets A3.1-A3.2 (Exhibit B2), is 36 feet tall to the roof peak of the warehouse/fabrication area and exceeds 50,000 square feet in footprint area, which meets the threshold for requiring larger or more mature plant materials as defined by this subsection. However, the design provides architectural interest by using a variety of materials in landscape areas surrounding the building. In addition, the applicant's plans propose to include numerous trees in the parking areas and around the site perimeter that soften views of the building from surrounding areas. It is staff's professional opinion that larger or more mature plant materials are not needed to achieve the intent of this subsection.

Types of Plant Species Subsection 4.176 (.06) E.

**C39.** The applicant has provided sufficient information in their landscape plans showing the proposed landscape design meets the standards of this subsection.

Tree Credit Subsection 4.176 (.06) F.

**C40.** The proposed number of trees in the landscape plans exceeds the minimum landscaping requirements and the applicant has not applied eligible tree credits.

**Exceeding Plant Standards** Subsection 4.176 (.06) G.

C41. The selected landscape materials do not violate any height or vision clearance requirements.

Landscape Installation and Maintenance Subsection 4.176 (.07)

**C42.** Conditions of approval ensure that installation and maintenance standards are or will be met including that plant materials be installed to current industry standards and properly staked to ensure survival, and that plants that die are required to be replaced in kind, within one (1) growing season, unless appropriate substitute species are approved by the City. Notes on the applicant's Sheet L1.0 (Exhibit B2) provide for an irrigation system.

Landscape Plans Subsection 4.176 (.09)

C43. The applicant's submitted plans provide the required information.

Completion of Landscaping Subsection 4.176 (.10)

C44. The applicant has not requested to defer installation of plant materials.

#### **Outdoor Lighting**

Applicability Sections 4.199.20 and 4.199.60

**C45.** An exterior lighting system is being installed for the proposed new development. The Outdoor Lighting standards thus apply.

Outdoor Lighting Zones Section 4.199.30

**C46.** The project site is within LZ 2 and the proposed outdoor lighting systems will be reviewed under the standards of this lighting zone.

Optional Lighting Compliance Methods Subsection 4.199.40 (.01) A.

C47. The applicant has elected to comply with the Prescriptive Option.

Wattage and Shielding Subsection 4.199.40 (.01) B. 1.

**C48.** Based on the applicant's submitted materials, all proposed lighting is below the maximum wattage. A condition of approval will ensure that the requirements of the Outdoor Lighting Ordinance are met at the time of building permit issuance.

Table 7: Maximum Wattage And Required Shielding					
Lighting Fully Shielded Partly Unshielded Zone Shielded Shielded					

Development Review Board Panel 'A' Staff Report <u>Amended and Adopted April 10, 2023</u> DB22 0011 Brazisian Completions

LZ 2	100	35	39	Low voltage landscape lighting 50 watts or less
------	-----	----	----	---

Compliance with Oregon Energy Efficiency Specialty Code Subsection 4.199.40 (.01) B. 2.

C49. The applicant is complying with the Oregon Energy Efficiency Specialty Code.

Mounting Height Subsection 4.199.40 (.01) B. 3.

**C50.** All exterior mounted lighting on the building is less than 40 feet high as shown on Sheets LT1.0 and LT1.2 in Exhibit B2. Pole-mounted fixtures are at 30 feet above grade and wall-mounted fixtures are at 14 feet above the building's finish floor elevation (FFE) to maintain a consistent level on all sides of the building. The maximum pole or mounting height complies with Table 8. A condition of approval will ensure the requirements of the Outdoor Lighting Ordinance are met at the time of building permit issuance.

	Table 8: Maximum Lightin	g Mounting Height In Feet		
Lighting Zone	Lighting for private drives, driveways, parking, bus stops and other transit facilities	Lighting for walkways, All oth bikeways, plazas and other pedestrian areas		
LZ 2	40	18	8	

Luminaire Setback Subsection 4.199.40 (.01) B. 4.

**C51.** The subject property is bordered by the same base zoning and the same lighting zone on all sides. Staff understands the three (3) times mounting height setback to only apply where the property abuts a lower lighting district. A condition of approval will ensure the requirements of the Outdoor Lighting Ordinance are met at the time of building permit issuance.

Lighting Curfew Subsection 4.199.40 (.02) D.

**C52.** As stated by the applicant, the proposed development will comply with the curfew requirements to either initiate operation at dusk and extinguish lighting one (1) hour after close or at the curfew time of 10:00 pm specified in Table 10; or reduce lighting intensity one (1) hour after close or at the curfew time to not more than 50% of the requirements set forth in the OEESC unless waived by the DRB; and to extinguish or reduce lighting on holidays as required except for Building Code lighting, lighting of pedestrian ramps, steps, and stairs, or due to special circumstances requiring the business to operate continuously or periodically after curfew.

Standards and Submittal Requirements Sections 4.199.40 and 4.199.50

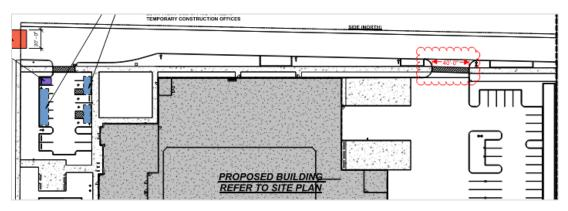
**C53.** All required materials have been submitted.

# Request D: Waiver (WAIV22-0003)

#### Waiver: Parcel Driveway Width on Supporting Street

Waiver of Typical Development Standards Subsections 4.134 (.08) and 4.118 (.03) A.

**D1.** The applicant requests to waive the parcel driveway width standards from the Coffee Creek Design Overlay District for the east site access from the Supporting Street. This driveway is proposed to be 40 feet wide to accommodate truck turning movements into the site from the Supporting Street. This requires a waiver from Subsection 4.134 (.11) Table CC-3 1. Parcel Access/Parcel Driveway Width/Supporting Streets, which allows a driveway width of 24 feet maximum or compliance with the Supporting Street standards. The applicant states the rationale for requesting this waiver as follows: the 40-foot-wide driveway is necessary to accommodate truck operations for turning requirements, movement, circulation, and safety considerations. This is the only waiver requested by the applicant to the Coffee Creek Design Overlay District standards.



Purpose and Objectives of Planned Development Regulations Subsection 4.140 (.01) B.

**D2.** Pursuant to Subsection 4.118 (.03) A., waivers must implement or better implement the purpose and objectives listed in this subsection. The project is designed to conform to the Regulating Plan with Addressing Street SW Garden Acres Road on the west and a Supporting Street on the north property boundary. As the Coffee Creek Design Overlay District standards do not allow driveways on Addressing Streets, the site must take access from the Supporting Street. To accommodate truck traffic and turning movements at the east driveway, it must be wider than the allowed 24-foot maximum. A narrower driveway would constrain truck turning movements leading to congestion in the Supporting Street from wide turns and/or queuing as trucks wait to enter the driveway. A wider driveway

allows the site to achieve its function efficiently, practically, and safely for its intended industrial use. Therefore, the applicant specifically requests this waiver to allow flexibility in the design that responds to site-specific features and conditions of the project site.

# Request E: Class 3 Sign Permit (SIGN22-0011)

As described in the Findings below, the request meets the applicable criteria or will by conditions of approval.

#### Sign Review and Submission

Class 2 Sign Permits Reviewed by DRB Subsection 4.031 (.01) M. and Subsection 4.156.02 (.03)

**E1.** The application qualifies as a Class 3 Sign Permit subject to Development Review Board review.

What Requires Class 3 Sign Permit Review Subsection 4.156.02 (.06)

**E2.** The request involves a single tenant in a development subject to Site Design Review by the Development Review Board, thus a Class 3 Sign Permit is required.

Signs Exempt from Sign Permit Requirements Subsection 4.156.05 (.01) C.

**E3.** Flags displayed from permanently-located freestanding or wall-mounted flag poles that are designed to allow raising and lowering of flags are exempt from permit requirements of the Code and do not require sign permit. One (1) site may have up to two (2) exempt flags and no exempt flag may be more than 30 feet in height. The applicant proposes two (2) flag poles near the building entrance on the west elevation at a height of 20 feet, which meets the standard.

Class 3 Sign Permit Submission Requirements Subsection 4.156.02 (.06) A.

**E4.** As indicated in the table below the applicant has satisfied the submission for Class 3 sign permits, which includes the submission requirements for Class 2 sign permits:

Requirement	Submitted	Waiver Granted		Condition of Approval	Not Applicable	Additional Findings/Notes
		Info Already Available to City	Info Not Necessary for Review			
Completed Application Form						
Sign Drawings or Descriptions						
Documentation of Tenant Spaces Used in Calculating Max. Sign Area						
Drawings of Sign Placement	$\bowtie$					
Project Narrative						
Information on Any Requested Waivers or Variances						

## **Class 3 Sign Permit and Waiver Review Criteria**

Class 2 Sign Permit Review Criteria: Generally and Site Design Review Subsection 4.156.02 (.05) F.

**E5.** As indicated in Findings below, the proposed signs will satisfy the sign regulations for the applicable zoning district and the relevant Site Design Review criteria.

Class 2 Sign Permit Review Criteria: Compatibility with Zone Subsection 4.156.02 (.05) F. 1.

**E6.** The applicant is proposing one (1) sign on the west façade of the building facing SW Garden Acres Road. The proposed sign is generally typical of, proportional to, and compatible with development in the PDI-RSIA zone. No evidence has been presented, nor testimony received, demonstrating the subject sign would detract from the visual appearance of the surrounding development.

Class 2 Sign Permit Review Criteria: Nuisance and Impact on Surrounding Properties Subsection 4.156.02 (.05) F. 2.

**E7.** There is no evidence, and no testimony has been received, suggesting the proposed sign would create a nuisance or negatively impact the value of surrounding properties.

Class 2 Sign Permit Review Criteria: Items for Special Attention Subsection 4.156.02 (.05) F. 3.

**E8.** The sign does not conflict with the design or placement of other site elements, landscaping, or building architecture reviewed as part of this application. The appropriate placement of the signs will be ensured by conditions of approval.

#### Sign Measurement

Measurement of Individual Element Signs Subsection 4.156.03 (.01) B.

**E9.** The sign measurements use individual elements, as allowed by this subsection. However, the calculations of sign area shown on the applicant's sign plan Sheet A3.3 in Exhibit B2 are incorrect. The standard requires that a sign constructed of individual elements such as letters, figures, etc., attached to a building wall be measured using the summed area of up to three squares, rectangles, circles, or triangles drawn around all sign elements. The applicant has measured the area of each individual letter rather than using three or fewer rectangles drawn around the letters or words in the sign. A condition of approval ensures that the sign will be measured correctly and adjusted as needed to comply with the standard as the time of application for sign approval.

#### Freestanding and Ground Mounted Signs in the PDC, TC, PDI, and PF Zones

General Allowance Subsection 4.156.08 (.01) A.

**E10.** The subject site has frontage on SW Garden Acres Road of sufficient length to be sign eligible; however, the applicant does not proposed a freestanding or ground mounted sign in the current application.

#### Building Signs in the PDC, PDI, and PF Zones

Establishing whether Building Facades are Eligible for Signs Subsection 4.156.08 (.02) A.

**E11.** All facades of the proposed building are sign eligible as follows:

Façade	Sign Eligible	Criteria Making Sign Eligible
North	Yes	Frontage on a street
East	No	
South	No	
West	Yes	Entrance open to the general public, frontage on a street, façade adjacent to primary parking area for building

The proposed building is anticipated to have up to one (1) tenant and the building design has one (1) entrance open to the general public. The primary building entrance faces Addressing Street SW Garden Acres Road on the west façade in the northwest building corner.

Building Sign Area Allowed Subsection 4.156.08 (.02) B. 1.

**E12.** The west façade of the proposed office and retail/showroom of the building is roughly 170 feet (ft) in length, with the entire west facing building elevation being 240 linear ft. For facades greater than 72 linear ft, the allowed sign area is 36 square feet (sf) plus 12 sf for each 24 linear feet or portion thereof greater than 72 ft up to a maximum of 200 sf. Therefore, the allowed sign area is 36 sf plus 84 sf (240ft – 72 ft = 168ft / 24ft x 12sf = 84 sf), or a total of 120 sf. As shown on the sign plan (Sheet A3.2 in Exhibit B2), the proposed sign area measured in two rectangles is 125 sf (50 sf + 75 sf = 125 sf), which is five (5) square feet more than the allowed area. A condition of approval has been added to require the applicant to reduce the size of the sign area by five (5) sf consistent with the standard.

Building Sign Length Not to Exceed 75 Percent of Façade Length Subsection 4.156.08 (.02) C.

**E13.** The overall building sign length is approximately 59 feet, which is 35% of the office and retail/showroom façade and 25% of the entire west facing façade length, which does not exceed 75% of the length of the façade.

Building Sign Height Allowed Subsection 4.156.08 (.02) D.

**E14.** The proposed building sign is within a definable architectural feature; however, it is unclear whether there is a definable space between the sign and the top and bottom of the architectural feature. A condition of approval ensures the standard is met.

Building Sign Types Allowed Subsection 4.156.08 (.02) E.

E15. The proposed building sign is a fascia sign, which is an allowed sign type in this subsection.

## Site Design Review

Excessive Uniformity, Inappropriate Design Subsection 4.400 (.01)

**E16.** With quality materials and design, the proposed sign will not result in excessive uniformity, inappropriateness or poor design, and the proper attention has been paid to site development.

Purpose and Objectives Subsection 4.400 (.02) and Subsection 4.421 (.03)

**E17.** The sign is scaled and designed appropriately related to the subject site and the appropriate amount of attention has been given to visual appearance. The sign will provide local emergency responders and other individuals reference for the location of this development.

Design Standards Subsection 4.421 (.01)

**E18.** The proposed location and approximate size of proposed sign and detail about design, color, texture, lighting, or materials is included in the applicant's sign plan Sheet A3.3 in Exhibit B2. The sign is proposed to be white letters held 3.5 inches off the building face that will be backlit, which will complement the design of the proposed building and surrounding properties, consistent with the design standards of this section.

Design Standards and Signs Subsection 4.421 (.02)

**E19.** Design standards have been applied to the proposed signs, as applicable, see Findings E16-E18, above.

Color or Materials Requirements Subsection 4.421 (.06)

**E20.** As stated under Finding E18, above, information about the proposed coloring of the signs is included in the applicant's materials, and appear appropriate for the sign.

Site Design Review-Procedures and Submittal Requirements Section 4.440

**E21.** The applicant has submitted a sign plan as required by this section.

## Request F: Type C Tree Removal Plan (TPLN22-0006)

As described in the Findings below, the request meets the applicable criteria or will by conditions of approval.

#### Type C Tree Removal-General

Exception from Tree Removal Permit Requirement Subsection 4.600.40 (.01) A.

F0. The applicant is not requesting exemptions from tree removal permit requirements.

Review Authority Subsection 4.610.00 (.03) B.

**F1.** The requested removal is connected to Site Design Review by the Development Review Board for new development. The tree removal is thus being reviewed by the DRB.

Conditions of Approval Subsection 4.610.00 (.06) A.

**F2.** No additional conditions are recommended pursuant to this subsection.

Completion of Operation Subsection 4.610.00 (.06) B.

**F3.** It is understood the tree removal will be completed by the time development of the proposed facility is completed, which is a reasonable time frame for tree removal.

Security for Permit Compliance Subsection 4.610.00 (.06) C.

**F4.** No bond is anticipated to be required to ensure compliance with the tree removal plan as a bond is required for overall landscaping.

Tree Removal Standards Subsection 4.610.10 (.01)

- **F5.** The standards of this subsection are met as follows:
  - <u>Standard for the Significant Resource Overlay Zone</u>: The proposed tree removal is not within the Significant Resource Overlay Zone.
  - <u>Preservation and Conservation</u>: The applicant has taken tree preservation into consideration, and has limited tree removal to trees that are necessary to remove for development. Several trees in the southeast part of the site, which is not proposed for development in the current application, will be retained, as well as numerous off-site trees along the property's south boundary. Removal of some of the south boundary trees may be necessary; however, their removal is contingent upon agreement between the applicant and owners of the neighboring property to the south.
  - <u>Development Alternatives</u>: No significant wooded areas or trees would be preserved by practical design alternatives.
  - <u>Land Clearing</u>: The applicant has limited clearing of land to areas necessary for the construction of buildings, structures and other site improvements.
  - <u>Residential Development</u>: The proposed activity does not involve residential development, therefore this criteria does not apply.
  - <u>Compliance with Statutes and Ordinances</u>: The necessary tree replacement and protection is planned according to the requirements of the tree preservation and protection ordinance.

- <u>Relocation or Replacement:</u> The applicant proposes to plant 47 trees as replacement for the nine (9) on-site trees proposed for removal, exceeding the one-for-one (1:1) replacement requirement.
- <u>Limitation</u>: Tree removal is limited to where it is necessary for construction or to address nuisances or where the health of the trees warrants removal.
- <u>Tree Survey</u>: A tree survey has been provided.

Review Process Subsection 4.610.40 (.01)

**F6.** The proposed Type C Tree Plan is being reviewed concurrently with the Stage 2 Final Plan.

Tree Maintenance and Protection Plan Section 4.610.40 (.02)

**F7.** The applicant has submitted the necessary copies of a Tree Maintenance and Protection Plan. See the applicant's Sheet L1.1 in Exhibit B2.

#### **Replacement and Mitigation**

Tree Replacement Requirement Subsection 4.620.00 (.01)

**F8.** As noted in Finding F5, the applicant is planting 47 trees, substantially exceeding the one-to-one ratio required by this subsection.

Basis for Determining Replacement Subsection 4.620.00 (.02)

**F9.** The applicant proposes removing nine (9) trees and potentially an additional seven (7) trees on the south property boundary, for a total of 16 trees, and planting 47 trees. Replacement trees will meet the minimum caliper requirement or will be required to by condition of approval.

Replacement Tree Requirements Subsection 4.620.00 (.03)

F10. A condition of approval will ensure the relevant requirements of this subsection are met.

Replacement Tree Stock Requirements Subsection 4.620.00 (.04)

F11. A condition of approval will ensure the relevant requirements of this subsection are met.

Replacement Trees Locations Subsection 4.620.00 (.05)

**F12.** The applicant is proposing tree planting along SW Garden Acres Road as part of screening and the wayside area, as well as along the Supporting Street, and in the parking areas on

the west and east sides of the site. The applicant is also planting trees in parking lot islands in accordance with the requirements of Section 4.155. The proposed tree locations are appropriate for the development.

## **Protection of Preserved Trees**

Tree Protection During Construction Section 4.620.10

**F13.** Tree protection is required. All trees required to be protected must be clearly labeled as such, and suitable barriers to protect remaining trees must be erected, maintained, and remain in place until the City authorizes their removal or issues a final certificate of occupancy. A condition of approval will ensure the applicable requirements of this section are met.