

LAND USE SUMMARY

TC-MU

350 SF

REQUIRED

REQUIRED

114

114

PROVIDED

PROVIDED

45

118

114

DERO

Smallest footprint Smooth and silent operation Simple installation Low maintenance Specially designed fat bike

5' - 0"

CLR ACCESS AISLE

47,315 SF , 1.09 ac

33,267 SF , 0.76 ac

43,142 SF, 0.99 ac

TYPE VA OVER IA CONSTRUCTION

114 UNITS, 72,427sf net rentable

PROJECT INFORMATION

PROPERTY AREA BEFORE DEDICATIONS:

ZONE:



City of Wilsonville Exhibit B2 DB23-0003

DRAWING TITLE LAND-USE SITE PLAN

LEVEL DEVELOPMENT 29690 SW Town Center Loop W Wilsonville, OR 97070 ISSUANCE LAND USE REVIEW PROJECT NUMBER 02219 DATE **4/28/2023** SCALE As indicated

TRUE NORTH LEVEL WTC MULTIFAMILY

KEY PLAN - (NTS)

DATE

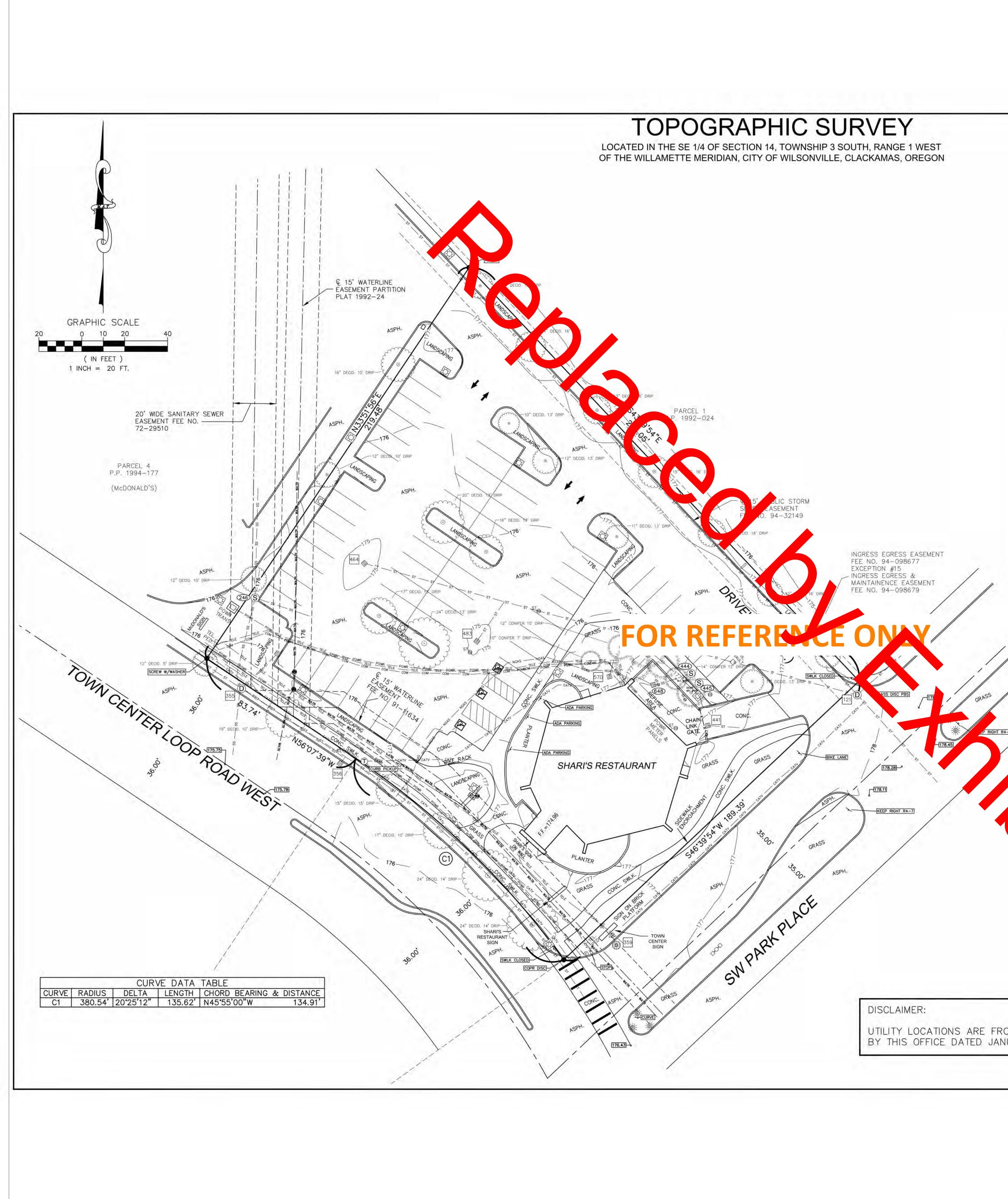
REVISION NO.

NOT FOR

CONSTRUCTION

STAMP

CONSULTANT



STORM DRAIN INVERTS 121 STRM-MH #121 RIM 177.92 10" NW IN 168.78 36" S IN 168.32 15" E IN 168.29 36" N OUT 168.29 355 STRM-MH #355 RIM 175.92 8" E IN 172.02 18" NW IN 171.75 18" SE OUT 171.75 18" SE OUT 171.75 356 STRM-CB #356 RIM 175.33 12" NE OUT 172.96 359 STRM-MH&CB #359 RIM 176.02 BOLTED PIPE, UNABLE TO OPEN 441 STRM-CB #441 RIM 176.05 6" SE OUT 174.66 447 STRM-CB #447 RIM 176.05 6" SE OUT 174.46 464 STRM-CB #447 RIM 176.05 6" SE OUT 174.46 464 STRM-CB #447 RIM	SANITARY SEWER INVERTS (246) SSWR-MH #246 RIM 176.09 8" SE IN 170.27 10" N IN 169.33 10" SW OUT 169.12 (442) MH GREASE TRAP #444 RIM 177.02 4" S OUT 173.59 (445) MH GREASE TRAP #445 RIM 176.96 4" N OUT 173.53 (648) CB GREASE #648 RIM 176.86' 4" E OUT N/A (ESTIMATED DIRECTION) Kestimated Direction) Kestimated Direction)	DECIDUOUS TREE Image: Deciduous tree
RIM <u>176.74</u> 6" NE OUT 175.16	FLOOD INSURANC 2008. THE SITE OUTSIDE OF THE <u>SETBACKS</u> : SETBACKS REQU	AREA: TIN A FLOOD HAZARD AREA ACCORDING TO FEMA'S CE RATE MAP 41005C0242D, EFFECTIVE DATE JUNE 17. IS IN ZONE X WHICH IS THE AREA DETERMINED TO BE 500 YEAR FLOOD PLAIN. IREMENTS ARE BASED ON THE CITY OF WILSONVILLE THERE ARE NO SETBACK REQUIREMENTS.
	TAX LOT: TAX MAP NO. T ZONING: THE ZONE OF TH DEVELOPMENT C PARKING: 57 REGULA <u>3 ADA PA</u>	ACRES OF LAND, MORE OR LESS. 3S 1W 14DD TAX LOT 411 HIS SITE IS CITY OF WILSONVILLE ZONING PLANNED OMMERCIAL (PDC). R PARKING SPACES PARKING SPACES PARKING SPACES
	EAJEMENTS (E: THE WATER AND SANITARY OFFSETS & DIMENSIONS DARY ARE SHOWN ON SHEET SURVEY FOR: LEVEL DEVELOPMENT NW
1 AN ALTA SURVEY ARY 27, 2022.		LOCATION: SHARI'S RESTAURANT 29690 SW TOWN CENTER LOOP WEST, WILSONVILLE, OR 970 SE 1/4 SECTION 14 T3S, R1W, W.M. CITY OF WILSONV CLACKAMAS COUNTY, ORE CREW: TP/EG REVIEW: R.J.G./M.A.T. SCALE: 1"= 2003 25TH STREET S.E. SALEM, OREGON 97302



DRAWING TITLE

ISSUANCE LAND USE REVIEW PROJECT NUMBER 02219 DATE 04/28/2023 SCALE

LEVEL DEVELOPMENT 29690 SW Town Center Loop W Wilsonville, OR 97070

LEVEL WTC MULTIFAMILY

KEY PLAN - (NTS)

REVISION NO.

DATE

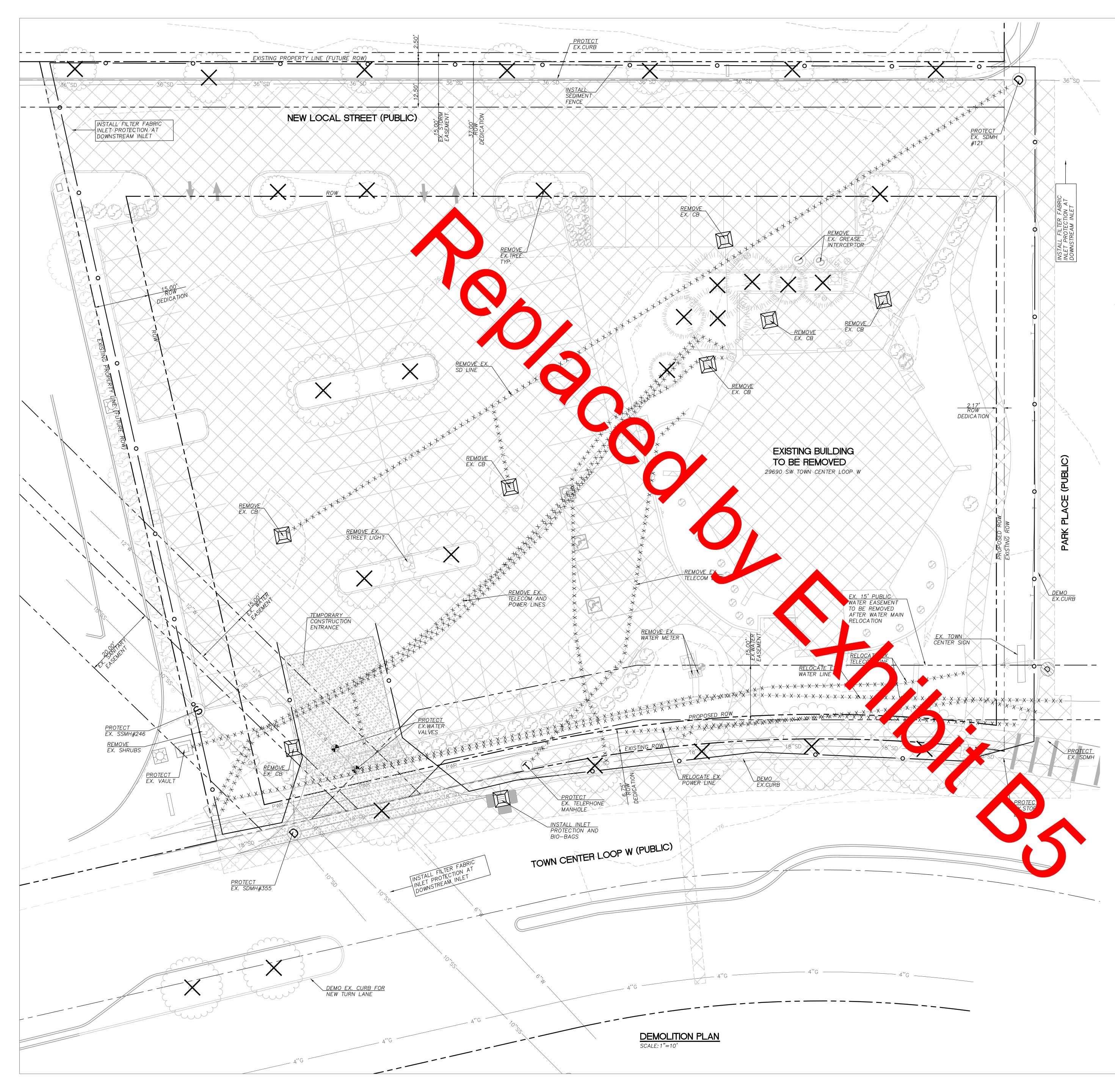
NOT FOR CONSTRUCTION

STAMP

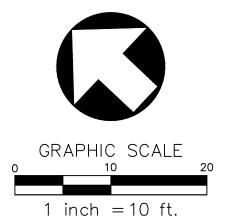
CONSULTANT

ARCHITECTS

HACKER



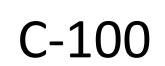
SHEET LEGEND				
	FILTER FABRIC INLET PROTECTION			
	BIO-BAGS			
	TEMPORARY CONSTRUCTION ENTRANCE			
	DEMOLISH ASPHALT AND CONCRETE			
177	EXISTING CONTOUR			
	- SAWCUT			
O	SEDIMENT FENCE/ STRAW WATTLES			
$\mathbf{X}\cdot\mathbf{X}\cdot\mathbf{X}\cdot\mathbf{X}\cdot\mathbf{X}\cdot\mathbf{X}\cdot\mathbf{X}$	REMOVE EXISTING UTILITY			
\times	REMOVE EXISTING TREE			
SHEET NOTES				
1. INSTALL FILTER FABRIC INLET PROTECTION AT ALL EXISTING CATCH BASIN.				





STAMP

LEVEL DEVELOPMENT 29690 SW Town Center Loop W Wilsonville, OR 97070 ISSUANCE LAND USE REVIEW PROJECT NUMBER 02219 DATE **04/28/2023** SCALE AS SHOWN DRAWING TITLE



SHEET NUMBER

DEMOLITION PLAN

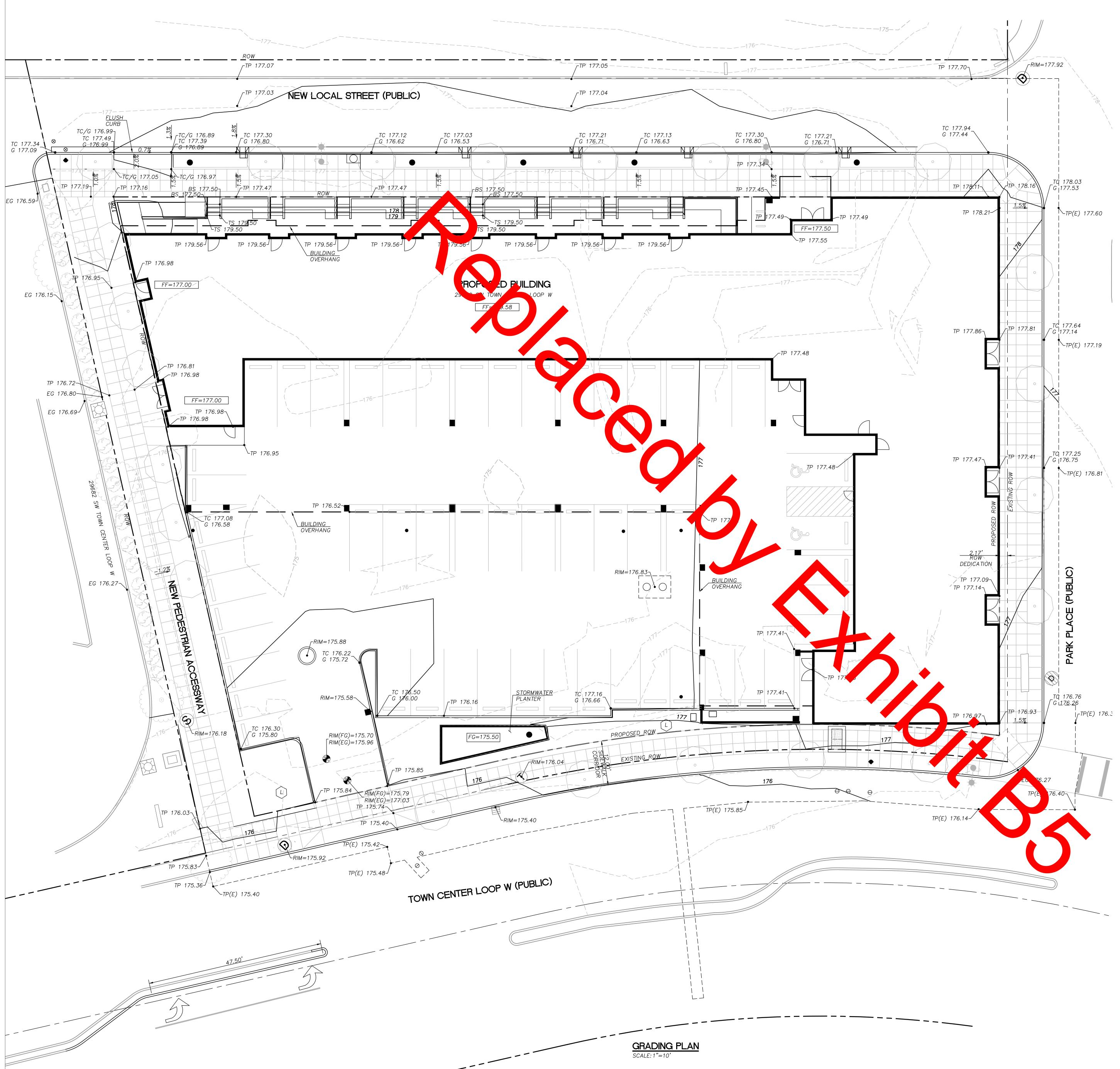


KEY PLAN - (NTS)

RENEWAL DATE 6/30/24 REVISION NO. DATE



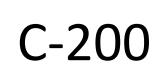
HACKER



SHEET LEGEND			
177	EXISTING COUNTOUR		
177	PROPOSED CONTOUR		
G XXX.XX	GRADE AT GUTTER		
TC XXX.XX	GRADE AT TOP OF CURB		
TP XXX.XX	GRADE AT TOP OF PAVEMENT		
TF XXX.XX	GRADE AT TOP OF FOOTING		
FF XX.XX	FINISH FLOOR ELEVATION		
FG XXX.XX	FINISHED GRADE		
TW XXX.XX	GRADE AT TOP OF WALL		
EG XXX.XX	EXISTING GRADE		
(E)	EXISTING		
X.X%	SLOPE ARROW		
GB	GRADE BREAK		

0	GRAPHIC SCALE	<u>2</u> 0
	1 inch = 10 ft.	





SHEET NUMBER

^{SCALE} AS SHOWN DRAWING TITLE GRADING PLAN

date 04/28/2023

ISSUANCE LAND USE REVIEW PROJECT NUMBER 02219

LEVEL DEVELOPMENT 29690 SW Town Center Loop W Wilsonville, OR 97070

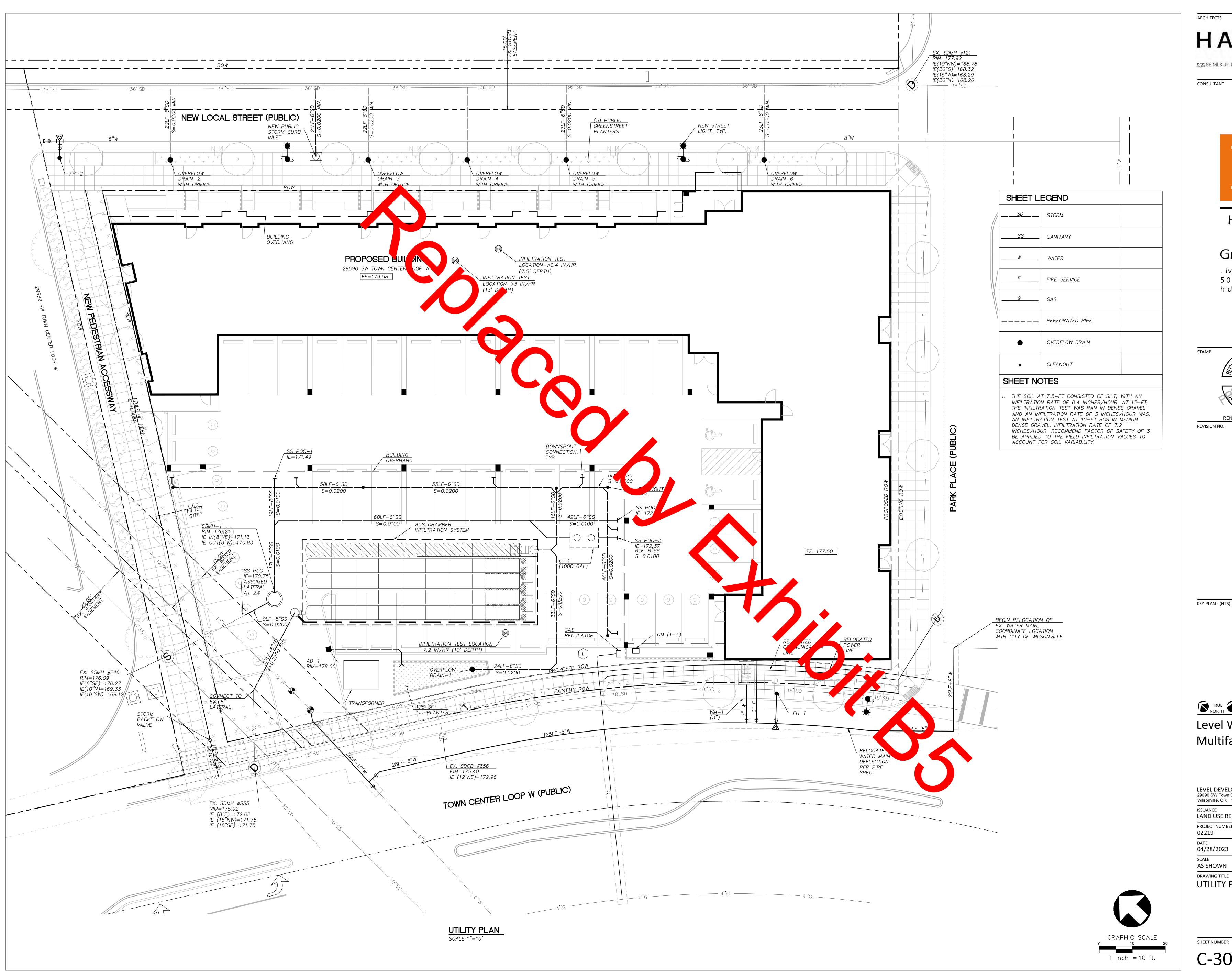
TRUE REAN NORTH Level WTC Multifamily

KEY PLAN - (NTS)

STAMP RENEWAL DATE 6/30/24 REVISION NO. DATE



555 SE MLK Jr. Blvd. Suite 501, Portland, OR 97214 CONSULTANT





SHEET NUMBER

DRAWING TITLE UTILITY PLAN

AS SHOWN

LAND USE REVIEW PROJECT NUMBER

LEVEL DEVELOPMENT 29690 SW Town Center Loop W Wilsonville, OR 97070

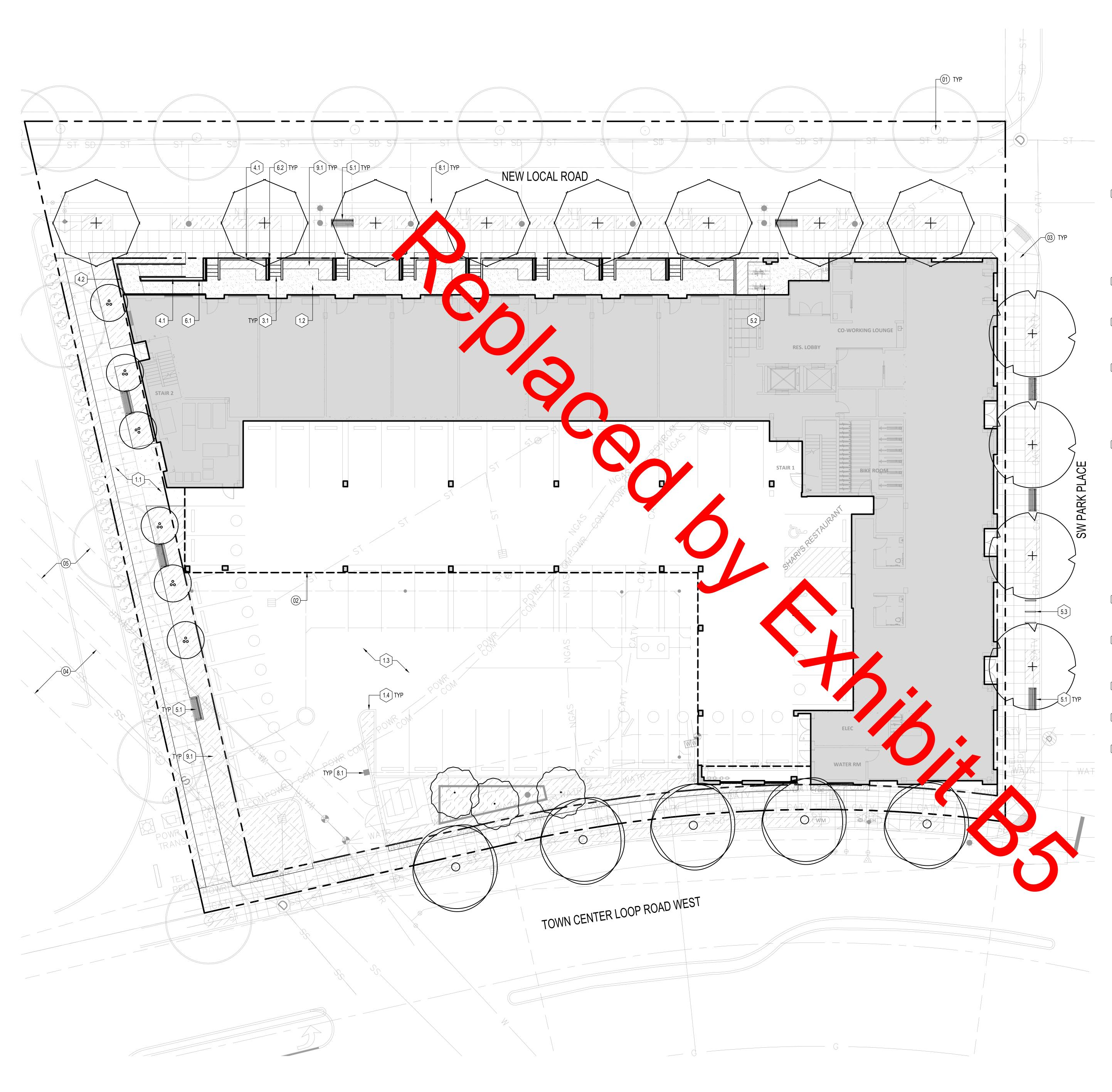


KEY PLAN - (NTS)

RENEWAL DATE 6/30/24 DATE



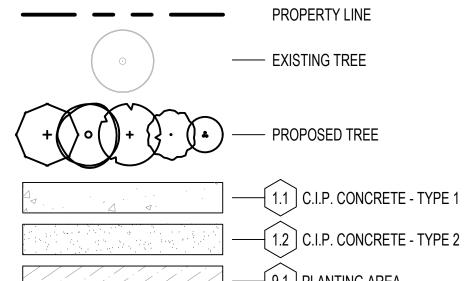
HACKER 555 SE MLK Jr. Blvd. Suite 501, Portland, OR 97214



LANDSCAPE LEGEND

PROPERTY LINE

1.1 C.I.P. CONCRETE - TYPE 1



9.1 PLANTING AREA

DE	TAIL KEYNOTES		
	IENT, RAMPS, CURBS		
	DESCRIPTION		DETAIL / SHEET
	C.I.P. CONCRETE - TYPE 1		
1.1	COLOR: STANDARD		
	FINISH: LIGHT BROOM FINISH		
	C.I.P. CONCRETE - TYPE 2		
1.2			
1.3	FINISH: ACID ETCHED ASPHALT PAVING		
1.4	C.I.P. CONCRETE CURB		
、 L			
#	DESCRIPTION		DETAIL / SHEET
2.1	CONTROL JOINT		
2.2	EXPANSION JOINT		
STEPS	3		
#	DESCRIPTION		DETAIL / SHEET
	C.I.P. CONCRETE STAIR		
3.1	COLOR: STANDARD		
<u> </u>	FINISH: ACID ETCH		
WALL	3	<u> </u>	
#	DESCRIPTION		DETAIL / SHEET
	C.I.P. CONCRETE RETAINING WALL		
4.1	COLOR: STANDARD FINISH: VERTICAL BOARD FORM		
	TOP FINISH: TROWEL SMOOTH		
	CONCRETE WALL BELOW		
4.2	COLOR: STANDARD		
	FINISH: ACID ETCH		
	URNISHINGS		
/ #	DESCRIPTION		DETAIL / SHEET
	BENCH		
	MANUF: LANDSCAPE FORMS		
	MODEL: GENERATION 50 TRADITIONAL BACKED BENCH		
5.1	ARMS: ANGLED, END AND CENTER ARMS SLATS: THERMALLY MODIFIED ASH		
	FINISH: LOW-SHEEN POWDERCOAT		
	COLOR: ONYX		
	BIKE RACK - ON SITE		
	MANUF: LANDSCAPE FORMS		
5.2	MODEL: RIDE BIKE RACK		
	FINISH: LOW-SHEEN POWDERCOAT COLOR: ONYX		
	BIKE RACK - RIGHT OF WAY		
	MANUF: LANDSCAPE FORMS		
5.3	MODEL: LOOP BIKE RACK		
	FINISH: LOW-SHEEN POWDERCOAT		
	COLOR: ONYX		
	IGS, BARRIERS, FENCING		
É #	DESCRIPTION		DETAIL / SHEET
6.1			
6.2	STAINLESS STEEL HANDRAIL AT STAIR, ONE SIDE		
	SCAPE LIGHTING		
	DESCRIPTION		DETAIL / SHEET
	PROVIDE LIGHTING ALLOWANCE FOR STOOPS AND		
7.1	PEDESTRIAN CORRIDOR		SEE ARCH
	APPROVED PRODUCTS: BEGA OR EQUIVALENT		
	AGE		
	DESCRIPTION		DETAIL / SHEET
8.1	CATCH BASIN		SEE CIVIL
∕ ──	ING, SOILS, LANDSCAPE		
#	DESCRIPTION		DETAIL / SHEET
9.1	PLANTING AREA		
	LLANEOUS SITE FEATURES		
0 MISCE			
	DESCRIPTION		DETAIL / SHEET

MATERIAL NOTES

- 1. HATCH PATTERNS REPRESENTED ARE DIAGRAMMATIC AND DO NOT REPRESENT PAVING PATTERNS.
- 2. ALL VENEER, TREATMENT, OR TEXTURE TO CONTINUE A MINIMUM 6" BELOW FINISH GRADE UNLESS NOTED OTHERWISE.
- 3. SHOP DRAWINGS FOR ALL STEP, PAVING AND METALWORK LAYOUTS SHALL BE PROVIDED FOR REVIEW AND APPROVAL BY LANDSCAPE ARCHITECT BEFORE FABRICATION.
- 4. ANY MATERIALS NOT SPECIFIED IN PLANS SHOULD BE REVIEWED WITH AND APPROVED
- BY LANDSCAPE ARCHITECT PRIOR TO CONSTRUCTION. 5. PRICING MUST REFLECT IDENTIFIED MATERIAL SPECIFICATIONS AS OUTLINED. ANY
- DEVIATIONS OR SUBSTITUTES MUST BE APPROVED BY LANDSCAPE ARCHITECT. 6. SITE FURNISHINGS, UNLESS SPECIFIED, ARE EXCLUDED FROM THIS SITE DESIGN
- PACKAGE. 7. ALL PLANTING AREAS SHALL BE FULLY IRRIGATED, SEE IRRIGATION PLAN FOR MORE
- INFORMATION.
- 8. SEE LIGHTING PLANS FOR LIGHTING LAYOUT AND FIXTURE SCHEDULES. 9. QUANTITIES SHOWN IN DRAWINGS ARE FOR CONTRACTOR'S CONVENIENCE ONLY. CONTRACTOR IS RESPONSIBLE FOR VERIFYING EXACT MATERIAL TAKEOFFS BASED ON THIS PLAN.

KEYNOTES

- 1 EXISTING TREE TO REMAIN
- (2) BUILDING OVERHEAD, SEE ARCHITECTURE
- ③ RIGHT OF WAY IMPROVEMENTS PER CIVIL
- (4) EXISTING 20' SANITARY EASEMENT
- 5 EXISTING 15' WATER EASEMENT

0 5 10 SCALE 1"=10'

50FT

LEVEL DEVELOPMENT 29690 SW Town Center Loop W Wilsonville, OR 97070
ISSUANCE LAND USE REVIEW
PROJECT NUMBER 02219
DATE 4/28/2023
scale As indicated
drawing title Materials Plan

NORTH PLAN Level WTC Multifamily

KEY PLAN - (NTS)

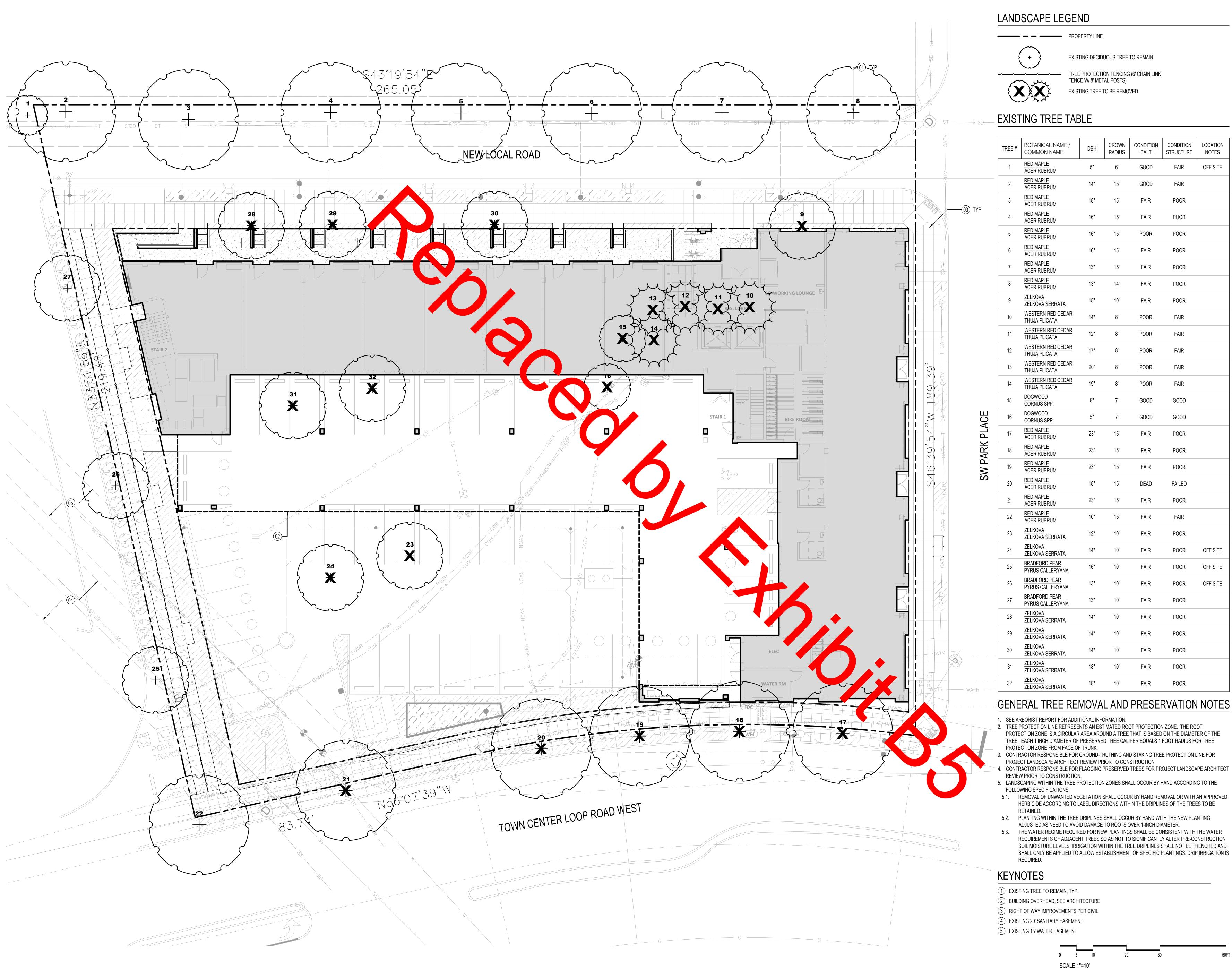
ade vr **REVISION NO.**

DATE

STAMP RGISTERA NOT FOR 05/1//201/



ARCHITECTS





PROJECT NUMBER 02219	
DATE 4/28/2023	
scale As indicated	
DRAWING TITLE Tree Preservation and Removal Plan	

TRUE OPLAN Level WTC Multifamily

LEVEL DEVELOPMENT 29690 SW Town Center Loop W Wilsonville, OR 97070

LAND USE REVIEW

ISSUANCE

KEY PLAN - (NTS)

OFF SITE

OFF SITE

OFF SITE

ape ar **REVISION NO.**

DATE

DEGISTERE, NOT FOR 05/1//201/

STAMP

GROUND WORKSHOP 5744 E Burnside St, #103 Portland, OR 97215 971.544.7418 groundworkshop.net

HACKER 555 SE MLK Jr. Blvd. Suite 501, Portland, OR 97214

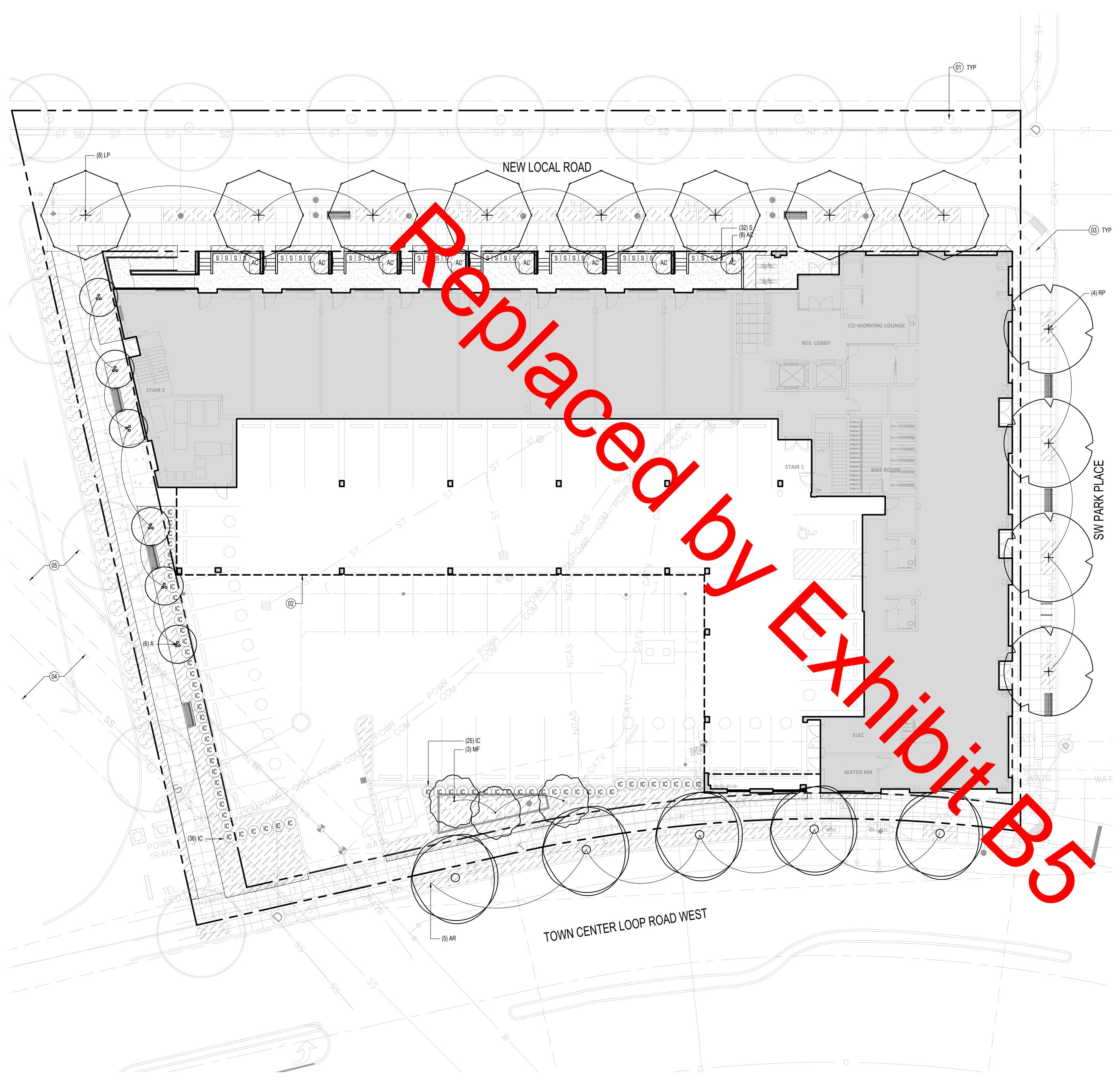
ARCHITECTS

CONSULTANT

LOCATION

NOTES

OFF SITE



PLANTING SCHEDULE

STREET	TREES				
SYM.	BOTANICAL NAME / COMMON NAME	SIZE	SPACING	WATER NEED	QTY.
AR	ACER RUBRUM 'ARMSTRONG' ARMSTRONG RED MAPLE	2" CAL	30' O.C. MAX	MOD.	5
LP	LIRIODENDRON TULIPIFERA 'FASTIGIATA' COLUMNAR TULIP TREE	2" CAL	30' O.C. MAX	MOD.	8
RP	RHAMNUS PURSHIANA CASCARA	2" CAL	30' O.C. MAX	MOD.	4
ON-SITE	TREES				
A	AMELANCHIER X GRANDIFLORA 'AUTUMN BRILLIANCE' AUTUMN BRILLIANCE SERVICEBERRY	10'-12' HT.	AS SHOWN	MOD.	6
MF	MALUS FUSCA WESTERN CRABAPPLE	10'-12' HT	AS SHOWN	MOD.	3
SHRUBS					
SYM.	BOTANICAL NAME / COMMON NAME	SIZE	SPACING	WATER NEED	QTY.
AC	ACER CIRCINATUM VINE MAPLE	10-12' HT.	AS SHOWN	MOD.	7
	ILEX CRENATA 'SOFT TOUCH' SOFT TOUCH JAPANESE HOLLY	5 GAL.	36" O.C.	MOD.	61
S	SARCOCOCCA HOOKERIANA 'DIGYNA' DWARF SWEETBOX	5 GAL.	30" O.C.	MOD.	32
GRASSE	S, PERENNIALS, AND GROUNDCOVERS				
MP	MIXED GRASSES, PERENNIALS, AND GROUNDCOVERS	SEE BELOW	SEE BELOW		3,303 SF
	ACHILLEA MILLEFOLIUM 'CALISTOGA' YARROW	1 GAL.	18" O.C.	LOW	
	ARCTOSTOPHYLOS UVA-URSI KINNICKINNICK	1 GAL.	3' O.C.	LOW	
	BOUTELOUA GRACILIS BLUE GRAMA GRASS	1 GAL.	18" O.C.	LOW	
	LIRIOPE MUSCARI LIRIOPE	1 GAL.	12' O.C.	LOW	
	PACHYSANDRA TERMINALIS JAPANESE PACHYSANDRA	1 GAL.	12" O.C.	LOW	
	POLYSTICHUM MUNITUM WESTERN SWORD FERN	3 GAL.	30" O.C.	LOW	
	RUDBECKIA FULGIDA 'GOLDSTRUM' BLACK EYED SUSAN	1 GAL.	18" O.C.	LOW	
	SESLERIA AUTUMNALIS AUTUMN MOOR GRASS	1 GAL.	18" O.C.	LOW	

STORMWATER PLANTING SCHEDULE

HERBAC	EOUS PERENNIALS				
SYM.	BOTANICAL NAME / COMMON NAME	SIZE	SPACING	WATER NEED	QTY.
MH	MIXED HERBACEOUS PERENNIALS	SEE BELOW	SEE BELOW		519 SF
	CAMAS LEICHTLENII CAMAS	1 GAL.	12" O.C.	LOW	
	CAREX DENSA DENSE SEDGE	1 GAL.	12" O.C.	LOW	
	JUNCUS PATENS SPREADING RUSH	1 GAL.	12" O.C.	LOW	

PLANTING NOTES

- 1. CONTRACTOR IS RESPONSIBLE FOR DETERMINING EXACT PLANT QUANTITIES REQUIRED BASED ON THIS PLAN. QUANTITIES SHOWN IN PLANT CALLOUTS ARE FOR CONTRACTOR'S CONVENIENCE ONLY AND THE NUMBER OF ACTUAL PLANT SYMBOLS SHOWN SHALL TAKE PRECEDENCE IN THE CASE OF DISCREPANCIES.
 ALL NEW TREES ARE TO MEET THE QUALITY AND MAINTENANCE STANDARDS SET FORTH IN OUTLOSE MULLICASE OF DISCREPANCIES.
- CITY OF WILSONVILLE CODE 4.620.00(.03) AND 4.620.00(.04) 3. ALL PLANTING AREAS TO BE FULLY IRRIGATED WITH A PERMANENT BUILT-IN, HIGH EFFICIENCY,
- AUTOMATIC IRRIGATION SYSTEM. 4. ALL PLANTS TO BE LAID OUT BY CONTRACTOR AND APPROVED BY LANDSCAPE ARCHITECT
- PRIOR TO PLANTING. 5. CLEAR PROPOSED PLANTING AREAS OF ALL INVASIVE PLANTS PRIOR TO PLANTING. CONTACT
 - LANDSCAPE ARCHITECT IF THERE ARE PLANTS THAT ARE QUESTIONABLE TO BE REMOVED. 6. ALL NEW PLANTING AREAS SHALL RECEIVE 8-INCHES OF IMPORTED AND AMENDED TOPSOIL.

KEYNOTES

- (1) EXISTING TREE TO REMAIN, TYP.
- (2) BUILDING OVERHEAD, SEE ARCHITECTURE
- (3) RIGHT OF WAY IMPROVEMENTS PER CIVIL
- (4) EXISTING 20' SANITARY EASEMENT
- 5 EXISTING 15' WATER EASEMENT



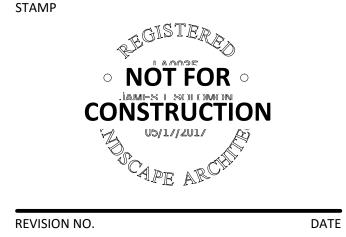
Pla	anu	.In	g r	'ld	

LEVEL DEVELOPMENT 29690 SW Town Center Loop W Wilsonville, OR 97070	
ISSUANCE LAND USE REVIEW	
PROJECT NUMBER 02219	
DATE 4/28/2023	
scale As indicated	
DRAWING TITLE Planting Plan	



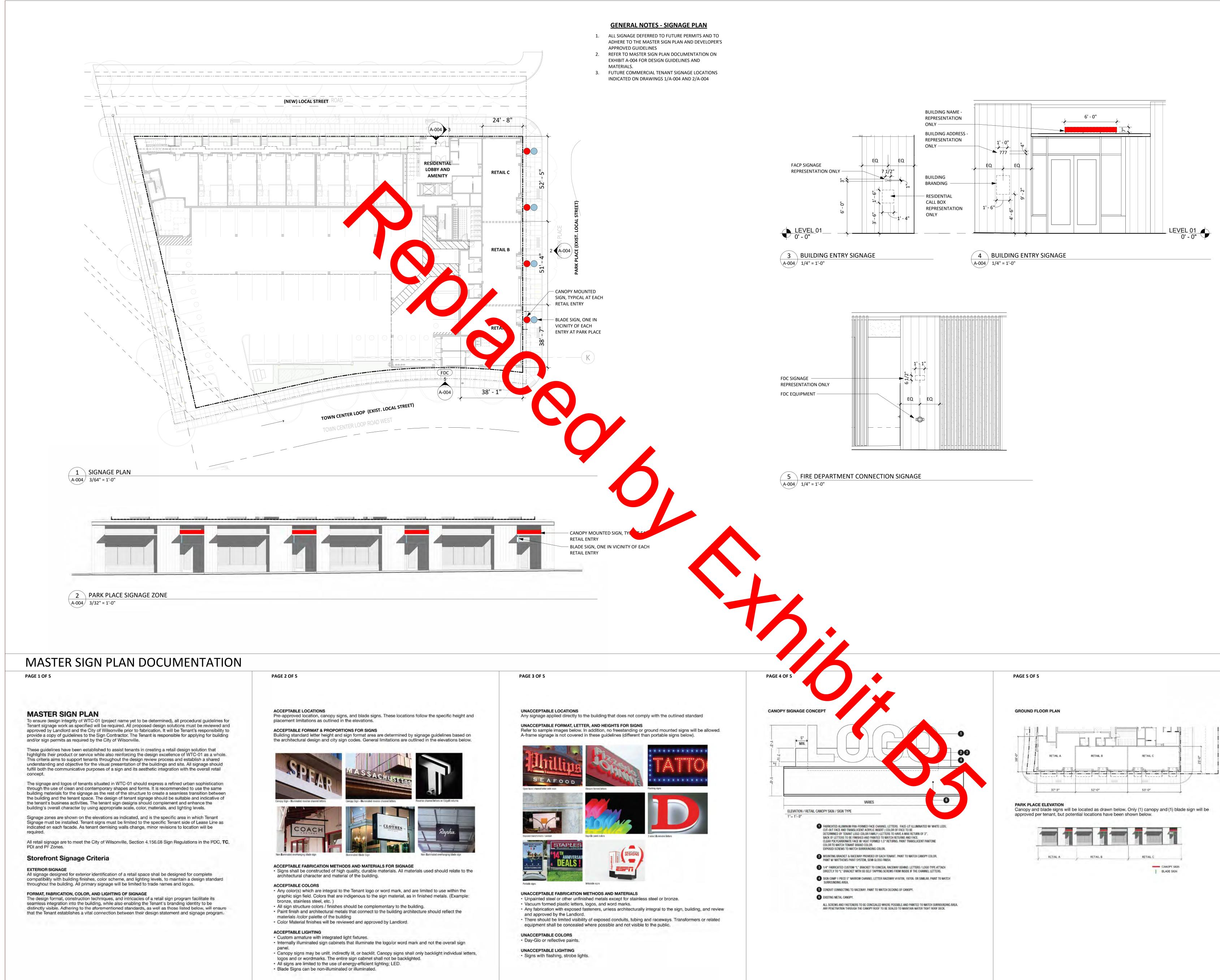
KEY PLAN - (NTS)







ARCHITECTS





PROJECT NUMBER 02219 DATE 4/28/2023 SCALE As indicated DRAWING TITLE EXTERIOR SIGNAGE PLAN

LEVEL DEVELOPMENT 29690 SW Town Center Loop W Wilsonville, OR 97070

LAND USE REVIEW

ISSUANCE

LEVEL WTC MULTIFAMILY

KEY PLAN - (NTS)

DATE

REVISION NO.

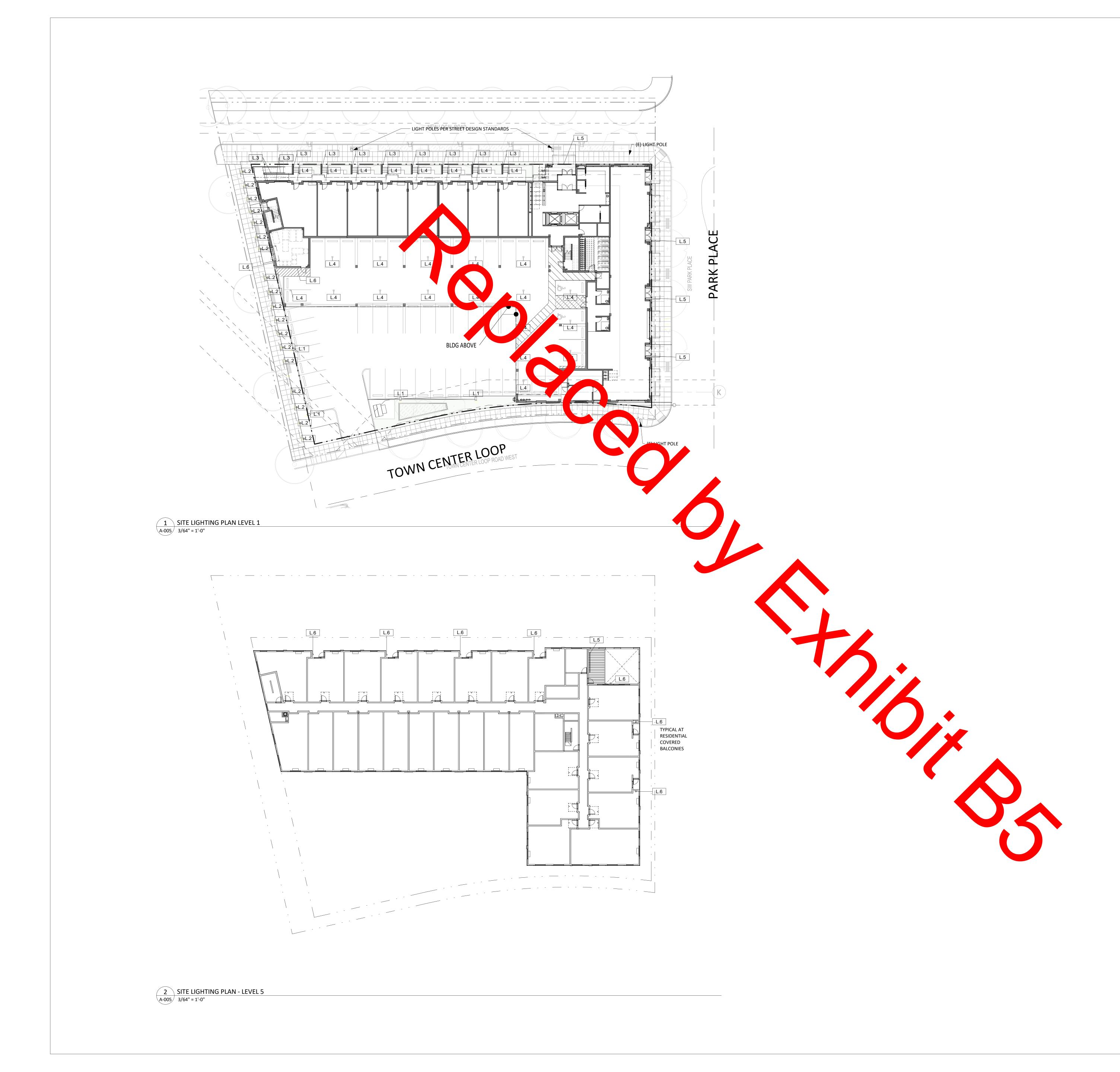
NOT FOR CONSTRUCTION

STAMP


CONSULTANT

ARCHITECTS

HACKER









L.2 LED BOLLARD LIGHT



L.3 LED RECESSED STEP LIGHT



L.4 LED RECESSED CAN LIGHT



L.5 LED RECESSED LINEAR LIGHT



L.6 LED WALL SCONCE



PROJECT NUMBER 02219 DATE 4/28/2023 SCALE 3/64" = 1'-0" DRAWING TITLE EXTERIOR LIGHTING PLAN

LEVEL DEVELOPMENT 29690 SW Town Center Loop W Wilsonville, OR 97070 ISSUANCE

LAND USE REVIEW



KEY PLAN - (NTS)

REVISION NO.

DATE

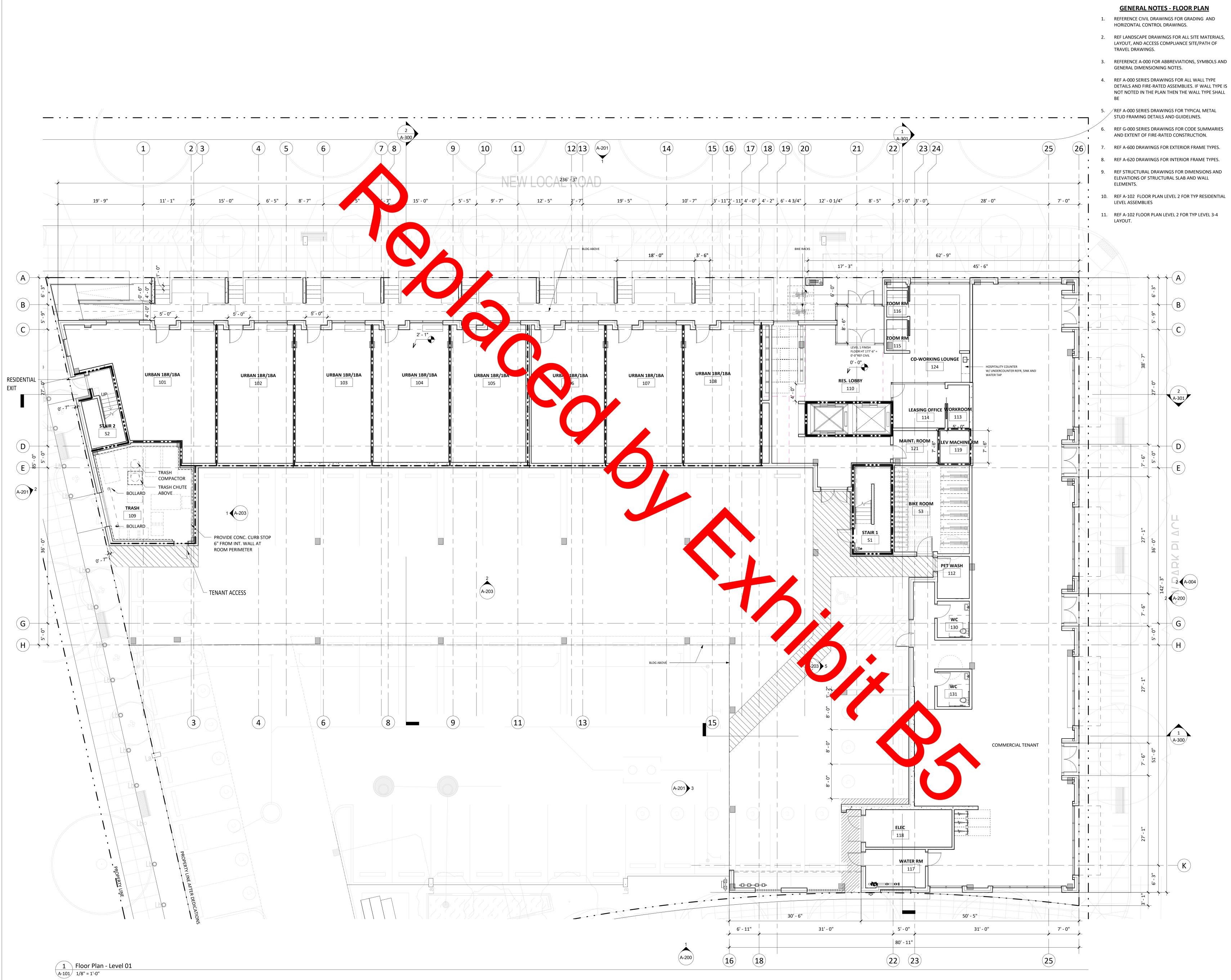
NOT FOR CONSTRUCTION

STAMP

ARCHITECTS HACKER

555 SE MLK Jr. Blvd. Suite 501, Portland, OR 97214

CONSULTANT





LEVEL DEVELOPMENT 29690 SW Town Center Loop W Wilsonville, OR 97070 ISSUANCE LAND USE REVIEW PROJECT NUMBER date **4/28/2023** SCALE As indicated DRAWING TITLE LEVEL 1 FLOOR PLAN

TRUE NORTH PLAN LEVEL WTC MULTIFAMILY

KEY PLAN - (NTS)

REVISION NO.

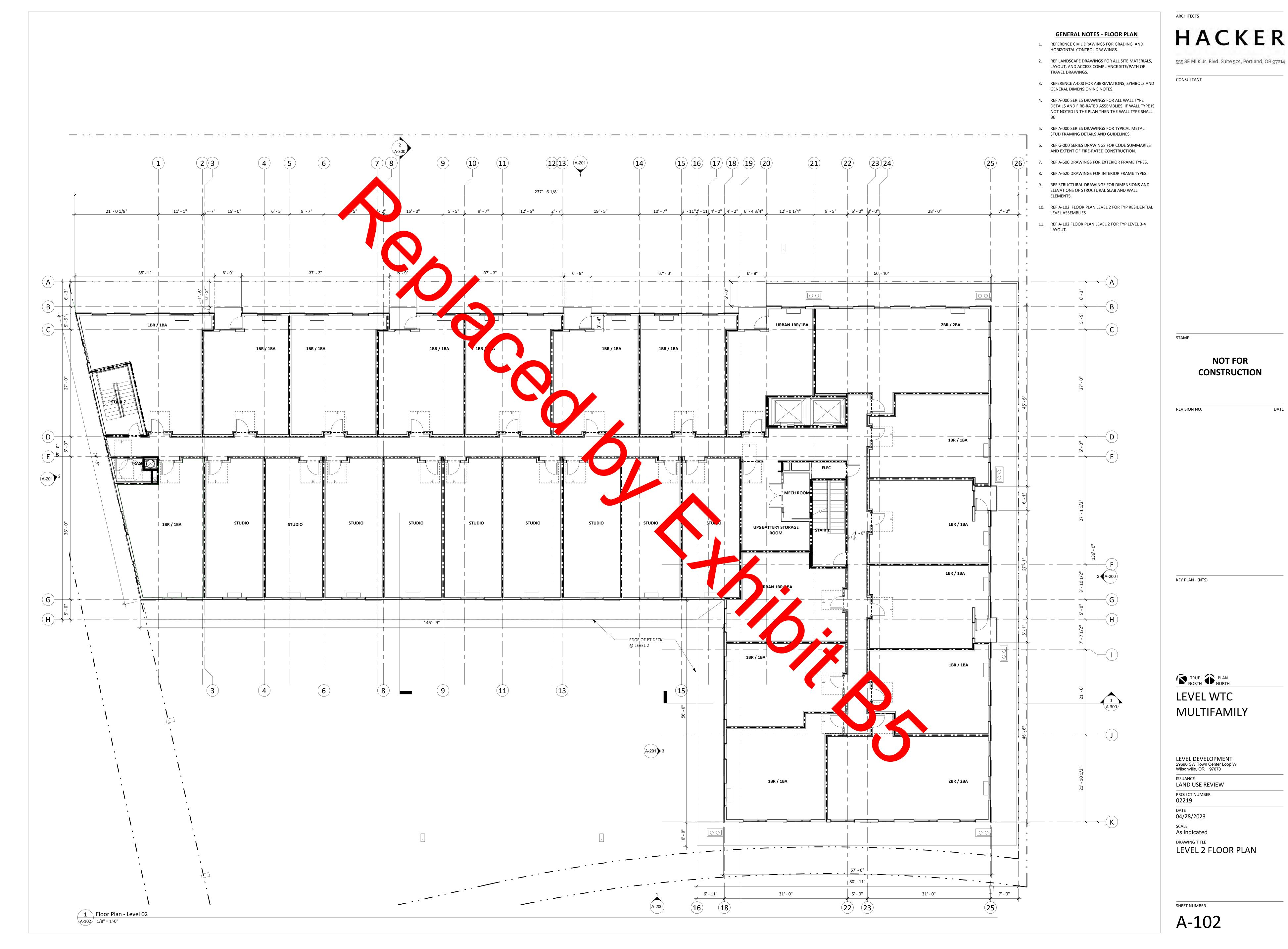
DATE

NOT FOR CONSTRUCTION

STAMP

CONSULTANT

555 SE MLK Jr. Blvd. Suite 501, Portland, OR 97214





ISSUANCE LAND USE REVIEW PROJECT NUMBER date 04/28/2023 SCALE As indicated DRAWING TITLE LEVEL 2 FLOOR PLAN

LEVEL DEVELOPMENT 29690 SW Town Center Loop W Wilsonville, OR 97070

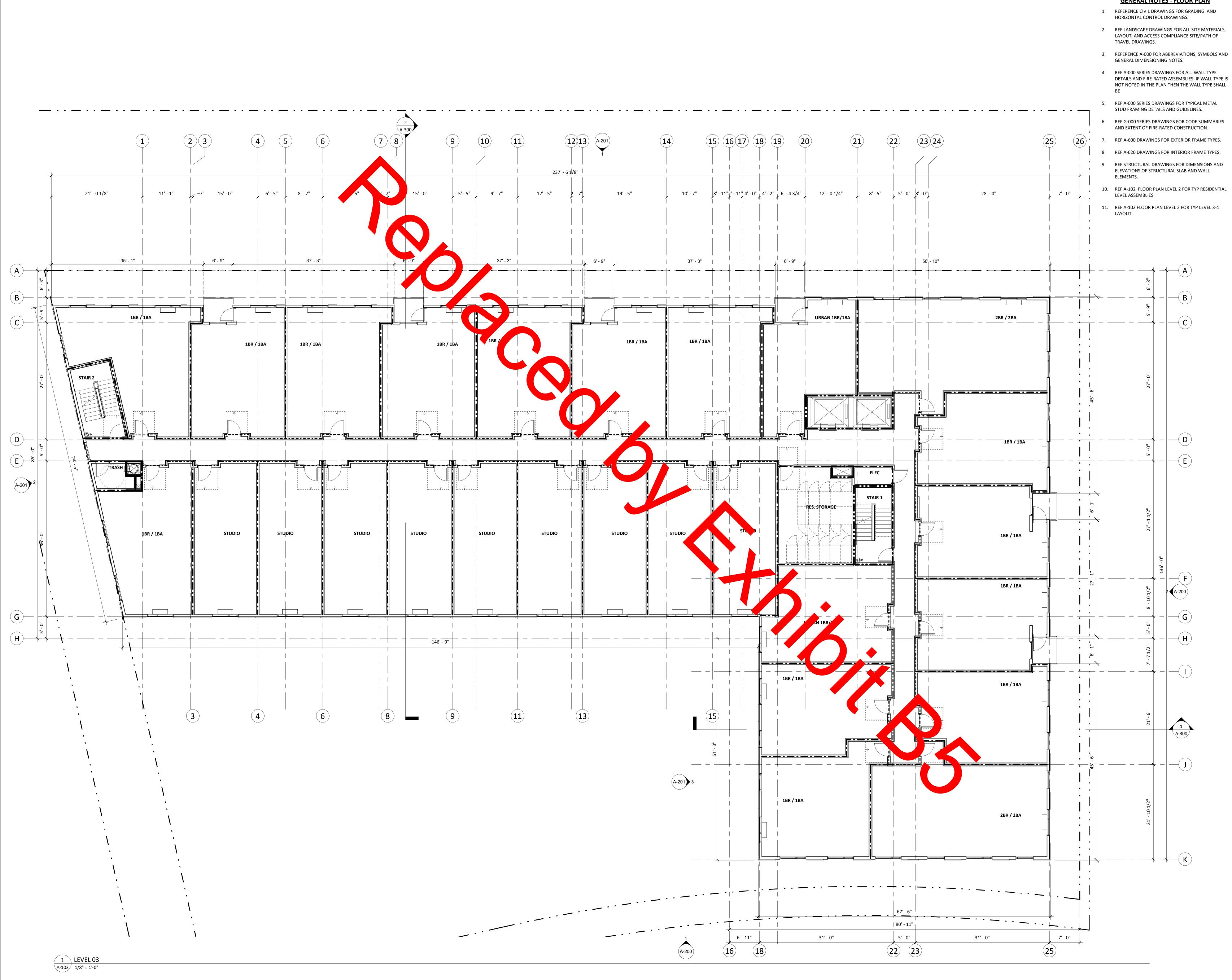


KEY PLAN - (NTS)

DATE

NOT FOR CONSTRUCTION

CONSULTANT



GENERAL NOTES - FLOOR PLAN



ISSUANCE LAND USE REVIEW PROJECT NUMBER DATE 04/28/2023 SCALE As indicated DRAWING TITLE LEVEL 3 FLOOR PLAN

TRUE NORTH PLAN LEVEL WTC MULTIFAMILY

LEVEL DEVELOPMENT 29690 SW Town Center Loop W Wilsonville, OR 97070

KEY PLAN - (NTS)

DATE

REVISION NO.

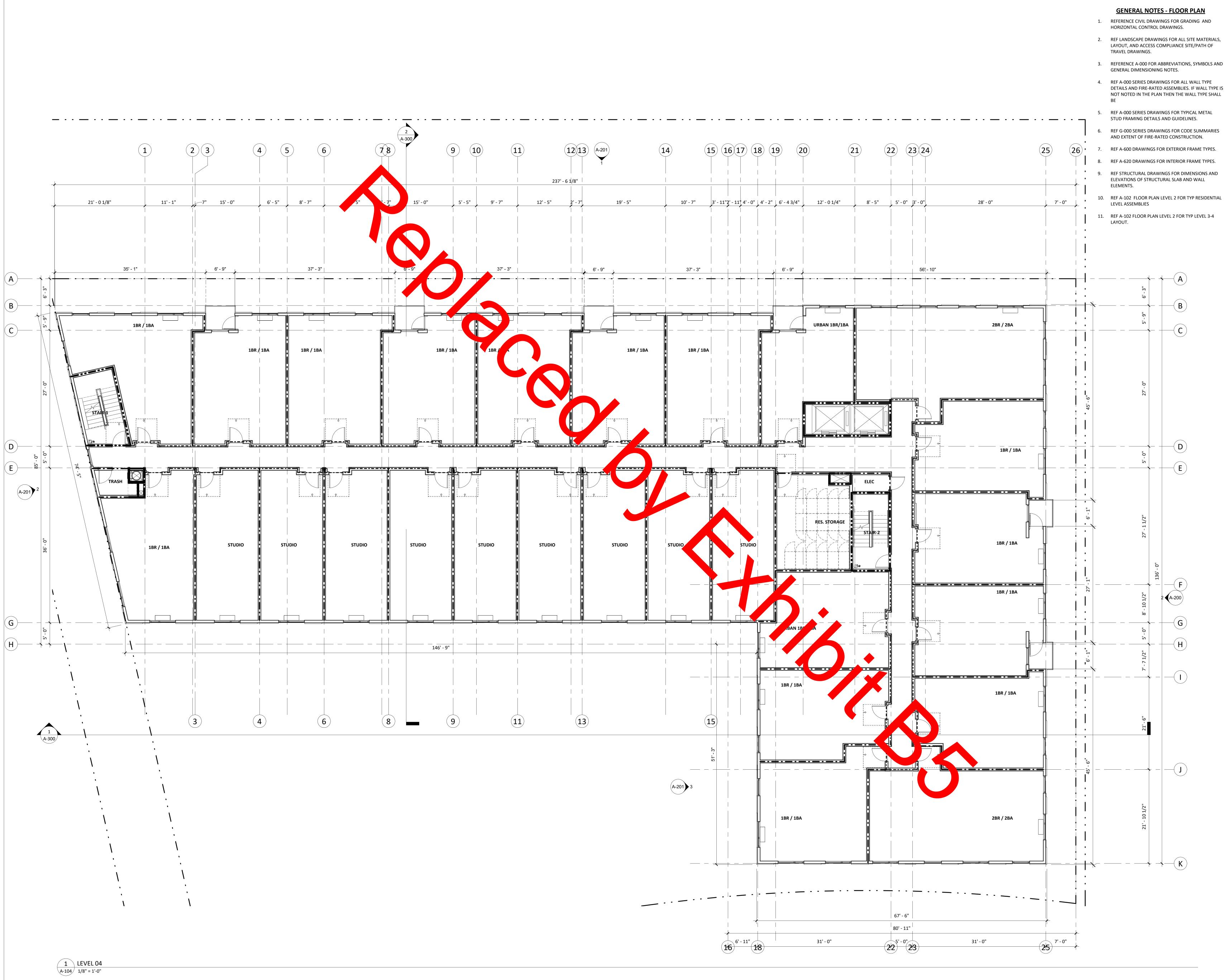
STAMP

NOT FOR CONSTRUCTION

CONSULTANT

ARCHITECTS

HACKER 555 SE MLK Jr. Blvd. Suite 501, Portland, OR 97214





LEVEL DEVELOPMENT 29690 SW Town Center Loop W Wilsonville, OR 97070 ISSUANCE LAND USE REVIEW PROJECT NUMBER DATE 04/28/2023 SCALE As indicated DRAWING TITLE LEVEL 4 FLOOR PLAN

TRUE NORTH PLAN LEVEL WTC MULTIFAMILY

KEY PLAN - (NTS)

DATE

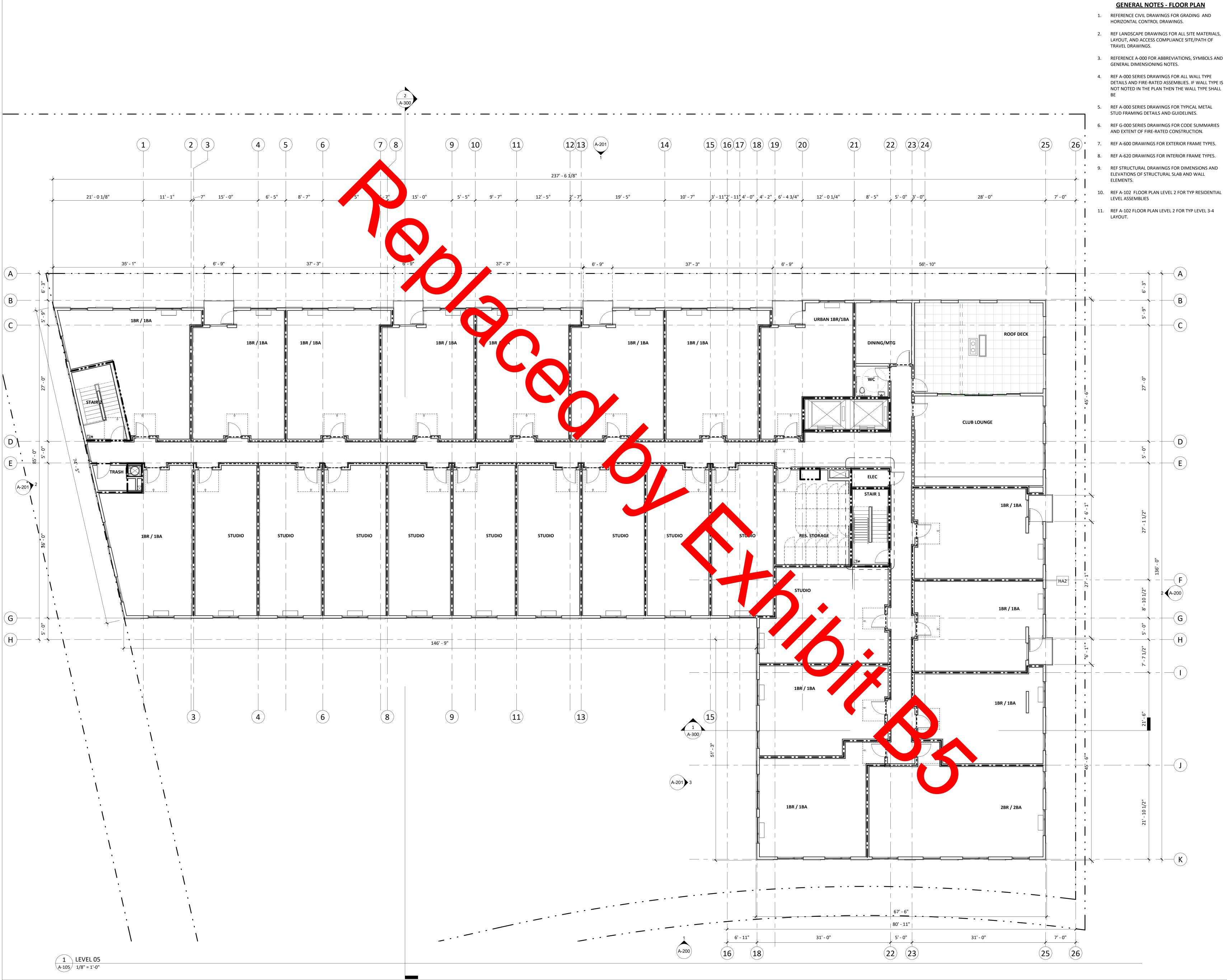
STAMP

REVISION NO.

NOT FOR CONSTRUCTION

CONSULTANT

ARCHITECTS HACKER





LEVEL DEVELOPMENT 29690 SW Town Center Loop W Wilsonville, OR 97070 ISSUANCE LAND USE REVIEW PROJECT NUMBER DATE 04/28/2023 SCALE As indicated DRAWING TITLE LEVEL 5 FLOOR PLAN

TRUE NORTH PLAN LEVEL WTC MULTIFAMILY

KEY PLAN - (NTS)

REVISION NO.

STAMP

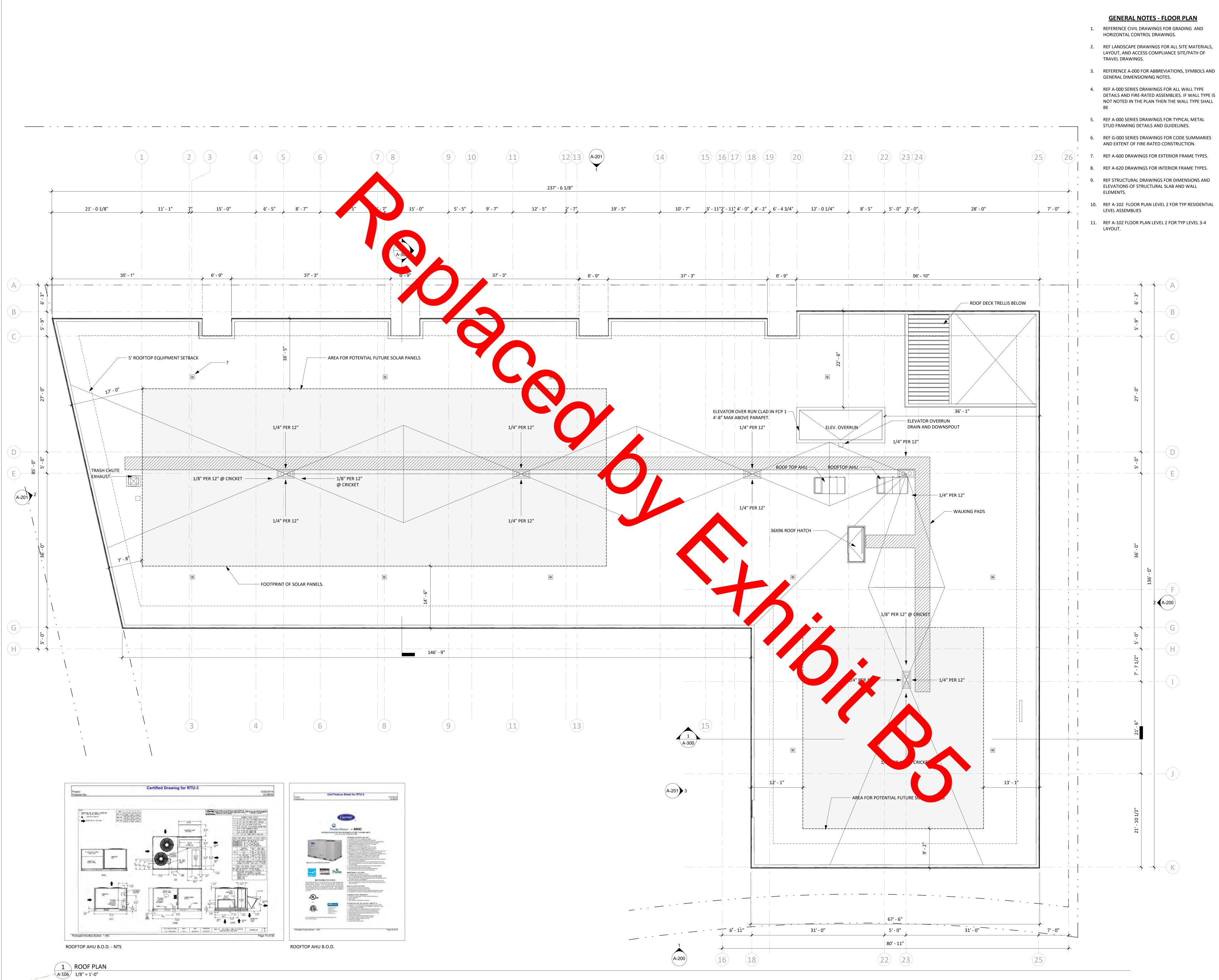
NOT FOR CONSTRUCTION

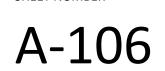
DATE

CONSULTANT

ARCHITECTS

HACKER 555 SE MLK Jr. Blvd. Suite 501, Portland, OR 97214





SHEET NUMBER

ISSUANCE LAND USE REVIEW PROJECT NUMBER 02219 DATE 04/28/2023 SCALE As indicated DRAWING TITLE ROOF PLAN

LEVEL DEVELOPMENT 29690 SW Town Center Loop W Wilsonville, OR 97070



KEY PLAN - (NTS)

REVISION NO.

STAMP

NOT FOR CONSTRUCTION

DATE

CONSULTANT

555 SE MLK Jr. Blvd. Suite 501, Portland, OR 97214



GENERAL NOTES - EXTERIOR ELEVATIONS

1. REF CIVIL DRAWINGS FOR GRADING.

- 2. REF A-300 DRAWINGS FOR ADDITIONAL EXTERIOR DETAILS NOT REFERENCED ON THIS SHEET.
- 3. REF A-600 DRAWINGS FOR EXTERIOR FRAME TYPES.

- 5. REF A-900 FOR MATERIAL SPECIFICATIONS



DATE 04/28/2023 SCALE As indicated DRAWING TITLE **EXTERIOR ELEVATIONS**

LEVEL DEVELOPMENT 29690 SW Town Center Loop W Wilsonville, OR 97070 ISSUANCE LAND USE REVIEW

PROJECT NUMBER

02219

LEVEL WTC MULTIFAMILY

KEY PLAN - (NTS)

REVISION NO.

DATE

NOT FOR CONSTRUCTION

STAMP

CONSULTANT

ARCHITECTS HACKER



GENERAL NOTES - EXTERIOR ELEVATIONS

- 3. REF A-600 DRAWINGS FOR EXTERIOR FRAME TYPES.



PROJECT NUMBER date 04/28/2023 scale As indicated DRAWING TITLE **EXTERIOR ELEVATIONS**

LEVEL DEVELOPMENT 29690 SW Town Center Loop W Wilsonville, OR 97070 ISSUANCE

LAND USE REVIEW

LEVEL WTC MULTIFAMILY

KEY PLAN - (NTS)

REVISION NO.


DATE

NOT FOR CONSTRUCTION

STAMP

CONSULTANT

ARCHITECTS HACKER





SCALE 1/8" = 1'-0" DRAWING TITLE **BUILDING FACADE &** WINDOW AREA

ISSUANCE LAND USE REVIEW PROJECT NUMBER 02219 DATE 04/28/2023

LEVEL DEVELOPMENT 29690 SW Town Center Loop W Wilsonville, OR 97070



KEY PLAN - (NTS)

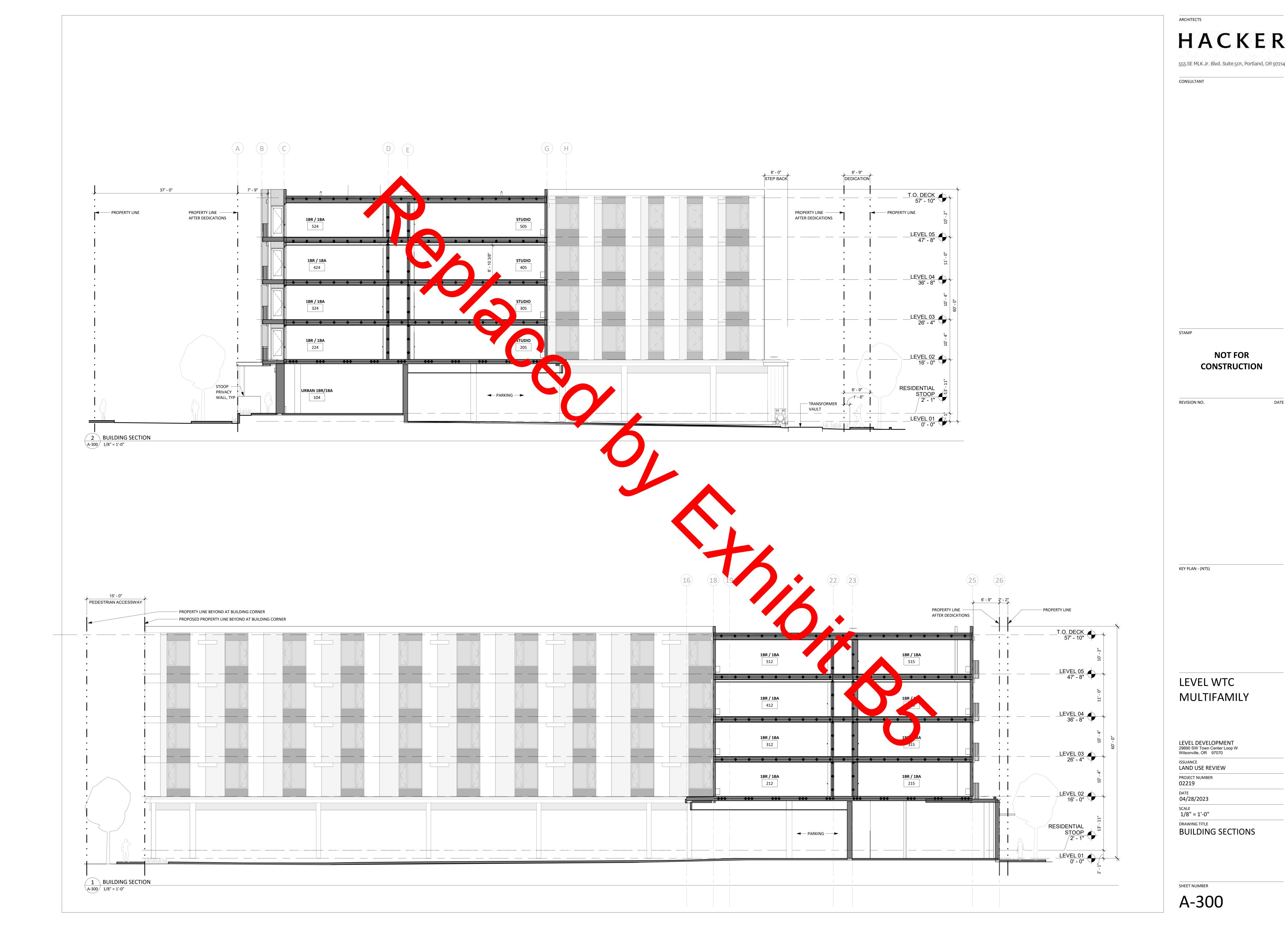
REVISION NO.

STAMP

NOT FOR CONSTRUCTION

DATE

CONSULTANT





DRAWING TITLE **BUILDING SECTIONS**

ISSUANCE LAND USE REVIEW PROJECT NUMBER 02219 DATE 04/28/2023 SCALE 1/8" = 1'-0"

LEVEL DEVELOPMENT 29690 SW Town Center Loop W Wilsonville, OR 97070

LEVEL WTC MULTIFAMILY

KEY PLAN - (NTS)

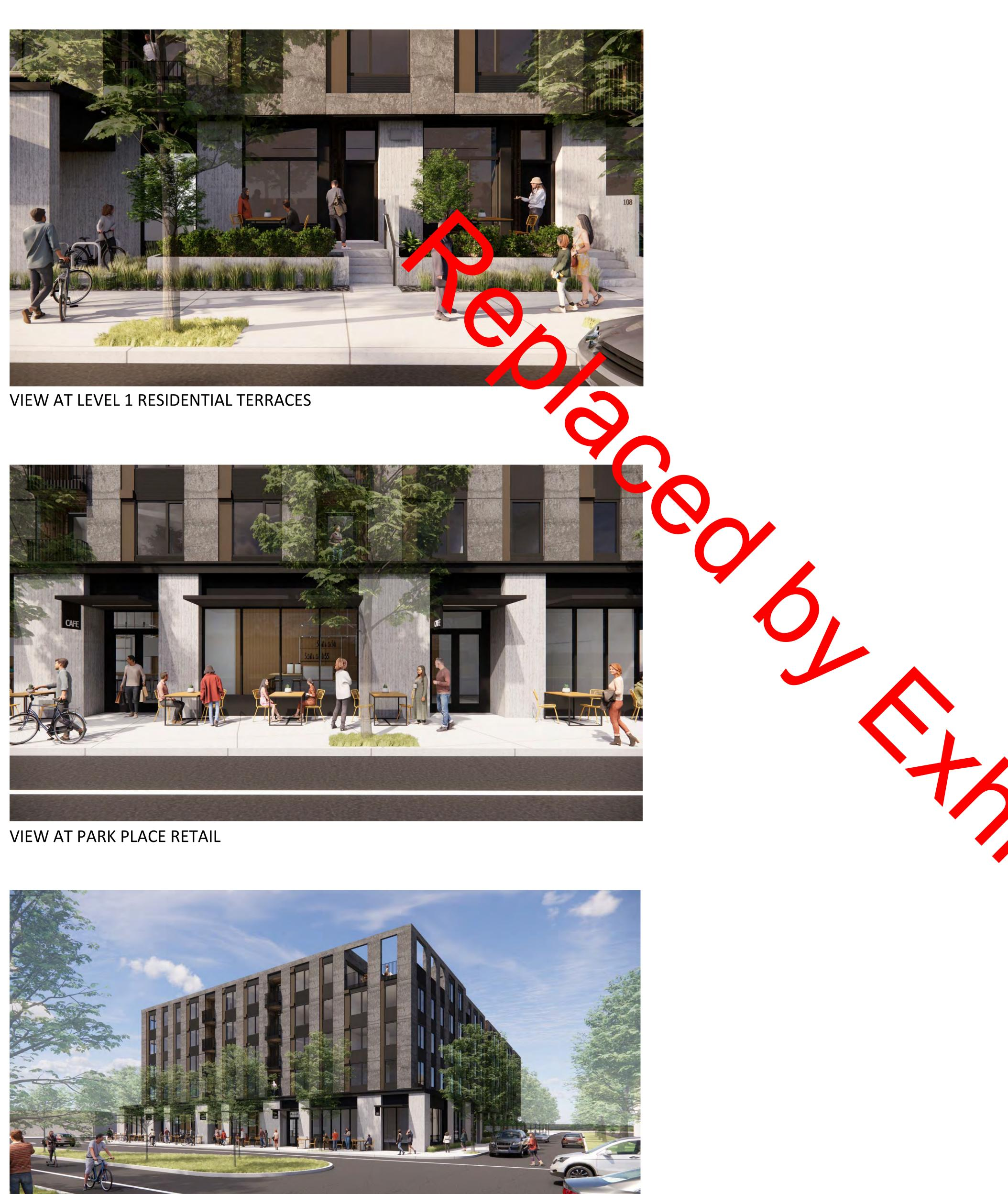
REVISION NO.

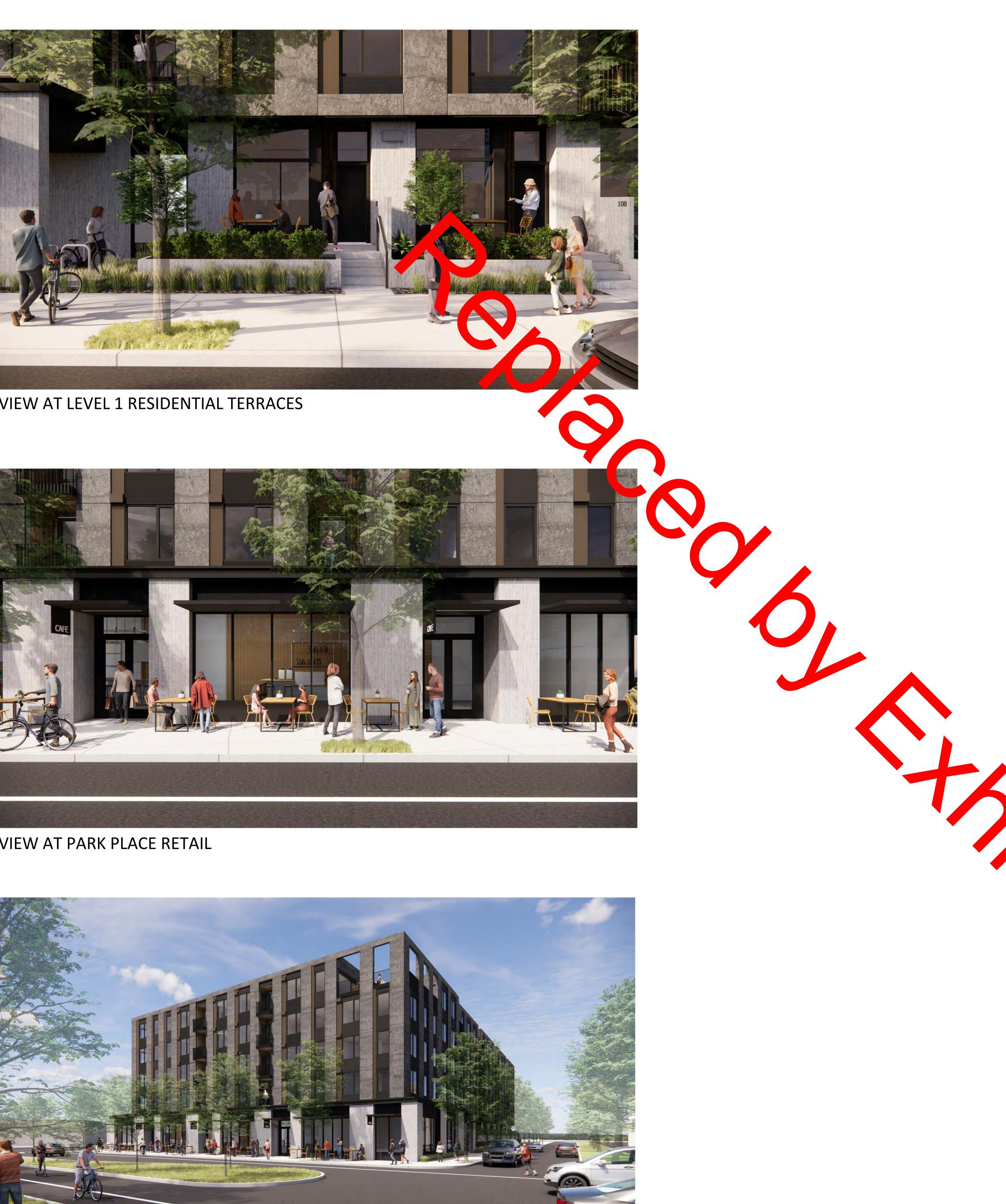
DATE

NOT FOR CONSTRUCTION

STAMP

CONSULTANT







NORTHEAST CORNER VIEW

MATERIAL LEGEND



FCP 1A: FIBER CEMENT PANEL FINISH: BROWN BOD: CEMBRIT PATINA ROUGH OR SIMILAR FINISH: BROWN 8MM THICK, 4' X 10' PANEL SIZE




FCP 3: FIBER CEMENT PANEL BOD: JAMES HARDIE SOLID SOFFIT PANEL OR SIMILAR FINISH: BLACK 8MM THICK, 4' X 10' PANEL SIZE



FCP-1 FIBER CEMENT PANEL FACE FASTENED BOD: CEMBRIT PATINA ROUGH OR SIMILAR FINISH: P-070 PATINA FLINT 8MM THICK, 4' X 10' PANEL SIZE



FCP-1 ALT 1 FIBER CEMENT LAP SIDING BLIND NAILED BOD: HARDIE ARTISAN LAP SIDING OR SIMILAR FINISH: CHARCOAL .625" THICK, 5 1/4" WIDE, 4" EXPOSED FACE



FCP-1 : DETAIL VIEW



FCP-1: DETAIL VIEW



STL GUARDRAIL STEEL SLAT GUARDRAILS FINISH: BLACK PAINTED PICKET DIMENSIONS: 1/2" THICK X 2" DEEP

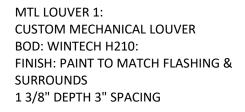


STL ART SCREEN: DETAIL VIEW CUSTOM ILLUSTRATION, PERFORATED OR LASER-CUT IN STEEL - FINISH T.B.D.



STL ART SCREEN: DETAIL VIEW CUSTOM ILLUSTRATION, PERFORATED OR LASER-CUT IN STEEL - FINISH T.B.D.







COMPOSITE SID VERTICAL T&G C BOD: RESYSTA SI **IPOSITE** FINISH: ARTISTRY GRAINED CEDAR RCL DIMENSION: 4" WIDE PROFILE




VYL WDW 1 VINYL WINDOWS, FIXED, CASEMENT AND DOORS BOD: VPI ENDURANCE OR SIMILAR FINISH: BLACK EXTERIOR, WHITE INTERIOR DIMENSION: 2 -1/2" X 3"



GFRC 1: DETAIL VIEW GLASSFIBER REINFORCED CONCRETE PANEL BOD: RIEDER CONCRETE SKIN FINISH: LUMBER, SILVERGREY, FERRO 4'-11" X 14'-4" PANEL SIZE



STOREFRONT SYS 1 ALUMINUM STOREFRONT GLAZING SYSTEM BOD: KAWNEER TRIFAB VERSAGLAZE 451T FINISH: ANODIZED BLACK DIMENSION: 2"X6"



MTL PNL -1 COMPOSITE METAL PANEL BOD: LAMINATORS INC 'OMEGALITE' ROUTE & RETURN FINISH: CUSTOM BLACK, SMOOTH



GFRC 1: DETAIL VIEW



MTL LOUVER 2: CUSTOM MECHANICAL LOUVER FINISH: ANODIZED BLACK TO MATCH STOREFRONT



DRAWING TITLE **RENDERINGS AND** EXTERIOR MATERIALS

ISSUANCE LAND USE REVIEW PROJECT NUMBER 02219 DATE 04/28/2023 SCALE

LEVEL DEVELOPMENT 29690 SW Town Center Loop W Wilsonville, OR 97070



KEY PLAN - (NTS)

REVISION NO.

DATE

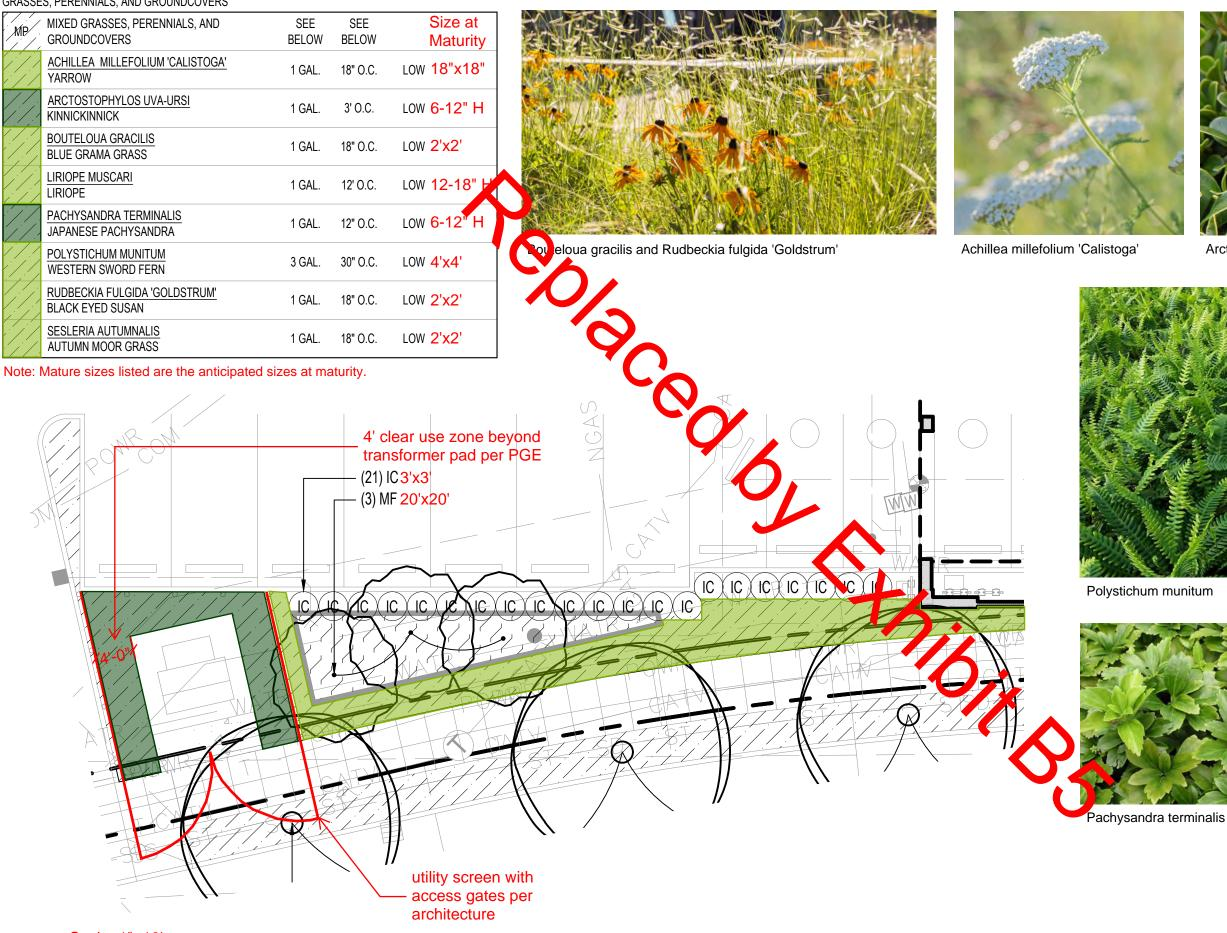
NOT FOR CONSTRUCTION

STAMP

CONSULTANT

ARCHITECTS HACKER

GRASSES, PERENNIALS, AND GROUNDCOVERS



Scale: 1"=10'



Arctostaphylos uva-ursi





Sesleria autumnalis





Liriope muscari