TL 7200, 7290, 7300, 7400, 7500 & 7600, TOWNSHIP 3 SOUTH, RANGE 1 WEST, SECTION 15 W.M.

CITY OF WILSONVILLE, OREGON

APPLICANT:

POLYGON WLH, LLC 109 E. 13TH ST. VANCOUVER, WA 98660 [P] 503-221-1920 CONTACT: JASON BAKER

PLANNER:

PACIFIC COMMUNITY DESIGN, INC 12564 SW MAIN STRET TIGARD, OR 97223 [P] 503-941-9484 CONTACT: STACY CONNERY, AICP

CIVIL ENGINEER:

PACIFIC COMMUNITY DESIGN, INC 12564 SW MAIN STREET TIGARD, OR 97223 [P] 503-941-9484 CONTACT: JESSIE KING, PE

SURVEYOR:

PACIFIC COMMUNITY DESIGN, INC 12564 SW MAIN STREET TIGARD, OR 97223 [P] 503-941-9484 CONTACT: TRAVIS JANSEN, PLS, PE

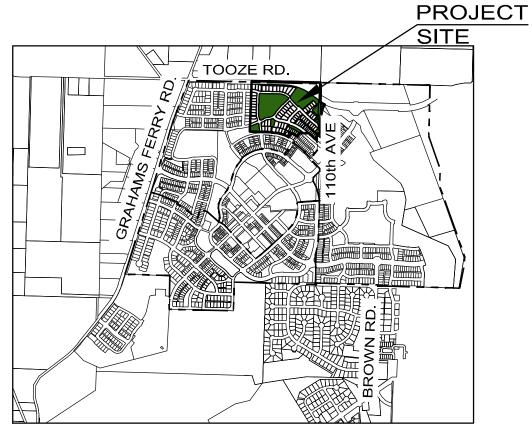
LANDSCAPE ARCHITECT:

PACIFIC COMMUNITY DESIGN, INC 12564 SW MAIN STREET TIGARD, OR 97223 [P] 503-941-9484 CONTACT: KERRY LANKFORD, RLA

GEOTECHNICAL ENGINEER:

GEODESIGN, INC. 15575 SW SEQUOIA PARKWAY, SUITE 100 PORTLAND, OR 97224 [P] 503-968-8787 CONTACT: SHAWN DIMKE, PE





VICINITY MAP

UTILITIES & SERVICES:

WATER: CITY OF WILSONVILLE
STORM: CITY OF WILSONVILLE
SEWER: CITY OF WILSONVILLE

POWER: PORTLAND GENERAL ELECTRIC NORTHWEST NATURAL

FIRE: TUALATIN VALLEY FIRE & RESCUE

POLICE: CLACKAMAS COUNTY SHERIFF

SCHOOL: WEST LINN / WILSONVILLE SCHOOL DISTRICT 3JT

PARKS: CITY OF WILSONVILLE

PHONE: FRONTIER

WASTE DISPOSAL: UNITED DISPOSAL SERVICE CABLE: COMCAST

BENCHMARK:

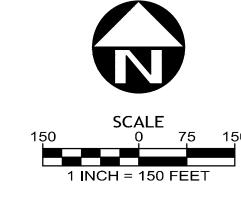
OREGON STATE PLANE COORDINATE 5818 LOCATED IN MONUMENT BOX IN CENTERLINE OF TOOZE ROAD .2 MILES WEST OF 110TH.

ELEVATION DATUM: NAVD 88, ELEVATION = 202.991

SHEET INDEX:

- 1 COVER SHEET
- L1 STREET TREE PLANTING PLAN
- L2 PLANTING LEGEND & DETAILS

 CAVALLO PARK LAYOUT PLANT
- L3 CAVALLO PARK LAYOUT PLAN
- L4 CAVALLO PARK PLANTING PLAN
- L5 OPEN SPACE PLANTING PLAN
 L6 OPEN SPACE PLANTING PLAN
- L7 OPEN SPACE PLANTING PLAN
- L8 DETAILS
- L9 DETAILS







POLYGON NW COMPANY



GEODESIGN, INC

REVISIONS
DATE DESCRIPTION

Final Development Plan

PDP 5N CLERMONT

> COVER SHEET

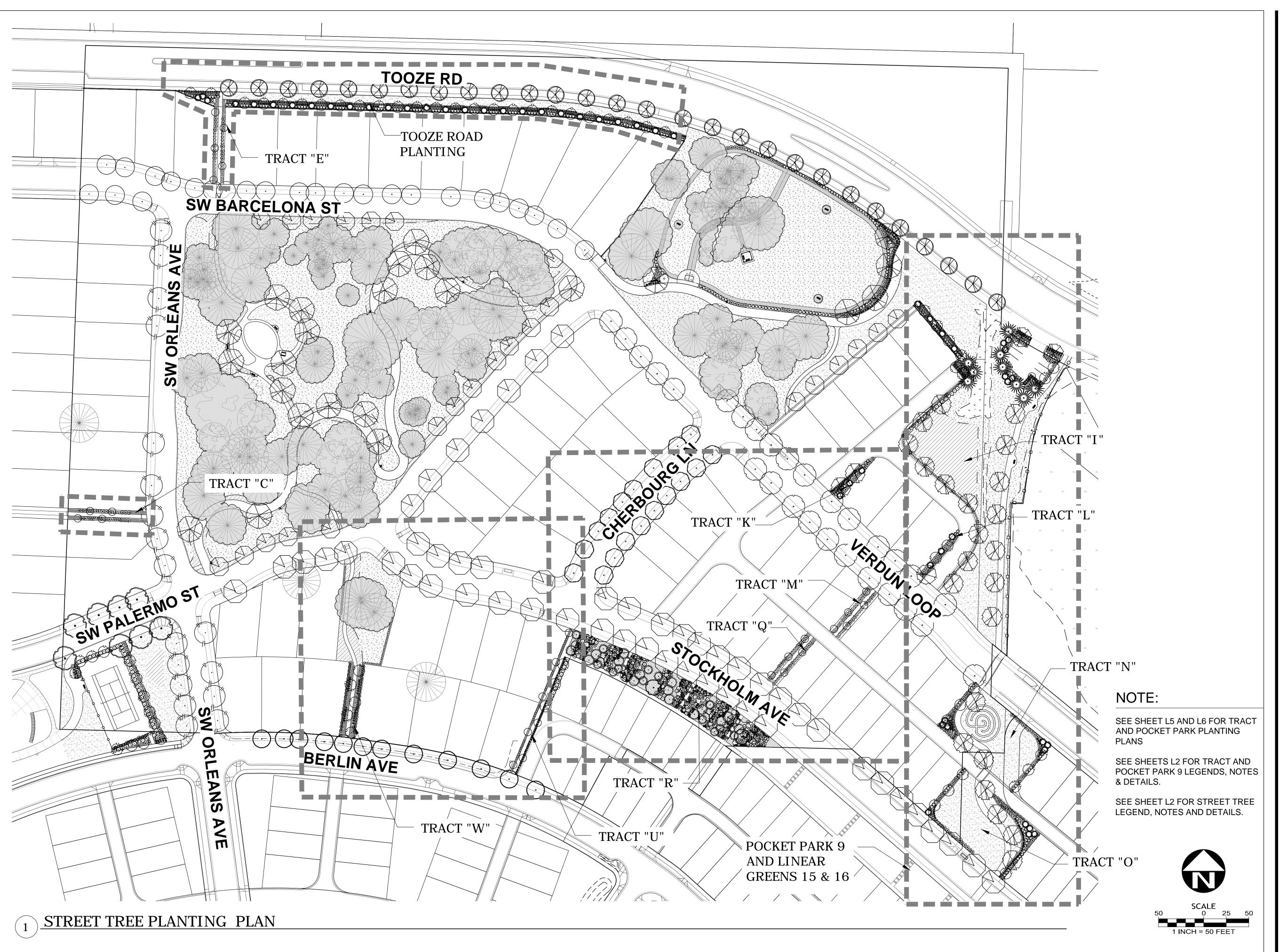
City of Wilsonville

PROJECT NUMBER:

2ND SUBMITTAL DATE 9/28/2018

1

ELEVATION DATUM: NAVD 88





09/28/2018

ATE:

REVISIONS

NO. DATE DESCRIPTION

PDP 5N

CLERMONT

AT VILLEBOIS

Final
Development
Plan

STREET TREE
PLANTING
PLAN

PROJECT NO.: TYPE: REVIEWED BY: 395-079 PLANNING JJK

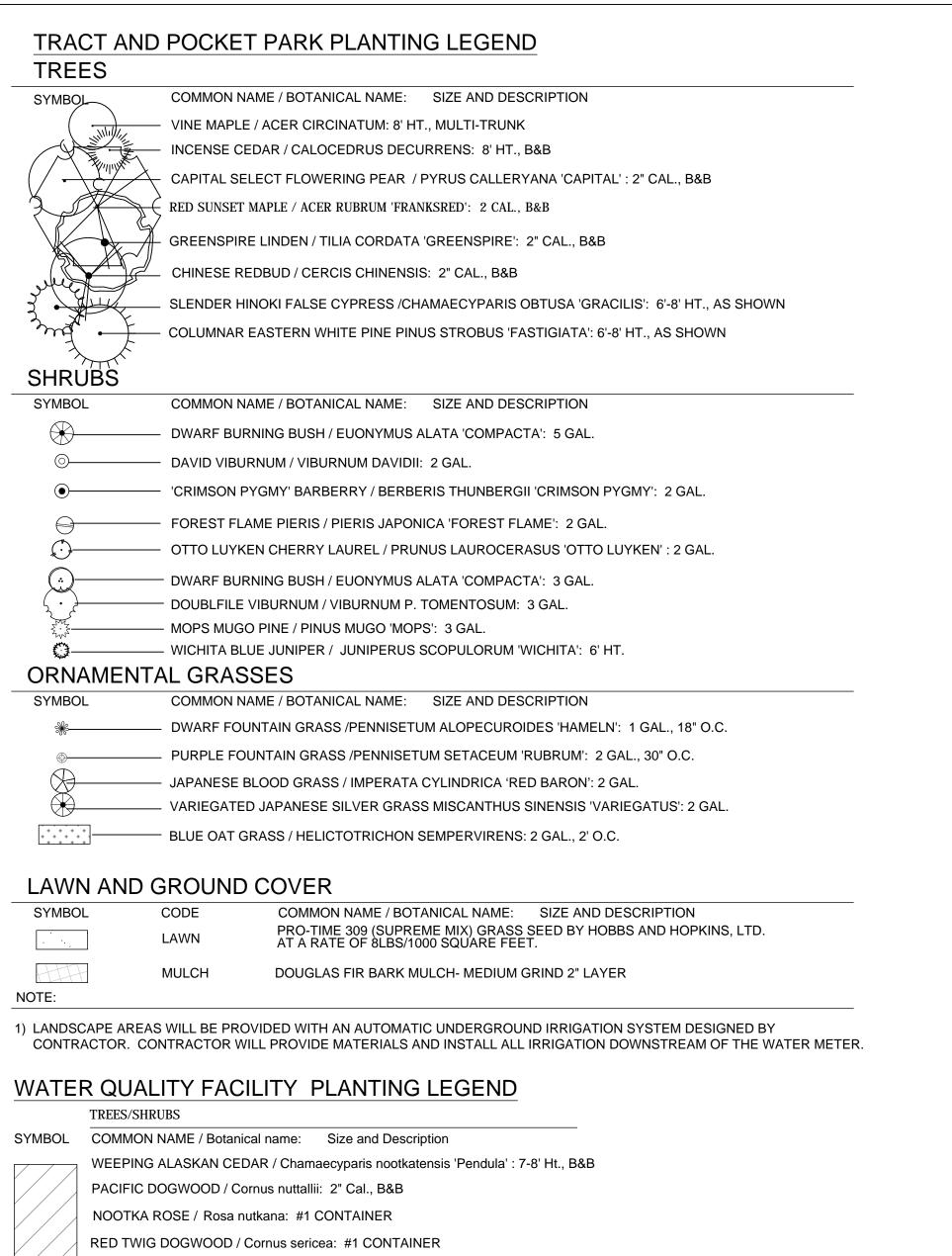
L1

STREET TREE LEGEND:

QTY.	SYMBOL	BOTANICAL NAME /	SIZE	SPACING
12	(x	– WHITE OAK Quercus ALBA	2" cal., B&B	30' o.c.
29		– AUTUMN APPLAUSE ASH Fraxinus americana 'Autumn Applause'	2" cal., B&B	30' o.c.
52		– ACER x FREEMANII 'AUTUMN BLAZE' Autumn Blaze Maple	2" cal., B&B	30' o.c.
18		– ZELKOVA SERR. 'GREEN VASE' Green Vase Zelkova	2" cal., B&B	30' o.c.
28		— RED OAK Quercus rubra	2 1/2" cal., B&B	40' o.c.
8		QUERCUS ROBUREnglish Oak	2" cal., B&B	30' o.c.
25		FAGUS SYLVATICAEuropean Beech	2 " cal., B&B	30' o.c.
17	×	YELLOWWOODCLADRASTIS KENTUKEA	2 " cal., B&B	30' o.c.

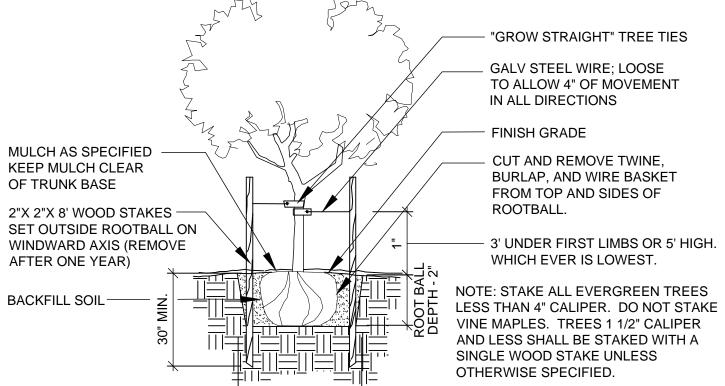
GENERAL NOTES: LANDSCAPE PLAN

- 1. THE CONTRACTOR SHALL VERIFY WITH OWNER AND UTILITY COMPANIES THE LOCATIONS OF ALL UTILITIES PRIOR TO CONSTRUCTION. THE CONTRACTOR SHALL DETERMINE IN THE FIELD THE ACTUAL LOCATIONS AND ELEVATIONS OF ALL EXISTING UTILITIES WHETHER SHOWN ON THE PLANS OR NOT. THE CONTRACTOR SHALL CALL UTILITY PROTECTION SERVICE 72 HOURS PRIOR TO CONSTRUCTION.
- 2. THE CONTRACTOR SHALL EXAMINE FINISH SURFACE, GRADES, TOPSOIL QUALITY AND DEPTH. DO NOT START ANY WORK UNTIL
- UNSATISFACTORY CONDITIONS HAVE BEEN CORRECTED. VERIFY LIMITS OF WORK BEFORE STARTING.
- 3. CONTRACTOR TO REPORT ALL DAMAGES TO EXISTING CONDITIONS AND INCONSISTENCIES WITH PLANS TO ODR.
- 4. ALL PLANT MASSES TO BE CONTAINED WITHIN A BARK MULCH BED, UNLESS NOTED OTHERWISE.
- 5. BED EDGE TO BE NO LESS THAN 12" AND NO MORE THAN 18" FROM OUTER EDGE OF PLANT MATERIAL BRANCHING. WHERE GROUND-COVER OCCURS, PLANT TO LIMITS OF AREA AS SHOWN.
- 6. CONTRACTOR SHALL MAINTAIN POSITIVE DRAINAGE IN ALL LANDSCAPE BEDS AND ALL LAWN AREAS.
- 7. CONTRACTOR TO FINE GRADE AND ROCK-HOUND ALL TURF AREAS PRIOR TO SEEDING, TO PROVIDE A SMOOTH AND CONTINUAL SURFACE, FREE OF IRREGULARITIES (BUMPS OR DEPRESSIONS) & EXTRANEOUS MATERIAL OR DEBRIS.
- 8. QUANTITIES SHOWN ARE INTENDED TO ASSIST CONTRACTOR IN EVALUATING THEIR OWN TAKE-OFFS AND ARE NOT GUARANTEED AS ACCURATE REPRESENTATIONS OF REQUIRED MATERIALS. THE CONTRACTOR SHALL BE RESPONSIBLE FOR HIS BID QUANTITIES AS REQUIRED BY THE PLANS AND SPECIFICATIONS. IF THERE IS A DISCREPANCY BETWEEN THE NUMBER LABELED ON THE PLANT TAG AND THE QUANTITY OF GRAPHIC SYMBOLS SHOWN, THE GRAPHIC SYMBOL QUANTITY SHALL GOVERN.
- 9. COORDINATE LANDSCAPE INSTALLATION WITH INSTALLATION OF UNDERGROUND SPRINKLER AND DRAINAGE SYSTEMS. 10. WITH THE EXCEPTION OF THOSE TREES INDICATED ON THE TREE REMOVAL PLAN, CONTRACTOR SHALL NOT REMOVE ANY TREES DURING CONSTRUCTION WITHOUT THE EXPRESS WRITTEN CONSENT OF THE ODR. EXISTING VEGETATION TO REMAIN SHALL BE PROTECTED AS
- 11. WHERE PROPOSED TREE LOCATIONS OCCUR UNDER EXISTING OVERHEAD UTILITIES OR CROWD EXISTING TREES, NOTIFY ODR TO ADJUST
- 12. LANDSCAPE MAINTENANCE PERIOD BEGINS IMMEDIATELY AFTER THE COMPLETION OF ALL PLANTING OPERATIONS AND WRITTEN NOTIFICATION TO THE ODR. MAINTAIN TREES, SHRUBS, LAWNS AND OTHER PLANTS UNTIL FINAL ACCEPTANCE OR 90 DAYS AFTER NOTIFICATION AND ACCEPTANCE, WHICHEVER IS LONGER.
- 13. REMOVE EXISTING WEEDS FROM PROJECT SITE PRIOR TO THE ADDITION OF ORGANIC AMENDMENTS AND FERTILIZER. APPLY AMENDMENTS AND FERTILIZER PER THE RECOMMENDATIONS OF THE SOIL ANALYSIS FROM THE SITE.
- 14. BACK FILL MATERIAL FOR TREE AND SHRUB PLANTING SHALL CONTAIN: ONE PART FINE GRADE COMPOST TO ONE PART TOPSOIL BY VOLUME, BONE MEAL PER MANUFACTURE'S RECOMMENDATION, AND SLOW RELEASE FERTILIZER PER MANUFACTURER'S RECOMMENDATION.
- 15. GROUND COVERS AND PERENNIALS SHALL BE PLANTED WITH A MAXIMUM 2 INCH COVER OF BARK MULCH WITH NO FOLIAGE COVERED. 16. CONTRACTOR SHALL OBTAIN WRITTEN APPROVAL FOR ALL PLANT MATERIAL SUBSTITUTIONS FROM THE LANDSCAPE ARCHITECT PRIOR TO INSTALLATION. PLANT SUBSTITUTIONS WITHOUT PRIOR WRITTEN APPROVAL THAT DO NOT COMPLY WITH THE DRAWINGS AND SPECIFICATIONS MAY BE REJECTED BY THE LANDSCAPE ARCHITECT AT NO COST TO THE OWNER. THESE ITEMS MAY BE REQUIRED TO BE
- REPLACED WITH PLANT MATERIALS THAT ARE IN COMPLIANCE WITH THE DRAWINGS. 17. ALL PLANT MATERIALS SHALL BE NURSERY GROWN WITH HEALTHY ROOT SYSTEMS AND FULL BRANCHING, DISEASE AND INSECT FREE AND WITHOUT DEFECTS SUCH AS SUN SCALD, ABRASIONS, INJURIES AND DISFIGUREMENT.
- 18. ALL PLANT MATERIAL SHALL BE INSTALLED AT THE SIZE AND QUANTITY SPECIFIED. THE LANDSCAPE ARCHITECT IS NOT RESPONSIBLE FOR SUB-STANDARD RESULTS CAUSED BY REDUCTION IN SIZE AND/OR QUANTITY OF PLANT MATERIALS.



KELSEY DOGWOOD / Cornus sericea 'Kelseyi': #1 CONTAINER SNOWBERRY / Symphorocarpus alba: #1 CONTAINER "WET/MOIST" AREA PLUGS: (4" PLUGS @ 12" O.C.) SLOUGH SEDGE / Carex obnupta 34% SOFT RUSH / Juncus tenius 33% SMALL FRUITED BULRUSH / Scirpus microcarpus 33%

L2

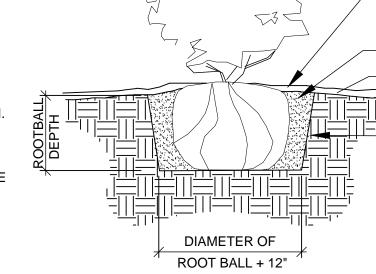


DIAMETER OF

ROOTBALL + 12"

TREE STAKING DETAIL

SCALE: N.T.S



MULCH AS SPECIFIED, KEEP MULCH CLEAR OF SHRUB STEM BASE **BACKFILL SOIL** FINISHED GRADE

> SCARIFY EDGES AND BOTTOM OF HOLE

> > L2

SHRUB PLANTING DETAIL

SCALE: N.T.S

Pacific Community Design 12564 SW Main Street Tigard, OR 97223 [T] 503-941-9484

REVISIONS

09/28/2018

NO. DATE DESCRIPTION

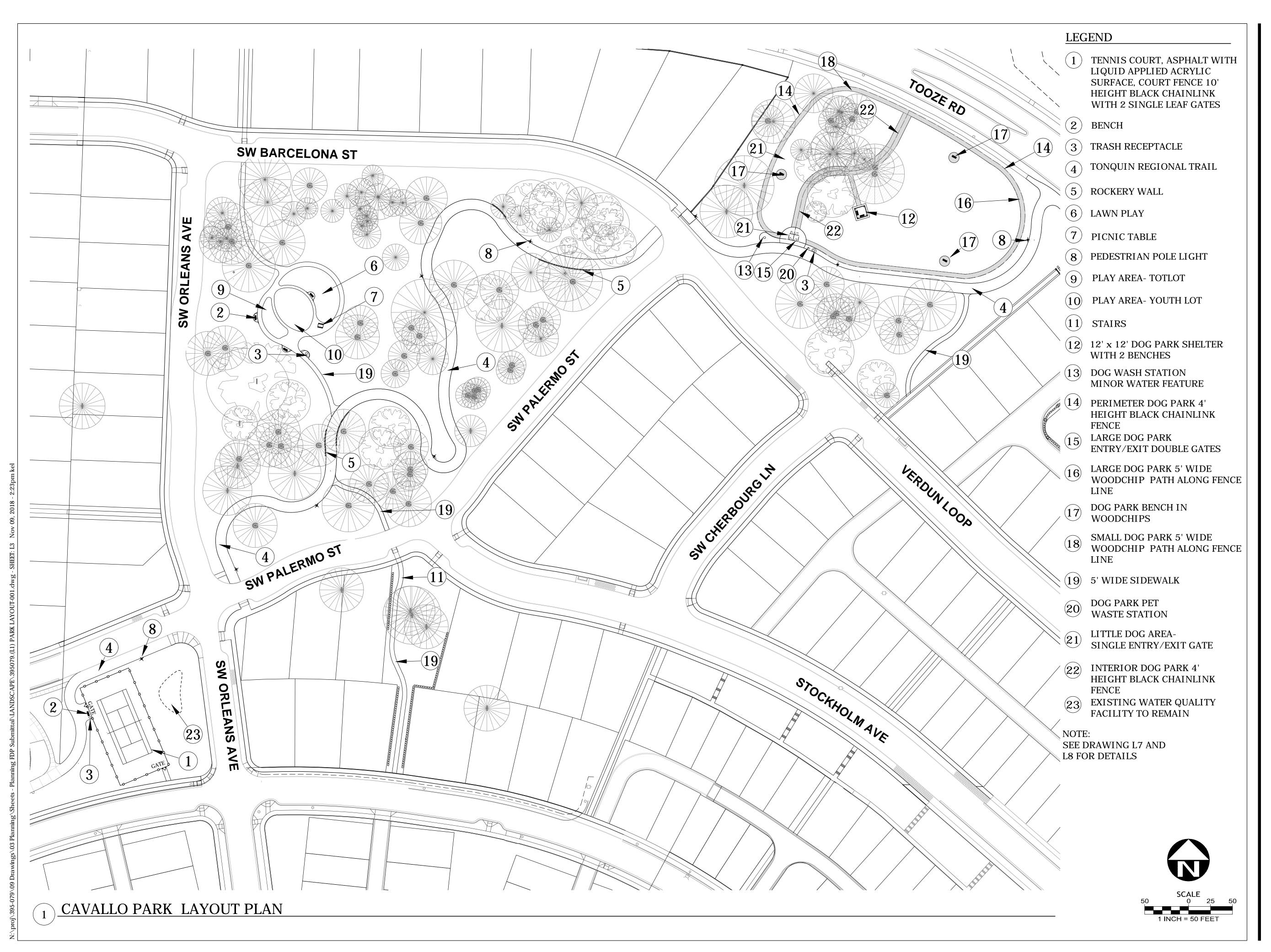
PDP 5N **CLERMONT** AT VILLEBOIS

Final Development Plan **PLANTING LEGEND AND** PLANTING DETAILS

PROJECT NO .: TYPE: **REVIEWED BY:**

395-079

PLANNING





DATE:

REVISIONS

09/28/2018

NO. DATE DESCRIPTION

PDP 5N

CLERMONT

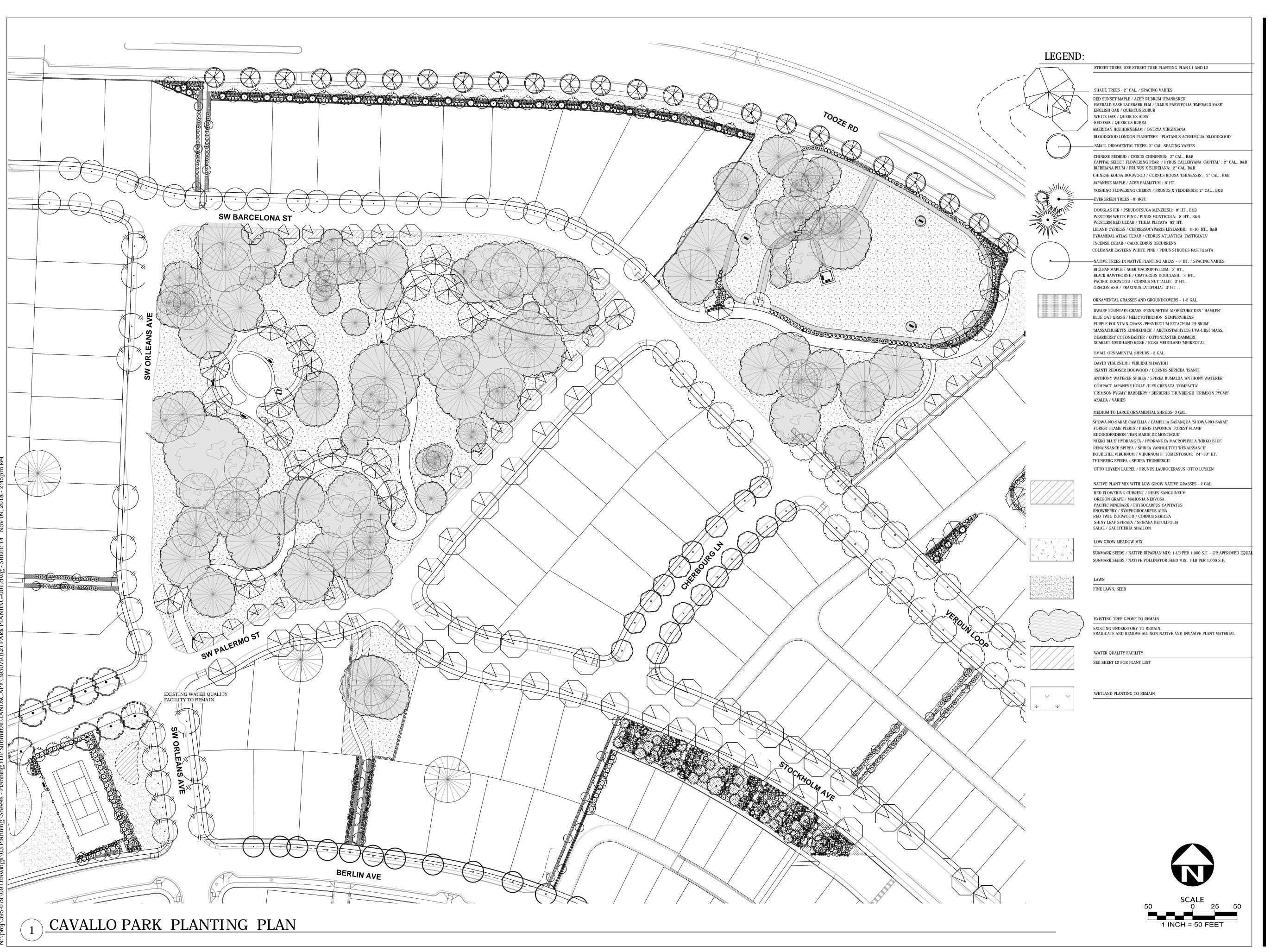
AT VILLEBOIS

Final
Development
Plan

CAVALLO PARK
LAYOUT
PLAN

PROJECT NO.: TYPE: REVIEWED BY: 395-079 PLANNING JJK

L3





REVISIONS

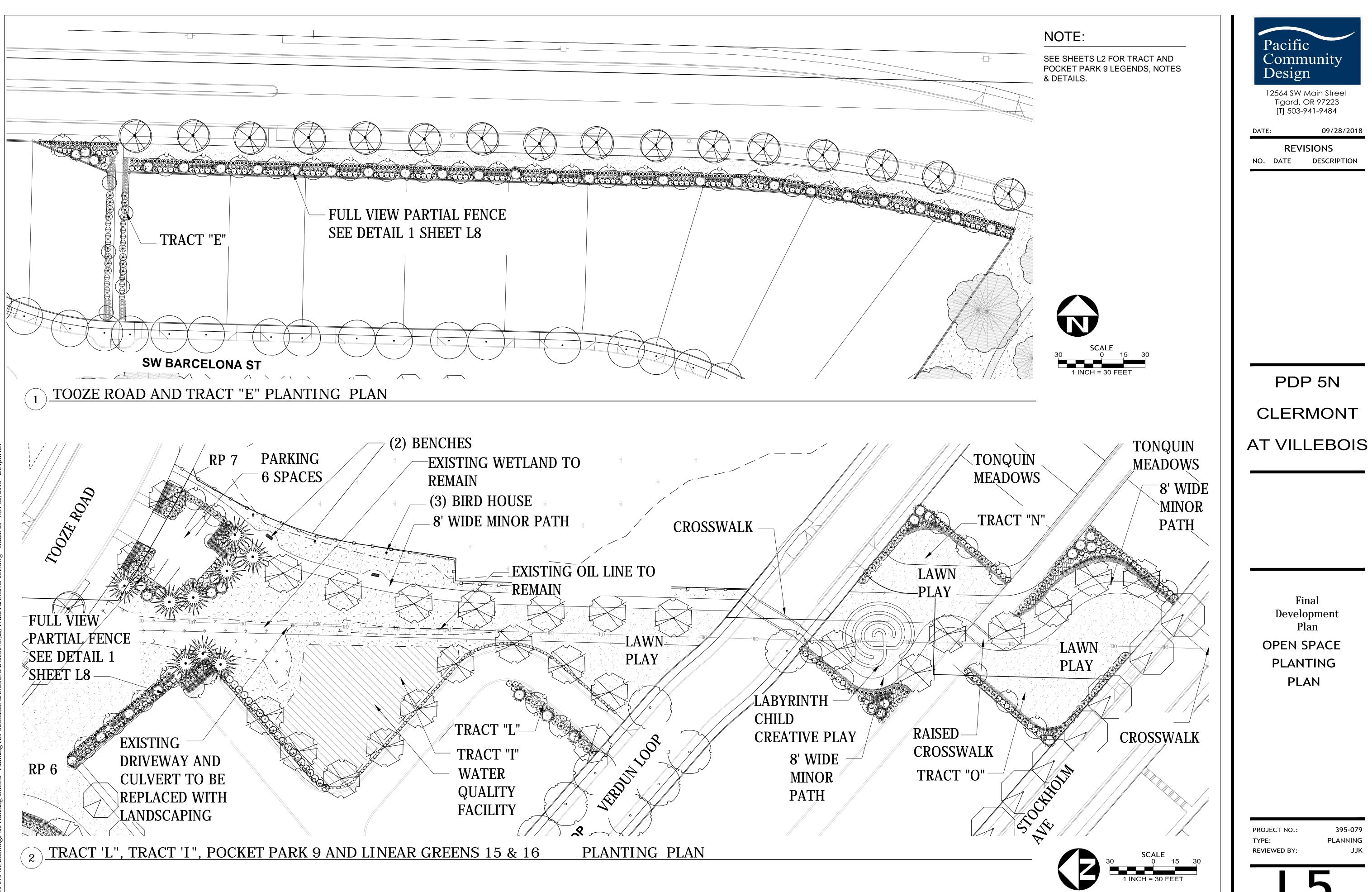
NO. DATE DESCRIPTION

09/28/2018

PDP 5N CLERMONT AT VILLEBOIS

Final Development Plan CAVALLO PARK **PLANTING PLAN**

PROJECT NO.: **REVIEWED BY:**





09/28/2018

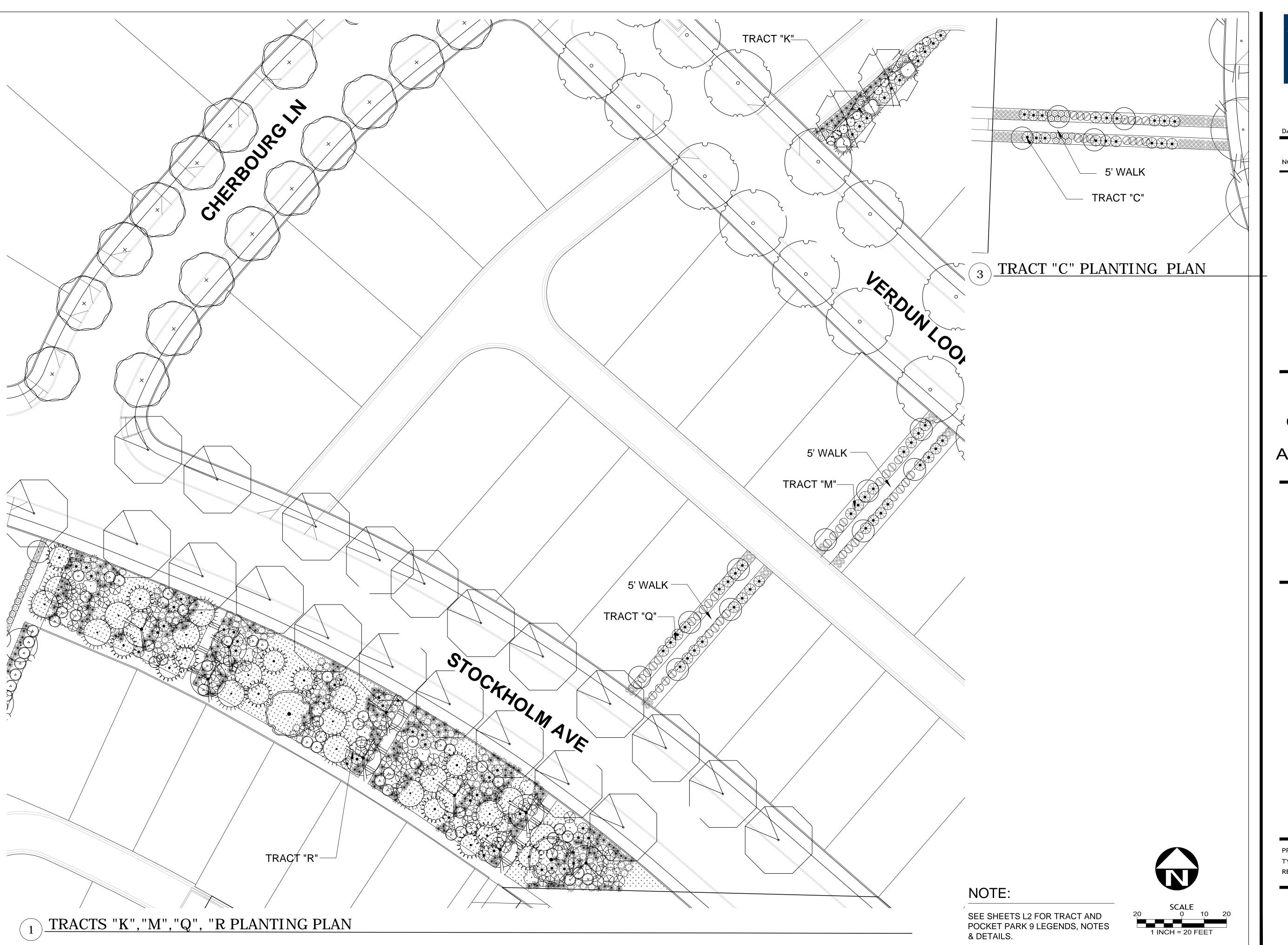
REVISIONS

NO. DATE DESCRIPTION

PDP 5N **CLERMONT**

Final Development Plan **OPEN SPACE PLANTING** PLAN

PROJECT NO.: REVIEWED BY:





ATE: 09/28/2018

REVISIONS

NO. DATE DESCRIPTION

PDP 5N

CLERMONT

AT VILLEBOIS

Final
Development
Plan

OPEN SPACE
PLANTING
PLAN

PROJECT NO.: TYPE: REVIEWED BY: 395-07° PLANNINO JJI

L6



DATE:

09/28/2018

REVISIONS

NO. DATE DESCRIPTION

PDP 5N CLERMONT

AT VILLEBOIS

Final
Development
Plan

OPEN SPACE
PLANTING
PLAN

PROJECT NO.: TYPE: REVIEWED BY: 395-079 PLANNING JJK

L7

NOTE:

SEE SHEETS L2 FOR TRACT AND POCKET PARK 9 LEGENDS, NOTES & DETAILS.

URBAN / GREENWAY BENCH MANUFACTURER: LANDSCAPE FORMS MODEL: THE PLAINWELL SERIES FINISH: IPE WOOD, METAL: BLACK POWDERCOATED SIZE: 72" LENGTH

BENCH DETAIL

PICNIC TABLE

SCALE: N.T.S

MANUFACTURER: TIMBERFORM

PICNIC TABLE

MODEL: ARBOR PICNIC TABLE WITH SEATS, MODEL 2242-6

FINISH: SEASONED DOUGLAS FIR, CLEAR PRESERVATIVE

SIZE: LENGTH 5'-10" WIDTH 5'-7", HEIGHT 2'-6"

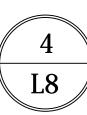
SCALE: N.T.S



LABYRINTH CHILD CREATIVE PLAY

SCALE: N.T.S

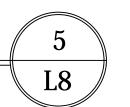
L8



STONE VENEER MANUFACTURE: CULTURED STONE SUPPLIER: MUTUAL MATERIALS MATERIAL: CHARDONNAY OLD COUNTRY FIELD STONE

CULTURED STONE VENEER

SCALE: N.T.S

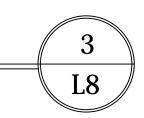




TRASH RECEPTACLE MANUFACTURER: LANDSCAPE FORMS MODEL: THE PLAINWELL LITTER RECEPTACLE FINISH: IPE WOOD, METAL: BLACK POWDERCOATED SIZE: 30" DIAMETER, 38" HEIGHT, 35 GALLON CAPACITY

TRASH RECEPTACLE

SCALE: N.T.S

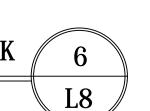


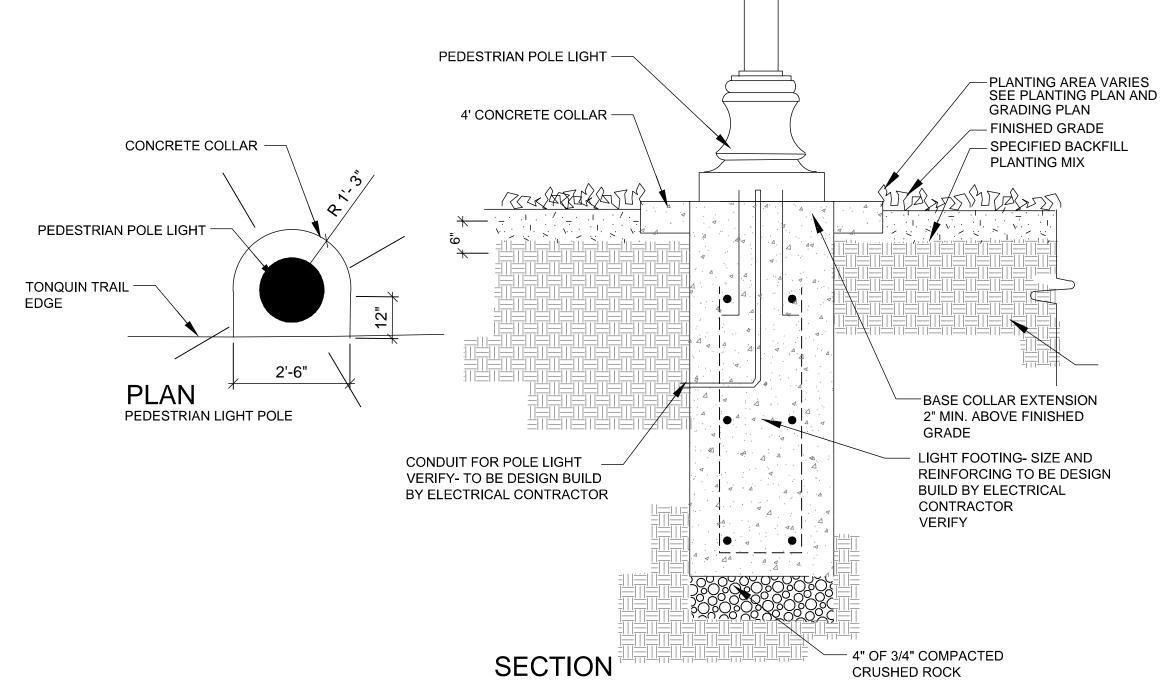
L8



DOG WASH STATION MINOR WATER FEATURE-DOG PARK

SCALE: N.T.S



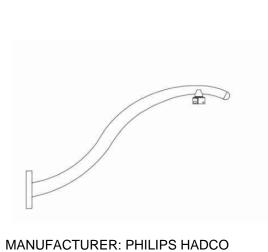




PEDESTRIAN LIGHT POLE

NORTHERN ILLUMINATION

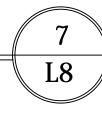
FERRY ROAD, PORTLAND 503-226-3633



URBAN LUMINARE: WESTBROOK CXF14 POLE: 13' DECORATIVE CAST ALUMINUM ARM: SINGLE (HFP710) FOOTING: AB CHANCE - C11242NG4TK W/ROUND MOUNTING PLATE FINISH: BLACK DARK SKY FRIENDLY 17400 SW UPPER BOONES PROVIDE AUTO PROFILE DIMMING - COORDINATE PROFILE WITH CITY OF WILSONVILLE AND MANUFACTURE

DARK SKY FRIENDLY PEDESTRIAN POLE LIGHT


SCALE: N.T.S





PET WASTE STATION SIGN AND POST MANUFACTURER: PET WASTE ELIMINATOR POST MODEL: STEEL SIGN POST 8' HT. COLOR: GREEN SIGN MODEL: PLEASE CLEAN UP AFTER

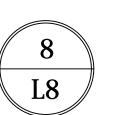
YOUR PET MODEL: STARTER, INCLUDES PET WASTE BAGS AND DISPENSER





PET WASTE STATION

SCALE: N.T.S





12564 SW Main Street Tigard, OR 97223 [T] 503-941-9484

09/28/2018

REVISIONS

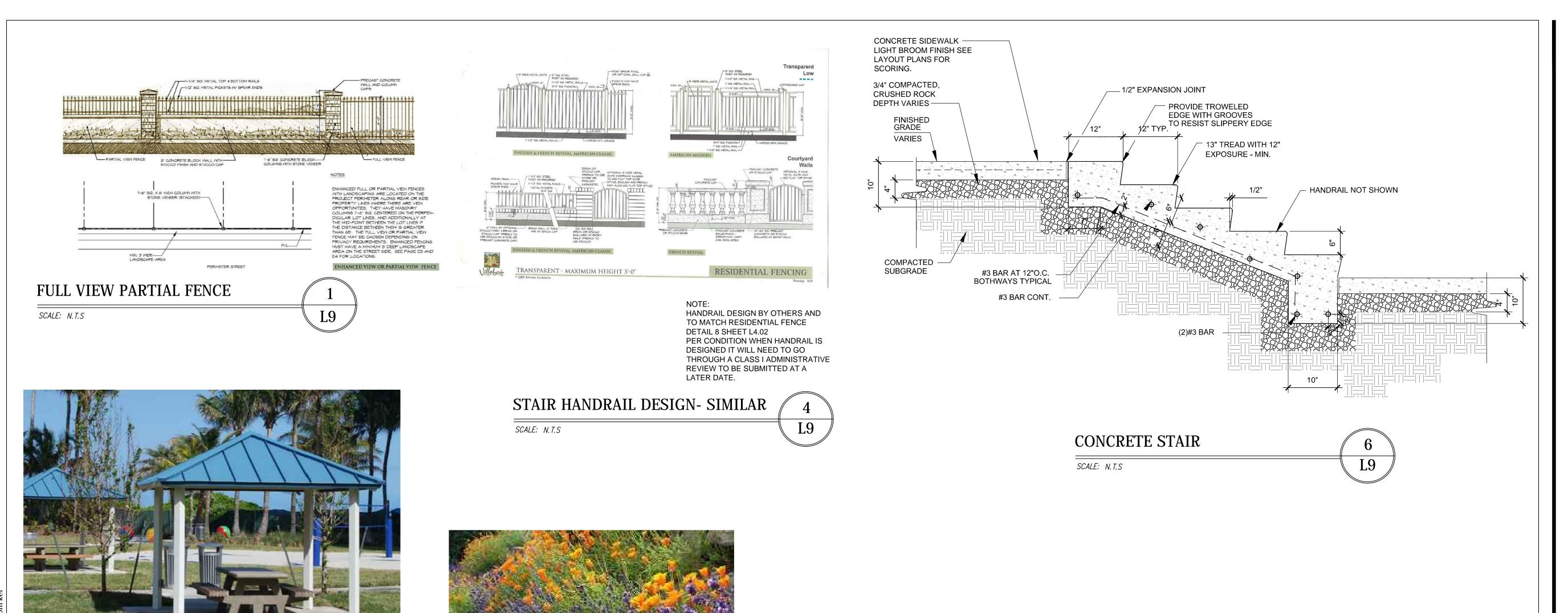
NO. DATE DESCRIPTION

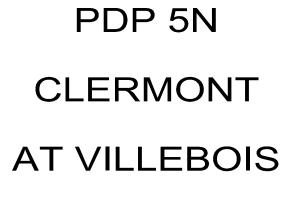
PDP 5N **CLERMONT** AT VILLEBOIS

> Final Development Plan **DETAILS**

PROJECT NO.: TYPE: **REVIEWED BY:**

395-079 PLANNING





Pacific

Community Design

12564 SW Main Street

Tigard, OR 97223

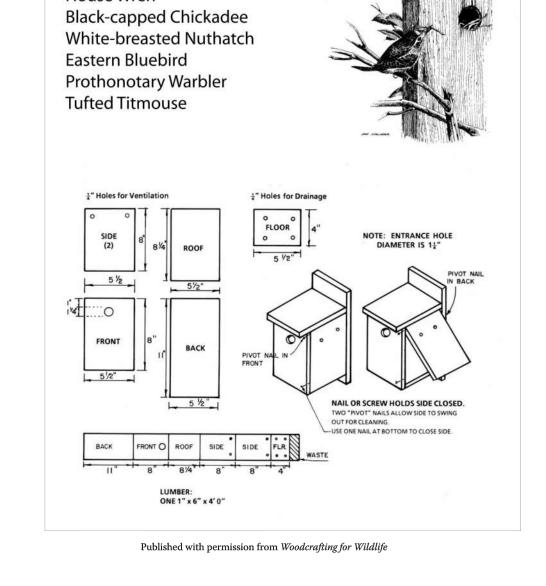
[T] 503-941-9484

REVISIONS

NO. DATE DESCRIPTION

09/28/2018

Final Development Plan **DETAILS**





TENNIS COURTS

SCALE: N.T.S

DOG PARK SHELTER

SCALE: N.T.S

L9

L9

ROCKERY WALLS AT PATH EDGE

SCALE: N.T.S

L9

BIRD NEST BOX SCALE: N.T.S

Nest Box Plans for:

House Wren

L9

DOG PARK- FENCING

SCALE: N.T.S

L9

PROJECT NO.: TYPE: **REVIEWED BY:**

PLANNING