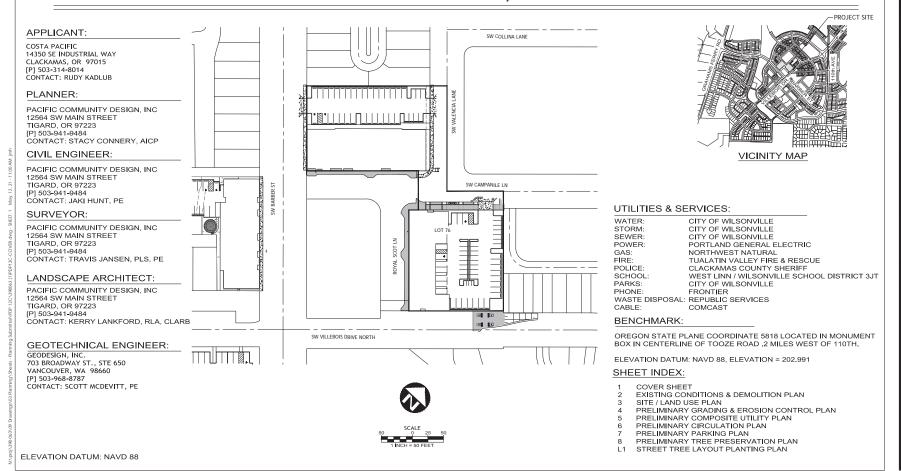
PHASE 12 CENTRAL VILLEBOIS VILLAGE MIXED-USE PRELIMINARY DEVELOPMENT PLAN

TL 2800, TOWNSHIP 3 SOUTH, RANGE 1 WEST, SECTION 15 W.M. CITY OF WILSONVILLE, OREGON









97223 [T] 503-941-9484

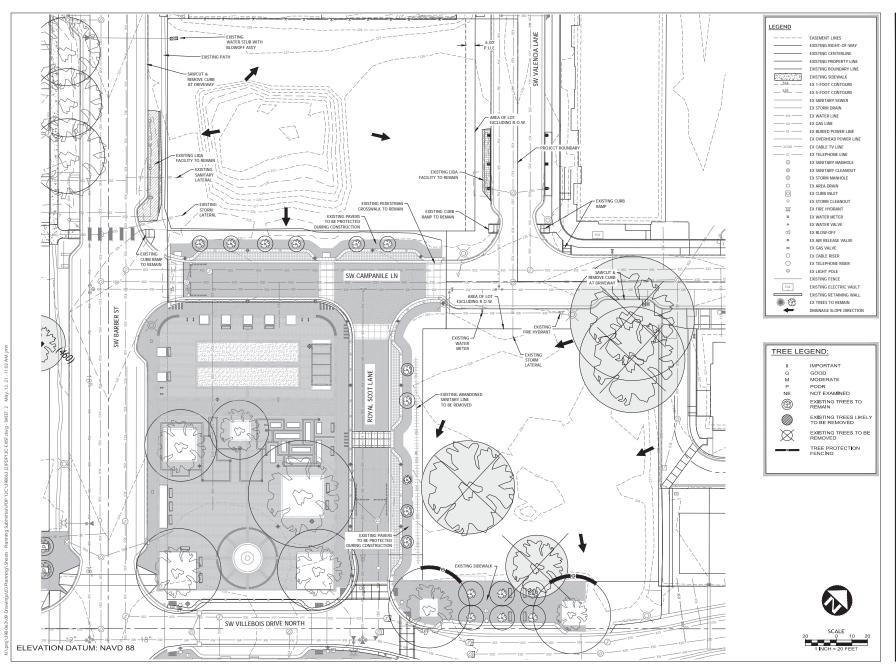
REVISIONS
DATE DESCRIPTION

PDP 12C VILLEBOIS VILLAGE MIXED-USE

> Preliminary Development Plan

> > COVER SHEET

2nd Submittal Date: 05/14/202





C2K ARCHITECTURE



97223 (T) 503-941-9484 GEODESIGN, INC

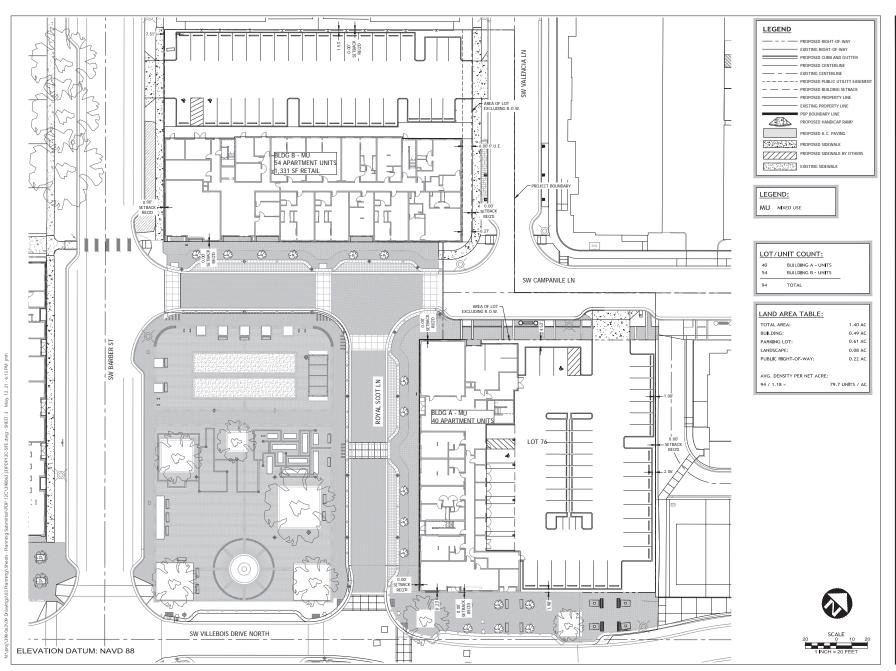
DATE REVISIONS
DESCRIPTION

PDP 12C VILLEBOIS VILLAGE MIXED-USE

> Preliminary Development Plan

EXISTING CONDITIONS AND DEMOLITION PLAN

2nd Submittal Date: 05/14/2021









97223 [T] 503-941-9484 GEODESIGN, INC

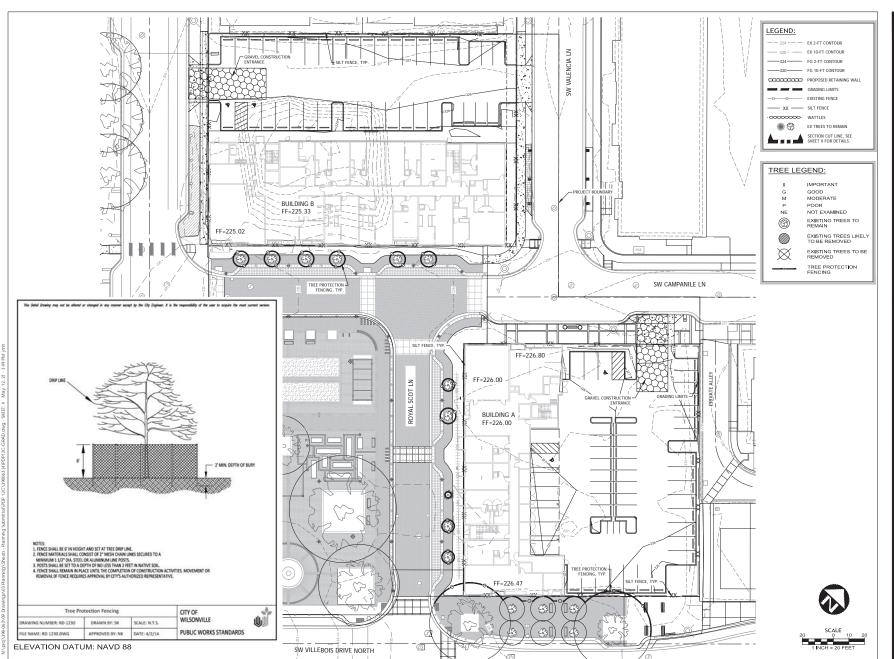
REVISIONS
DATE DESCRIPTION

PDP 12C VILLEBOIS VILLAGE MIXED-USE

> Preliminary Development Plan

SITE/ LAND USE PLAN

2nd Submittal Date: 05/14/2021









(T) 503-941-9484 GEODESIGN, INC

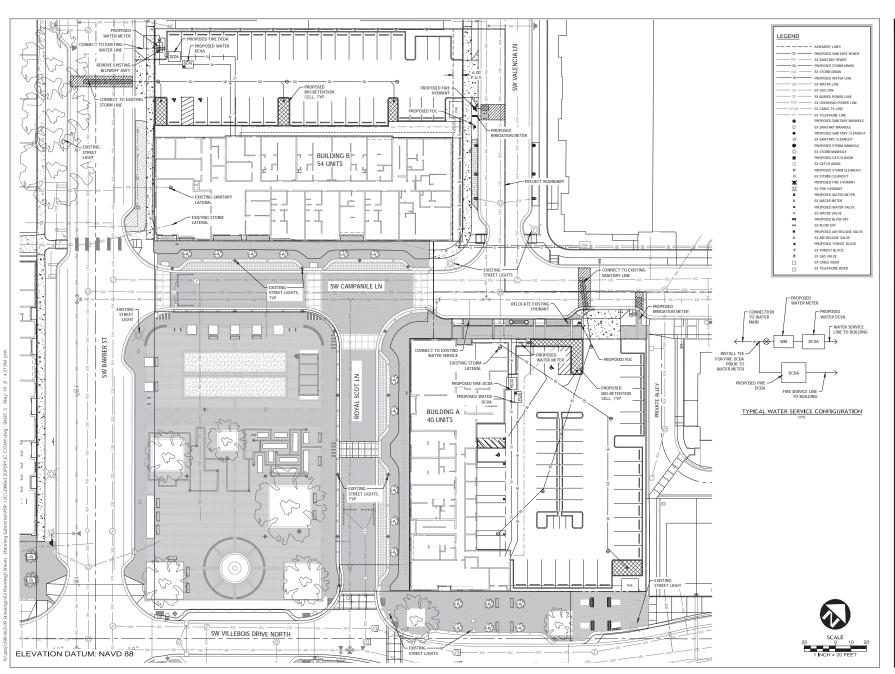
REVISIONS
DATE DESCRIPTION

PDP 12C VILLEBOIS VILLAGE MIXED-USE

> Preliminary Development Plan

PRELIMINARY GRADING & EROSION CONTROL PLAN

2nd Submittal Date: 05/14/2021









(T) 503-941-9484 GEODESIGN, INC

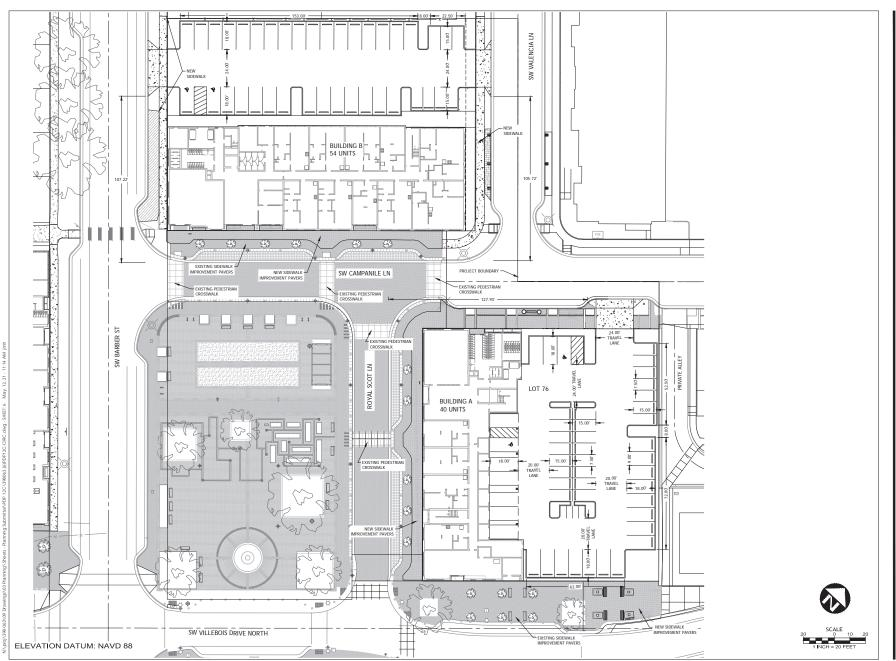
REVISIONS
DATE DESCRIPTION

PDP 12C VILLEBOIS VILLAGE MIXED-USE

> Preliminary Development Plan

PRELIMINARY COMPOSITE UTILITY PLAN

2nd Submittal Date: 05/14/2021









GEODESIGN, INC

REVISIONS
DATE DESCRIPTION

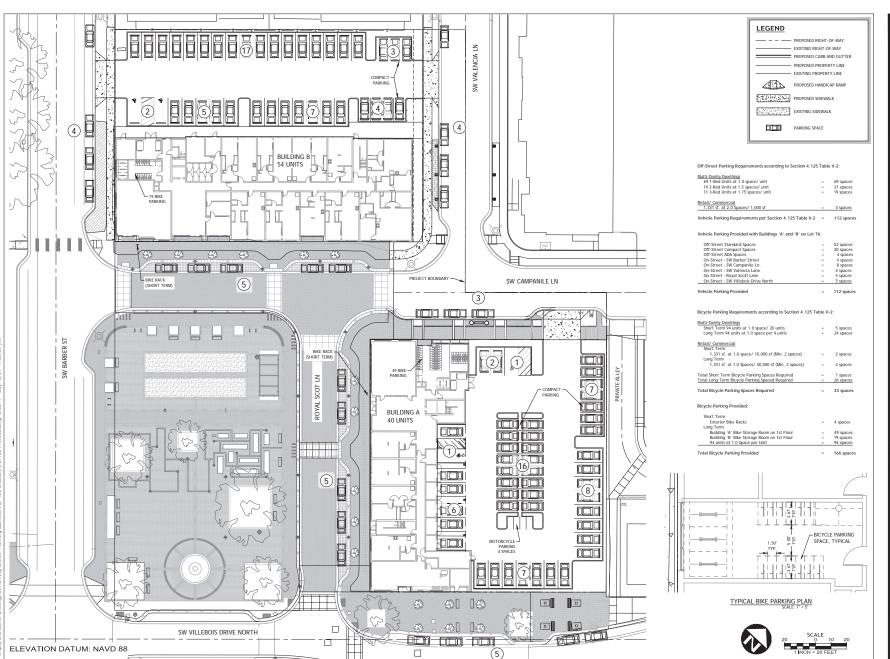
PDP 12C VILLEBOIS VILLAGE MIXED-USE

> Preliminary Development Plan

PRELIMINARY CIRCULATION PLAN

2nd Submittal Date: 05/14/2021











(T) 503-941-9484 GEODESIGN, INC

REVISIONS DATE DESCRIPTION

_

MIXED-USE

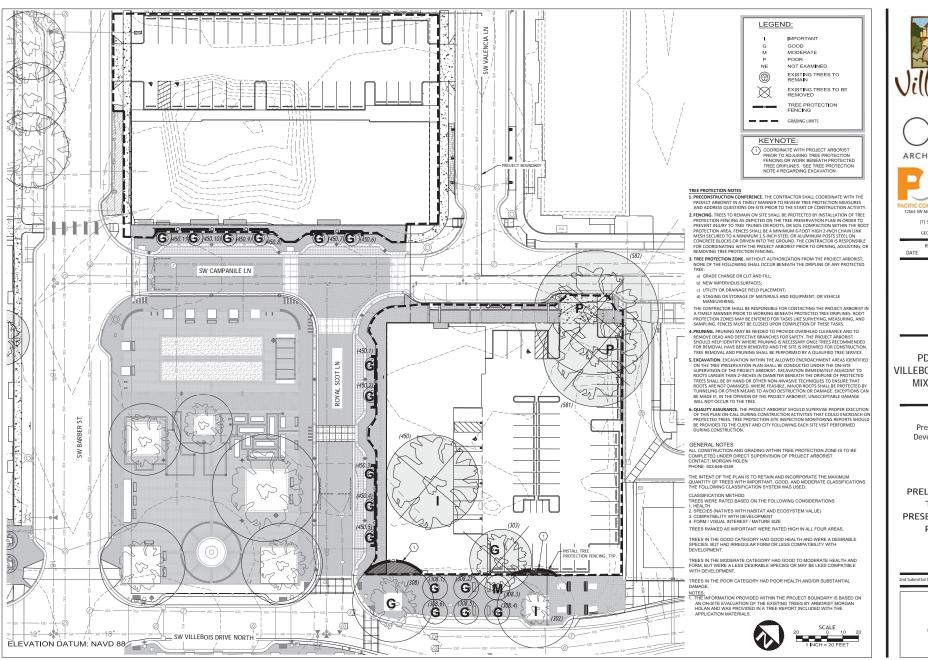
PDP 12C

VILLEBOIS VILLAGE

Preliminary Development Plan

PRELIMINARY PARKING PLAN

2nd Submittal Date: 05/14/2021





C2K



97223 [T] 503-941-9484

GEODESIGN, INC

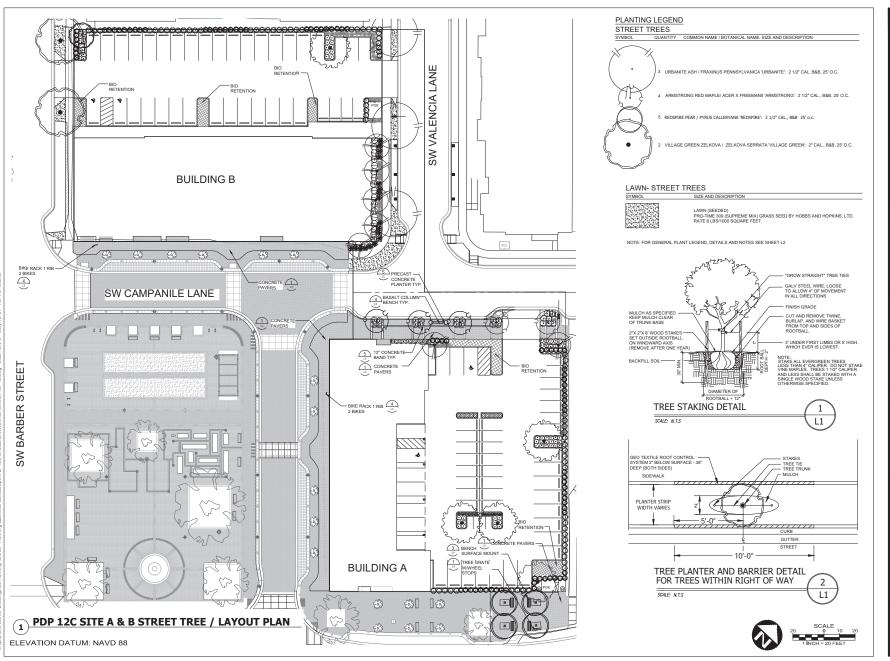
REVISIONS F DESCRIPTION

PDP 12C VILLEBOIS VILLAGE MIXED-USE

Preliminary Development Plan

PRELIMINARY TREE PRESERVATION PLAN

2nd Submittal Date: 05/14/2021







REVISIONS DATE DESCRIPTION

PDP 12C VILLEBOIS VILLAGE MIXED-USE

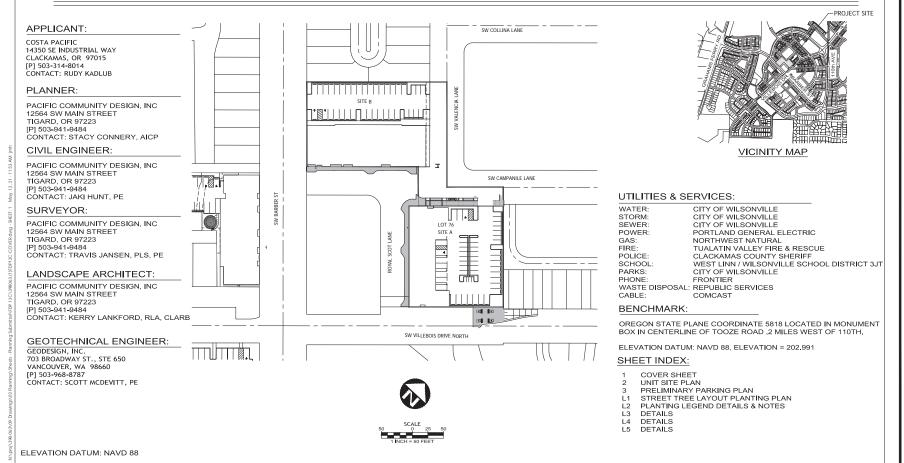
> Final Development Plan

STREET TREE LAYOUT PLANTING PLAN

05/14/2021 2nd Submittal Date:

PHASE 12 CENTRAL VILLEBOIS VILLAGE MIXED-USE FINAL DEVELOPMENT PLAN

TL 2100, TOWNSHIP 3 SOUTH, RANGE 1 WEST, SECTION 15 W.M. CITY OF WILSONVILLE, OREGON









97223 [T] 503-941-9484 GEODESIGN INC

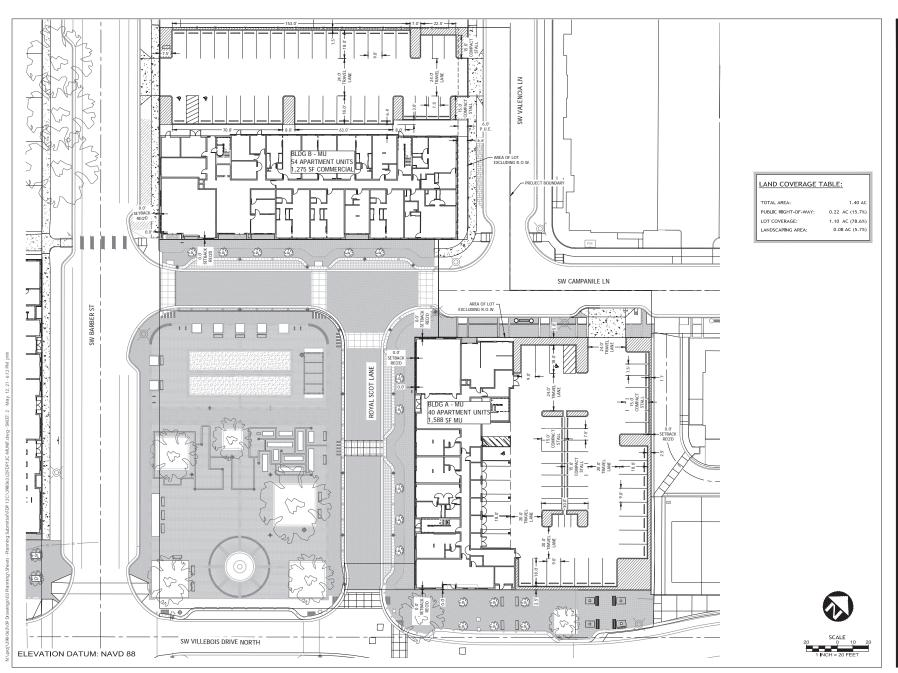
REVISIONS
DATE DESCRIPTION

PDP 12C VILLEBOIS VILLAGE MIXED-USE

> Final Development Plan

> > COVER SHEET

2nd Submittal Date: 05/14/202









97223 [T] 503-941-9484 GEODESIGN, INC

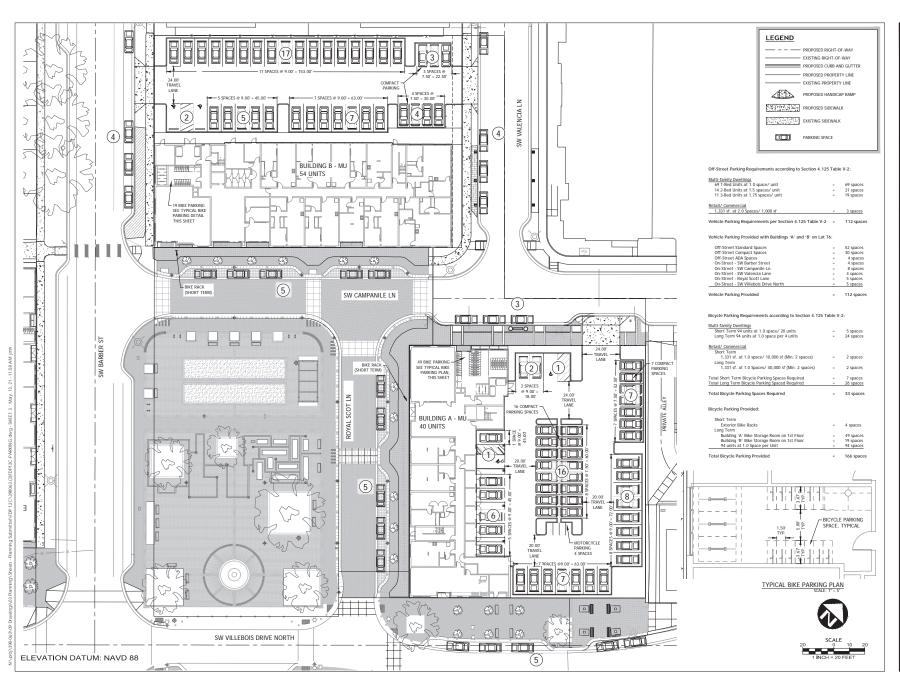
REVISIONS
DATE DESCRIPTION

PDP 12C VILLEBOIS VILLAGE MIXED-USE

> Final Development Plan

UNIT SITE PLAN

2nd Submittal Date: 05/14/2021









97223 [T] 503-941-9484


REVISIONS DATE DESCRIPTION

PDP 12C VILLEBOIS VILLAGE MIXED-USE

Final Development Plan

PRELIMINARY PARKING PLAN

2nd Submittal Date: 05/14/2021







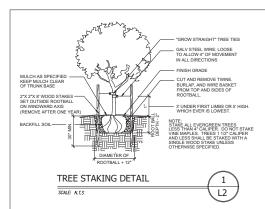
REVISIONS DATE DESCRIPTION

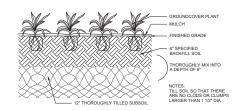
PDP 12C VILLEBOIS VILLAGE MIXED-USE

> Final Development Plan

STREET TREE LAYOUT PLANTING PLAN

05/14/2021 2nd Submittal Date:





GROUNDCOVER PLANTING DETAIL SCALE: N.T.S

L2

GENERAL NOTES: LANDSCAPE PLAN

- 1. THE CONTRACTOR SHALL VERIES WITH OWNER AND LITHLITY COMPANIES THE LOCATIONS OF ALL LITHLITIES PRIOR TO CONSTRUCTION. THE CONTRACTOR SHALL DETERMINE IN THE FIELD THE ACTUAL LOCATIONS AND ELEVATIONS OF ALL EXISTING UTILITIES WHETHER SHOWN ON THE PLANS OR NOT. THE CONTRACTOR SHALL CALL UTILITY PROTECTION
- EXISTING UTILITIES WHETHER SHOWN ON THE PLANS OR NOT. THE CONTRACTOR SHALL CALL UTILITY PROTECTION
 SERVICE 72 VOLORS PRIOR TO CONSTRUCTION. PROCEED GRADES, TOPOGOL COLUMITY AND EDEPTIL OD NOT START MY
 THE CONTRACTOR SHALL DAMAGES TO EXISTENCE GRADES, TOPOGOL COLUMITY AND EDEPTIL OD NOT START MY
 AND CONTRACTOR OF REPORT ALL DAMAGES TO EXISTING CONDITIONS AND INCONSISTENCIES WITH PLANS TO OR:
 4. ALL PLANT MASSES TO BE CONTAINED WITHIN A BARK MILLOH BED. UNLESS NOTED OTHERWISE.
 5. BED EDEE OF DE IOS EN LIESS THAN 12" AND NO MORE THAN 15" FROM UTILITY ENDED FOR THAN THE FROM HE FOR THE PROPERTY OF THE P

- GUARANTEED AS ACCURATE REPRESENTATIONS OF REQUIRED MATERIALS. THE CONTRACTOR SHALL BE RESPONSIBLE FOR HIS BID QUARTITIES AS REQUIRED BY THE PLANS AND SPECIFICATIONS. IF THERE IS A DISCREPANCY BETWEEN THE NUMBER LABELED ON THE PLANT TAG AND THE QUARTITY OF GRAPHIC SYMBOLS SHOWN, THE GRAPHIC SYMBOL
- THE NUMBER LABELED ON THE PLANT TAC AND THE QUANTITY OF GRAPHIC SYMBOL. SHOWN, THE GRAPHIC SYMBOL. QUANTITY SHALL GOVERN.

 QUANTITY SHALL GOVERN.

 10. WITH THE EXCEPTION OF THOSE TREES BRICATED ON THE TREE REMOVAL PLAN, CONTRACTOR SHALL NOT REMOVE.

 ANY TREES DIVING CONSTRUCTION WITHOUT THE EXPRESS WRITTER CONSENT OF THE ODE, EXISTING VEGETATION.

 TO REMAIN SHALL BE PROTECTED AS DIRECTED BY THE ODE.

 IN WHERE PROPOSED TREE LOCATIONS OCCUR LUMBER EXISTING OVERHEAD UTILITIES OR CROWD EXISTING THESES,

 NOTIFY ORN TO ADJUST TIREE LOCATIONS.
- WRITTEN NOTIFICATION TO THE ODR. MAINTAIN TREES, SHRUBS, LAWNS AND OTHER PLANTS UNTIL FINAL ACCEPTANCE OR 90 DAYS AFTER NOTIFICATION AND ACCEPTANCE, WHICHEVER IS LONGER.
- REMOVE EXISTING WEEDS FROM PROJECT SITE PRIOR TO THE ADDITION OF ORGANIC AMENDMENTS AND FERTILIZER.
 APPLY AMENDMENTS AND FERTILIZER PER THE RECOMMENDATIONS OF THE SOIL ANALYSIS FROM THE SITE. 14. BACK FILL MATERIAL FOR TREE AND SHRUB PLANTING SHALL CONTAIN: ONE PART FINE GRADE COMPOST TO ONE PART TOPSOIL BY VOLUME, BONE MEAL PER MANUFACTURE'S RECOMMENDATION, AND SLOW RELEASE FERTILIZER PER
- IONSULEST VOLUME, DUTIE MICH. PER MINUTARI DIRECT RECOMMENDATION.

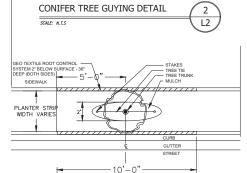
 5. GROUND COVERS AND PERCHANDALS SHALL BE PLANTED WITH A MAXIMUM 2 INCH COVER OF BARK MULCH WITH NO FOLKED COVER OF BARK MULCH WITH A FOLKED COVER OF BARK MULCH WITH A
- WITH THE DRAWINGS.

 17 ALL PLANT MATERIALS SHALL BE NURSERY GROWN WITH HEALTHY ROOT SYSTEMS AND FULL BRANCHING DISEASE.
- 17. ALL PLANT MATERIALS SHALL BE NURSERY GROWN WITH HEALTHY ROOT SYSTEMS AND FULL BRANCHING, DISEASE
 AND INSECT FREE AND WITHOUT DEFECTS SUCH AS SUIN SCALD, BARSSIONS, BILLIERS AND DISFIGUREWEST.

 18. ALL PLANT MATERIAL SHALL BE INSTALLED AT THE SIZE AND QUARTITY SPECIFIED. THE LANDSCAPE ARCHITECT IS NOT RESPONSIBLE FOR SUBJCTIONARD RESILL TO SALEED BY REDUCTION NESTE AND ON QUANTITY OF PLANT MATERIALS. SIZE OF THE STATE OF THE WASTERN STATEMENT OF THE WASTERN STATEM

CHAIN LOCK" TREE TIES OR BLACK FLEX GARDEN HOSE COVERING TWIST STRANDS AROUND EACH OTHER MIN. 3 GUYS @ 120° APART SET ROOT CROWN NO MORE THAN 4" ABOVE FINISHED GRADE MULCH AS SPECIFIED KEEP MULCH CLEAR OF TRUNK BASE FINISH GRADE NO LESS THAN 2" ABOVE FINAL GRADE CUT AND REMOVE TWINE AND BURLAP FROM TOP AND SIDES OF ROOTBALL. (REMOVE ALL WIRE BASKET) 2 x 2 WOOD STAKES OR METAL TREE ANCHORS AS APPROVED AMENDED NATIVE SOIL / BACKFILL PLANTING MIX PER SPECIFICATIONS TILLED, AMENDED, AND MOUNDED NATIVE SUBSOIL

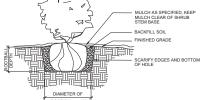
NOTE: 1. TIE BRIGHTLY COLORED P.V.C. RIBBON ON WIRE GUYS. (MIN. 1 PER GUY.)) 2. IN LAWN AREAS CUT'TREE CIRCLE AT 12' RADIUS FROM TRUNK.



TREE PLANTER AND BARRIER DETAIL FOR TREES WITHIN RIGHT OF WAY

SCALE: N.T.S





SHRUB PLANTING DETAIL

L2

PLANTING LEGEND

TREES

GREENSPIRE LINDEN / TILIA CORDATA 'GREENSPIRE': 2" CAL., B&B CHINESE KOUSA DOGWOOD / CORNUS KOUSA CHINESIS: 2" CAL.

CHINESE REDBUD / CERCIS CHINENSIS: 2" CAL., B&B

SHRUBS O-

(A)

COMMON NAME / BOTANICAL NAME: SIZE AND DESCRIPTION

DOUBLEUF VIBURNUM / VIBURNUM P. TOMENTOSUM: 2 GAI WICHITA BLUE JUNIPER / JUNIPERUS SCOPULORUM WICHITA': 6' HT., B&B DAVID VIBURNUM / VIBURNUM DAVIDII: 2 GAL.

KELSEY REDOSIER DOGWOOD / CORNUS V. SERICEA 'KELSEYI': 2 GAL PHODODENDRON LIEAN MARIE DE MONTEGLIE! 3 GAL

ANTHONY WATERER SPIREA / SPIREA BUMALDA 'ANTHONY WATERER': 2 GAL

ORNAMENTAL GRASS

COMMON NAME / BOTANICAL NAME: SIZE AND DESCRIPTION DWARF FOUNTAIN GRASS PENNISETUM ALOPECUROIDES 'HAMELN': 2 GAL FOERSTER FEATHER REED GRASS / CALAMAGROSTIS X ACUTIFLORA 'KARL FOERSTER': 1 GAL DWARF VARIEGATED MAIDEN GRASS MISCANTHUS SINENSIS 'DIXIFI AND': 2 GAI

 LANDSCAPE AREAS WILL BE PROVIDED WITH AN AUTOMATIC UNDERGROUND IRRIGATION SYSTEM DESIGNED BY CONTRACTOR. CONTRACTOR WILL PROVIDE MATERIALS AND INSTALL ALL IRRIGATION DOWNSTREAM OF THE WATER METER. 2. DO NOT PROVIDE IRRIGATION WITHIN THE EXISTING TREES TO REMAIN DRIPLINE.

BIORETENTION CELL PLANTING LEGEND

QUANTITIES PER CITY OF WILSONVILLE STANDARDS CALCULATE PER 100 SF OF FACILITY AREA

MOISTURE ZONE (S): 115 HERBACEOUS PLANTS

MOISTURE ZONE (A): 3 LARGE SHRUBS/SMALL TREES, 4 SMALL SHRUBS, AND 115 GROUNDCOVER PLANTS

MOISTURE ZONE (B): 1 TREE, 3 LARGE SHRUBS

4 SMALL SHRUBS, AND 115 GROUNDCOVER PLANTS

MOISTURE ZONE (C & D): 115 SEDUMS, AND HERBACEOUS PLANTS

ALL PLANTING PLANS MUST HAVE A NINIMUM OF 50% EVERGREEN PLANTS AND AT LEAST TWO SPECIES FROM THE HERBACEOUS AND SMALL SHRUBS/GROUNDCOVER PLANT COMMUNITIES.

MOISTURE ZONE (A)

SYMBOL COMMON NAME / Botanical name: Size and Description

WEEPING ALASKAN CEDAR / Chamaecyparis nootkatensis 'Pendula' : 7-8' Ht., B&B

PACIFIC DOGWOOD / Cornus nuttallii: 2" Cal., B&B NOOTKA ROSE / Rosa nutkana: #1 CONTAINER

RED TWIG DOGWOOD / Cornus sericea: #1 CONTAINER

KELSEY DOGWOOD / Cornus sericea 'Kelseyi': #1 CONTAINER

SNOWBERRY / Symphorocarpus alba: #1 CONTAINER

MOISTURE ZONE (S): (4" PLUGS @ 12" O.C.)

SLOUGH SEDGE / Carex obnunta

34% SOFT RUSH / Juncus tenius SMALL FRUITED BULRUSH / Scirpus microcarpus

WATER USAGE

HIGH WATER USAGE AREAS: 0 SF

MODERATE WATER USAGE AREAS: LAWN 794 SF SHRUBS/TREES 2,980SF

LOW WATER USAGE AREAS: BIORETENTION CELLS 770 SF



12564 SW Main Street Tigard, OR 97223 [T] 503-941-9484

GEODESIGN, INC REVISIONS DATE DESCRIPTION


PDP 12C VILLEBOIS VILLAGE MIXED-USE

> Final Development Plan

PLANTING LEGEND **DETAILS & NOTES**

2nd Submittal Date: 05/14/2021

ELEVATION DATUM: NAVD 88



Villebois

C2K



97223 [T] 503-941-9484 GEODESIGN, INC

REVISIONS
DATE DESCRIPTION

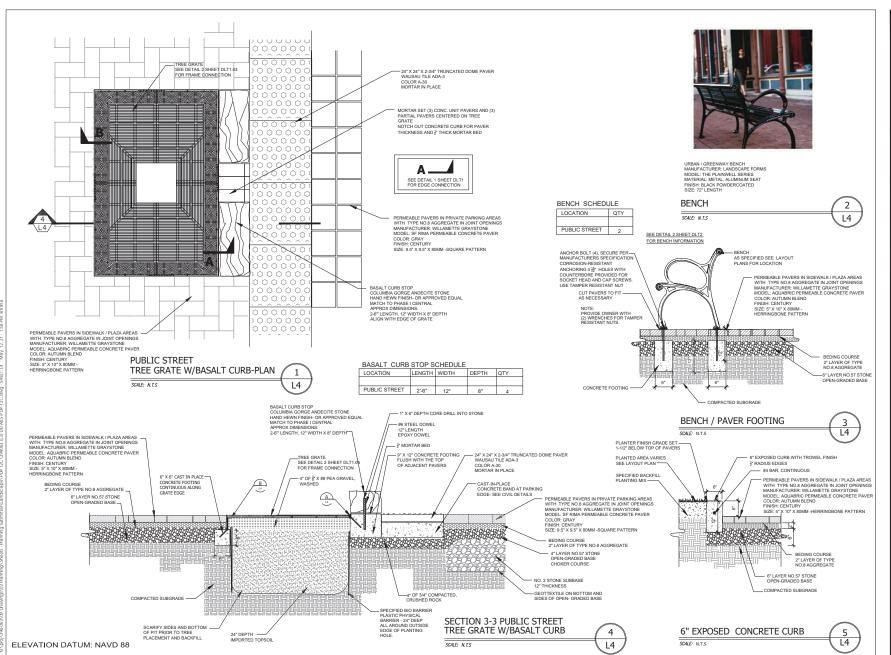
PDP 12C VILLEBOIS VILLAGE MIXED-USE

> Final Development Plan

> > **DETAILS**

2nd Submittal Date: 05/14/2021

L3





C2K



97223 [T] 503-941-9484 GEODESIGN, INC

REVISIONS DATE DESCRIPTION

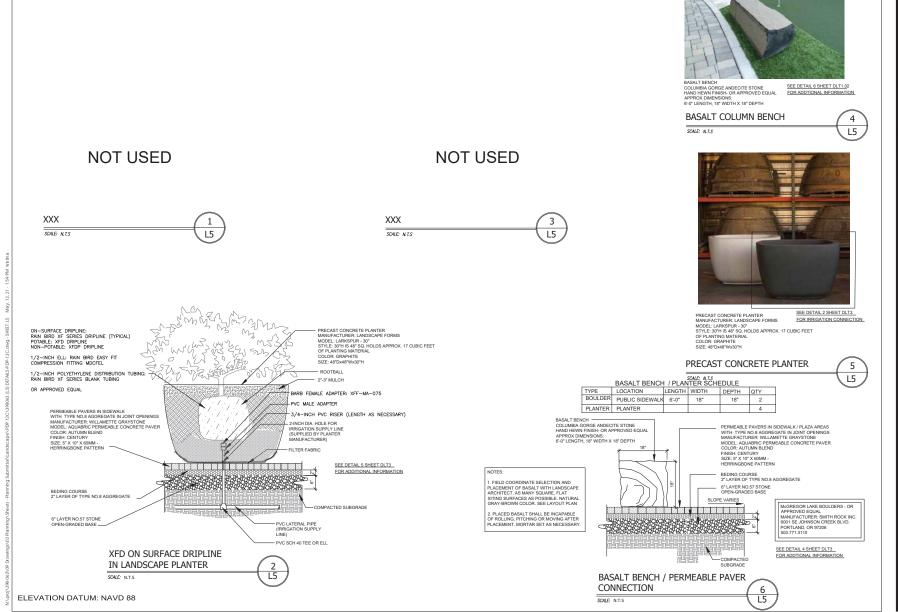
PDP 12C VILLEBOIS VILLAGE MIXED-USE

> Final Development Plan

> > **DETAILS**

2nd Submittal Date: 05/14/2021

L4





C2K



97223 [T] 503-941-9484 GEODESIGN, INC

REVISIONS
DATE DESCRIPTION

PDP 12C VILLEBOIS VILLAGE MIXED-USE

> Final Development Plan


> > **DETAILS**

2nd Submittal Date: 05/14/2021

_5

WILSONVILLE, OR RESIDENTIAL MIXED-USE DEVELOPMENT





ARCHITECT


C2K ARCHITECTURE INC. 1645 NW HOYT ST PORTLAND, OREGON 97209 P: 503.444.2200 CONTACT: JOHN WRIGHT

CIVIL/LANDSCAPE

BUILDING A AND B OVERVIEW

SEE SEPARATE LUR APPLICATION PACKAGE FOR BLDG C, WHICH IS INCLUDED WITHIN THIS PROPOSED PROJECT.

BUILDING A AND B SUMMARY



	A Hart Hills								
	Residential Liv	m			_				_
-	Street Fague	136	14674	19075		tion Chart	Section.	Aguer	But her I
and i			100,100	110000	1	17	12	74	6.77
part 1	- 1	- 1	_	- 1		17	12	791	
essi)	-	- 1	_	- 1	- 1	- 0	- 17	100	- 1/2
and I	- 1	- 1			_	- 1	- 1	- 701	177
-	15.	15	-	- 1	- 1	_	_	_	- 1/1
	17.105	U 105	1105	1100	12.50	8			
-	17.5354	4 104	1100	.130%	11 11/4			111	***
-	_	_			_	_			10.11
age Building	1 David Mag	_							_
	Residential Un	-44							
	Sport Types								
even.	Yester	144	244/244	146744	1-86/1-64	Unit Favor	Bed Court	Aguses	April Bals
avel 4	- 1	- 1	1			14	- 11		10,04
rest.f.		- 1		- 1	_		20	141	11.39
avail I	- 1		-		- 1	15	30	767	11,30
evel 1			-	- 1	-	19	- 11	10%	7.36
	16	10	-	11	- 1				
	30:17mg	10.36%	0.00%	25.17%	3.75%	6 17	5 7/2	1111	
	400.00	675 W	FM. M.		1007.07			784	
			- 20.01	200.0	100.0	- 4	- 17		10.76
QF RATES	Residential (8	rite .				_			
er Halling		1.86	1000	180.180		un tae		Nag ther St	Not the l
pr Building	Total Street	186				14	Baltines	May town 20	Not too 1
pr Building	Total Street	1 20		1808		34	Ref Sant	Nag ther St	Not 64 (
and a	Territorial III	1.85		180.584		14	Ref Sant	Agrow M	No. 60.
and a	Residented in the last Market	1 88 9 9 9		1865 M		34	Bull Court	Right of the Sale	Bet 8a 3
	Residential in Intel Year States 4 4 4 4 4 4 4 4 4 4 4 4 4 4 4 4 4 4 4	180 2 2 2 2 2 2	180.6	1838	1961 64	14	Ref Sant	Agrow M	Not too 1
	Residented in the last Market	1 88 9 9 9		1865 M		14	Bellion 16	Agrow M	Bet 8a 3

BUILDING B

DRAWING INDEX_BLDG A & B

VICINITY MAP



ARCHITECTURE

VILLEBOIS VILLAGE CENTER

COSTA PACIFIC COMMUNITIES

SW BARBER ST WILSONVILLE, OR

REVIEW

COVER SHEET - BLDG A & B

SHETT NO.

SHETT NO.


SHETT NO.







FIBER CEMENT REVEAL PANEL: WHITE (SW 7006)



FIBER CEMENT LAP SIDING AND REVEAL PANEL: SUNFLOWER ORANGE (SW 6678)

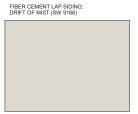


FIBER CEMENT LAP SIDING: PEPPERCORN (SW 7674)



BRICK VENEER: COAL CREEK (MUTUAL MATERIALS)





FIBER CEMENT REVEAL PANEL: CAVIAR (SW 6990)



FIBER CEMENT REVEAL PANEL: IRON ORE (SW 7069)

FIBER CEMENT REVEAL PANEL: GAUNTLET GRAY (SW 7019)





COSTA PACIFIC COMMUNITIES

CENTER

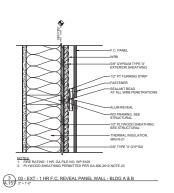
SW BARBER ST WILSONVILLE, OR

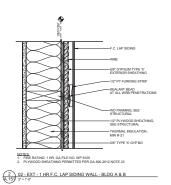
REVIEW

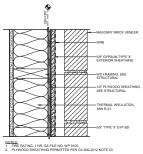
MATERIALS BOARD - BLDG A & B

MATERIALS BOARD - E
MATERIALS BOARD - E
MATERIALS AND A
MATERIALS BOARD - E









1 01 - EXT - 1 HR BRICK VENEER WALL - BLDG A & B

ARCH SITE PLAN - GENERAL NOTES

PHASED DEVELOPMENT PLAN

- TOTAL CONSTRUCTION TIME FOR BULDINGS A. B. AND C IS BITMATED TO LAST BETWEEN 16 AND 18 MOTHES STRANGED TO LAST BETWEEN 16 AND 18 MOTHES BY A THEN BY ALL ALL ROUGHLY MIGHTLANDS, IT, POLLOWED BY A THEN BY ALL ALL ROUGHLY MIGHTLANDS TO LAST A MIGHTLAND OF CONSTRUCTION OF CONSTRUCTION TO LAST A MIGHTLAND AND THE ABST A MIGHTLAND FOR EACH AND AND THE ABST A MIGHTLAND FOR BUILD C, BUD C IN COMMANDER OF MIGHTLAND FOR REPORTED CONTROL OF A MIGHTLAND FOR BUD C, BUD C IN COMMANDER OF MIGHTLAND FOR REPORTED CONTROL OF A MIGHTLAND FOR A MIGHTLAND FOR BUD C IN THE AND THE

ARCHITECTURE



VILLEBOIS VILLAGE CENTER

COSTA PACIFIC COMMUNITIES

SW BARBER ST WILSONVILLE, OR

RELIMINARY FOR CONSTRUCTION OF THE BLOG A & B

MARCHITECTURAL SITE

MARC

ARCHITECTURAL SITE PLAN -

GENERAL NOTES - PLANS

- ALL EXTERIOR WALLS TO HAVE A FIRE RESISTANCE RATING OF 1 HR PER THE EXTERIOR VERTICAL

ARCHITECTURE



VILLEBOIS VILLAGE CENTER

COSTA PACIFIC COMMUNITIES

SW BARBER ST WILSONVILLE, OR

A . 211

BUILDING A LEVEL 1 PLAN

GENERAL NOTES - PLANS

- ALL EXTERIOR WALLS TO HAVE A FIRE RESISTANCE RATING OF 1 HR PER THE EXTERIOR VERTICAL ACCUMULIES QUIEET

ARCHITECTURE
1645 NW HOYI
PORILAND OREGON 97209
503 444 2200



VILLEBOIS VILLAGE **CENTER**

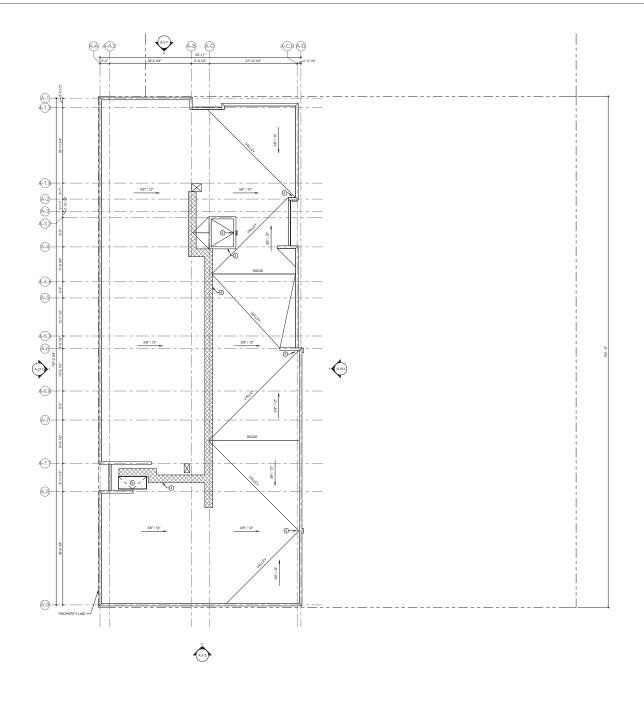
COSTA PACIFIC COMMUNITIES

SW BARBER ST WILSONVILLE, OR

TAND USE REVIEW FOR CONSTRUCTION OF THE PROPERTY OF THE PROPER

BUILDING A LEVEL 2-4 PLAN

BLDG A - LEVEL 2-4



GENERAL NOTES - ROOF PLAN

ROOF SLOPES ARE 1/2":12" MIN UON.

KEYNOTES - LUR ROOF PLAN

ARCHITECTURE
1645 NW HOYT
PORTLAND OREGON 97209
503 444 2200

VILLEBOIS VILLAGE CENTER

COSTA PACIFIC COMMUNITIES

SW BARBER ST WILSONVILLE, OR

PRELIMINARY, NO PRELIMINARY, N



- ALL EXTERIOR WALLS TO HAVE A FIRE RESISTANCE RATING OF 1 HR PER THE EXTERIOR VERTICAL ASSEMBLING SHEET





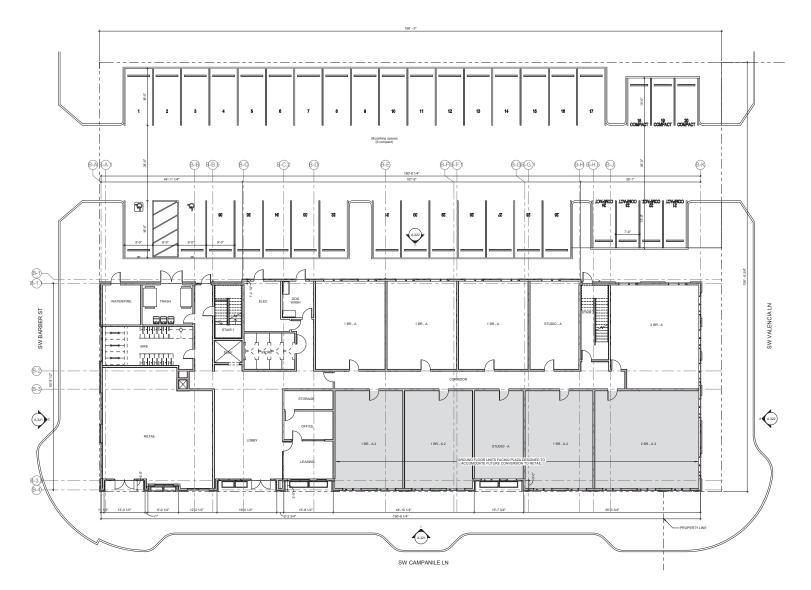
VILLEBOIS VILLAGE CENTER

COSTA PACIFIC COMMUNITIES

SW BARBER ST WILSONVILLE, OR

PRELIMINARY FOR CONSTRUCTOR OF SHEET MEAN OF

BUILDING B LEVEL 1 PLAN



GENERAL NOTES - PLANS



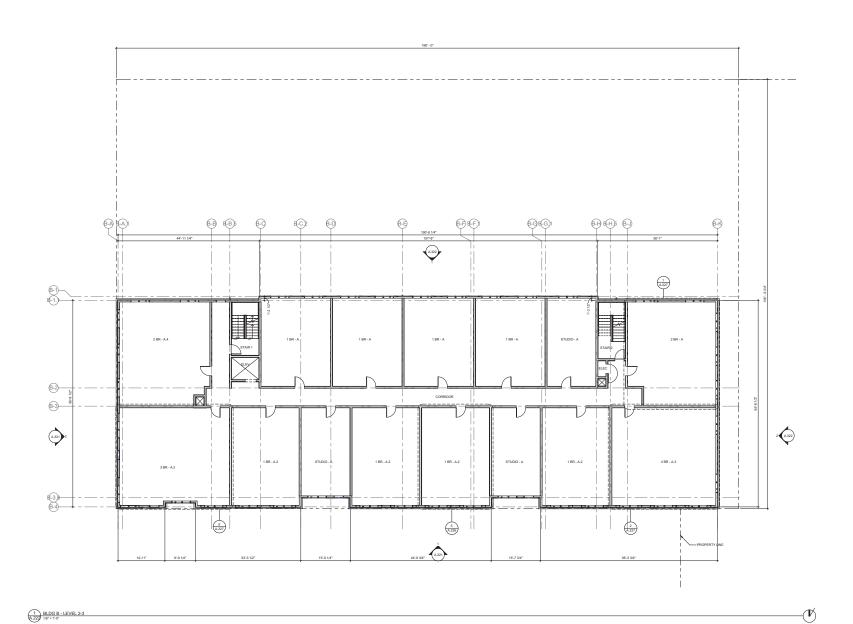


VILLEBOIS VILLAGE CENTER

COSTA PACIFIC COMMUNITIES

SW BARBER ST WILSONVILLE, OR

PRELIMING B LEVEL 2-3 PLAN PROPERTY OF THE PRO



GENERAL NOTES - PLANS

- ALL EXTERIOR WALLS TO HAVE A FIRE RESISTANCE RATING OF 1 HR PER THE EXTERIOR VERTICAL ASSESSMENT OF QUIETY

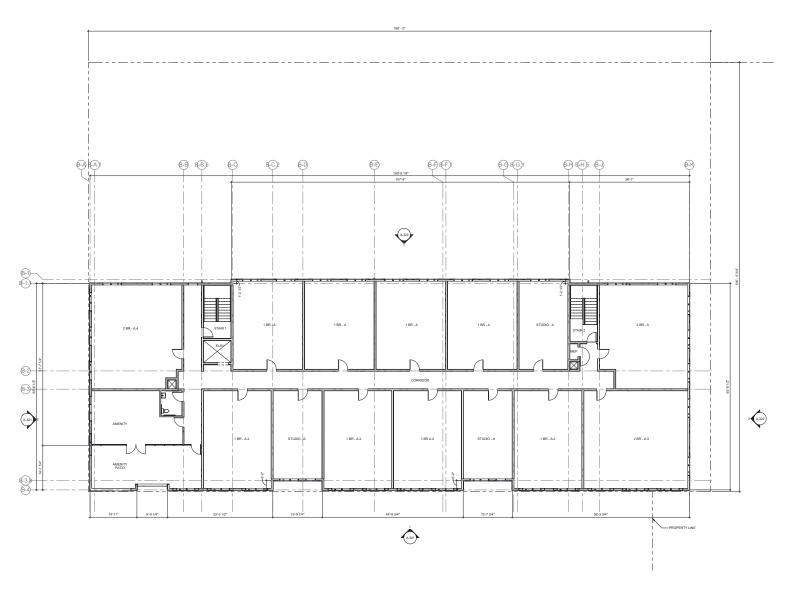


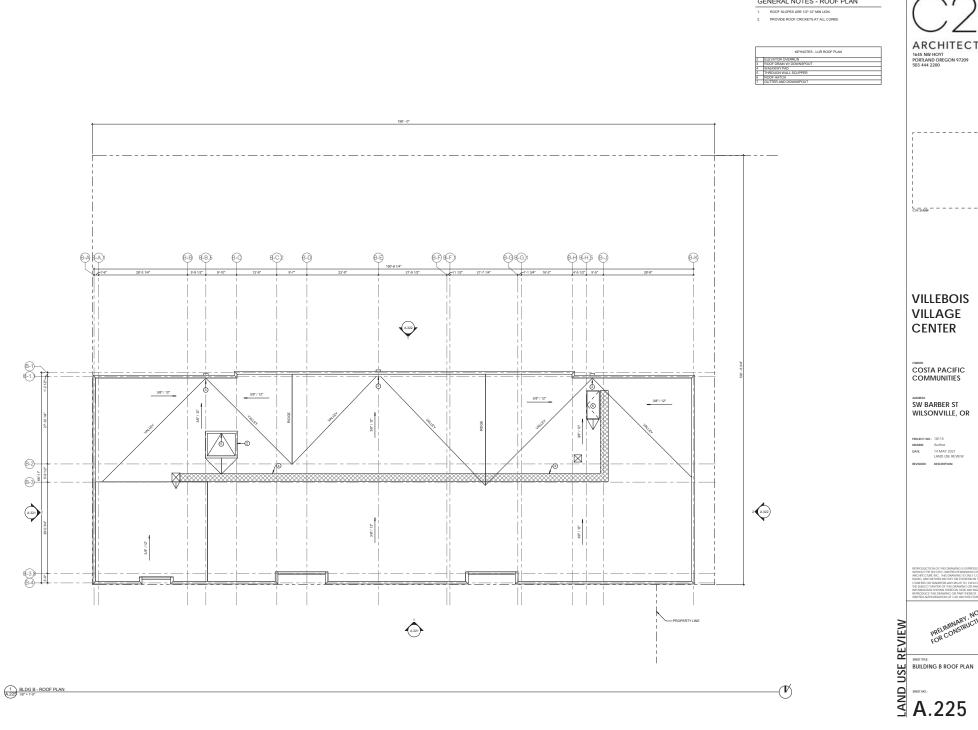
VILLEBOIS VILLAGE CENTER

COSTA PACIFIC COMMUNITIES

SW BARBER ST WILSONVILLE, OR

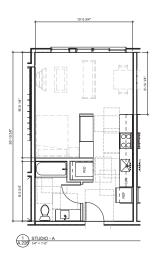
PRELIMINARY, NO. PROPERTY OF THE PROPERTY OF T

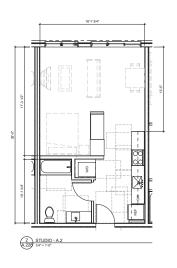


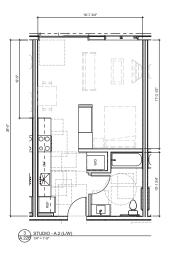


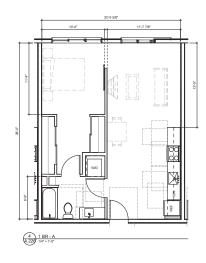
GENERAL NOTES - ROOF PLAN

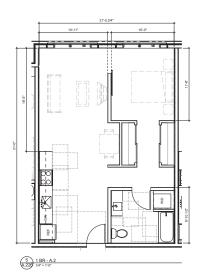
VILLAGE CENTER

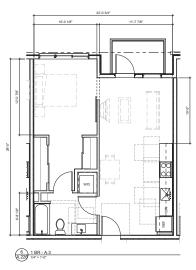


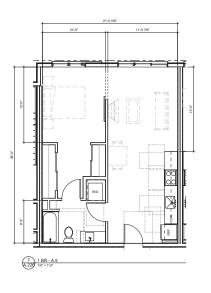


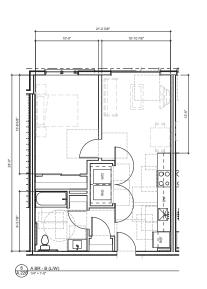














VILLEBOIS VILLAGE CENTER

COSTA PACIFIC COMMUNITIES

SW BARBER ST WILSONVILLE, OR

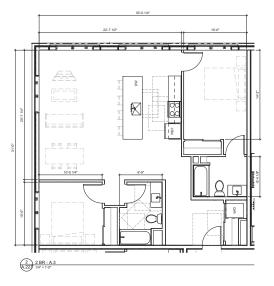
PRELIMINARY, INC.

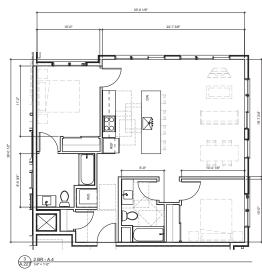
PRELIMARY, INC.

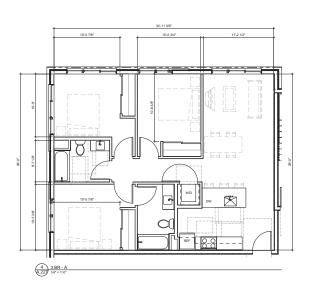
PRELIMINARY, INC.

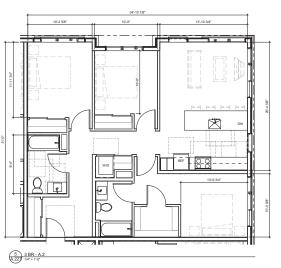
PRELIMINARY, INC.

PRELIMINARY, IN









VILLEBOIS VILLAGE **CENTER**

COSTA PACIFIC COMMUNITIES

SW BARBER ST WILSONVILLE, OR

PRELIMINARY, INC.

PRELIMINARY,



1 BLDG A - ELEVATION - WEST



2 BLDG A - ELEVATION - NORTH A.319 1/8" = 1'-0"

KEYNOTES - LUR ELEVATIONS

VILLEBOIS VILLAGE CENTER

ARCHITECTURE

COSTA PACIFIC COMMUNITIES

SW BARBER ST WILSONVILLE, OR

PROJECT NO.: 18115

DRAWN: Author

DATE: 14 MAY 2021

LAND USE REVIEW

REVIEW BUILDING A ELEVATIONS

BUILDING A ELEVATION A.311



1 BLDG A - ELEVATION - EAST 1/8" = 1"-0"





	KEYNOTES - LUR ELEVATIONS
1	FIBER CEMENT LAP SIDING - PEPPERCORN
2	FIBER CEMENT LAP SIDING - DRIFT OF MIST
3	FIBER CEMENT LAP SIDING - SUNFLOWER ORANGE
4	FIBER CEMENT LAP SIDING - ROCK BOTTOM
5	FIBER CEMENT LAP SIDING - ALPACA
6	FIBER CEMENT REVEAL PANEL - WHITE
7	FIBER CEMENT REVEAL PANEL - GAUNTLET GRAY
8	FIBER CEMENT REVEAL PANEL - MARIGOLD ORANGE
9	FIBER CEMENT REVEAL PANEL - SUNFLOWER ORANGE
10	BRICK VENEER - ASPEN
11	BRICK VENEER - COAL CREEK
12	BRICK VENEER - MUANA LOA
13	FIBER CEMENT BOARD AND BATTEN PANEL - ALPACA
14	GUTTER AND DOWNSPOUT, PAINTED BLACK
15	FIBER CEMENT REVEAL PANEL - CAVIAR
16	CABLE RAILING BOLT-ON BALCONY (5'-6" x 8'-10" PLAN DIMS)
17	CABLE RAILING BOLT-ON BALCONY (5'-6" x 10'-6" PLAN DIMS)
8	PAINTED STEEL CHANNEL CANOPY
9	METAL COPING - BLACK
20	METAL COPING, 2-PIECE - BLACK
1	FIBER CEMENT - FASCIA BOARD - IRON ORE
22	PAINTED METAL ANGLE FLASHING BETWEEN LAP SIDING AND REVEAL PANEL, TYP
3	HARDIE REVEAL
4	METAL PRE-FORMED OUTSIDE CORNERS @ LAP SIDING
5	1x4 FIBER CEMENT EDGE TRIM
16	PAINTED PLATE STEEL CANOPY
7	VINYL WINDOW
8	STOREFRONT SYSTEM
29	FIBER CEMENT REVEAL PANEL - IRON ORE

VILLEBOIS VILLAGE CENTER

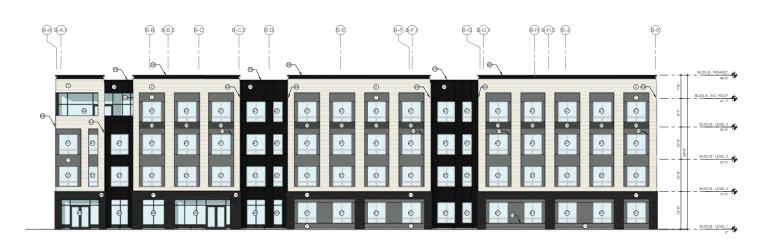
ARCHITECTURE

COSTA PACIFIC COMMUNITIES

SW BARBER ST WILSONVILLE, OR

PRETINE PORT OF THE PROPERTY O

BUILDING A ELEVATIONS



KEYNOTES - LUR ELEVATIONS

VILLEBOIS VILLAGE CENTER

ARCHITECTURE

COSTA PACIFIC COMMUNITIES

SW BARBER ST WILSONVILLE, OR

PROJECT NO.: 18115

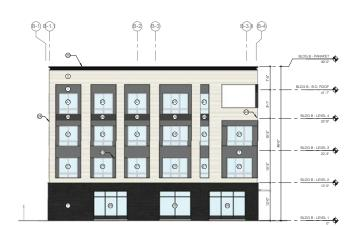
DRAWN: Author

DATE: 14 MAY 2021

LAND USE REVIEW

REVIEW BUILDING B ELEVATIONS

BUILDING B ELEVATION OF THE PROPERTY NO.



2 BLDG B - ELEVATION - WEST 1/8" = 1'-0"

1 A.329 BLDG B - ELEVATION - SOUTH





VILLEBOIS VILLAGE CENTER

ARCHITECTURE

COSTA PACIFIC COMMUNITIES

SW BARBER ST WILSONVILLE, OR

PROJECT NO.: 18115

DRAWN: Author

DATE: 14 MAY 2021

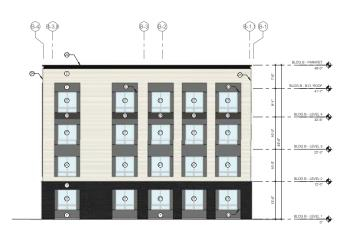
LAND USE REVIEW

REVIEW BUILDING B ELEVATIONS

BUILDING B ELEVATION

SHEET NO.

A.322



2 BLDG B - ELEVATION - EAST A 322 18" = 1"-0"

1 BLDG B - ELEVATION - NORTH

SIGNAGE PLAN - GENERAL NOTES



VILLEBOIS VILLAGE CENTER

COSTA PACIFIC COMMUNITIES

SW BARBER ST WILSONVILLE, OR

14 MAY 2021 LAND USE REVIEW

REVIEW SIGNAGE PLAN - BLDG A & B

SIGNAGE PLAN - BLD

SIGNAGE PLAN - BLD

MELT NO.


A.401





BEER BOLD COMDUSION A B C D E F G H I J K L M N O P Q R S T U V W X Y Z O 1 2 3 4 5 6 7 8 9 abcdefghijklmnopqrstuvwxyz., "!@#\$%^&*()

CARGAGNO ABCDEFGHIJKLMNOPQRSTUVWXYZ0123456789 a b c d e f g h i j k l m n o p q r s t u v w x y z . , " ! @ # \$ % ^ & " ()



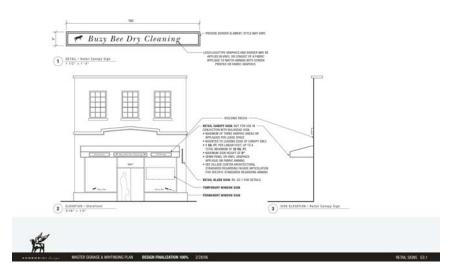


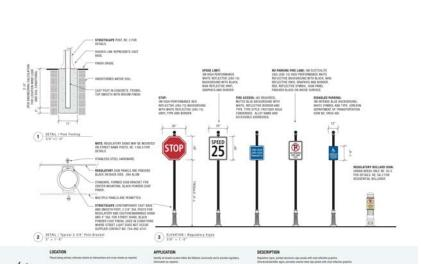





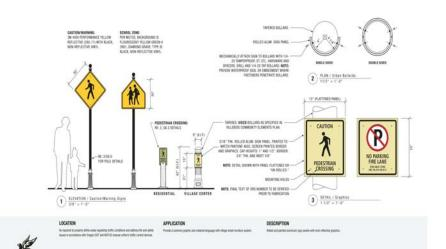
SIGNAGE PLAN - GENERAL NOTES

- SITE AND BUILDING SIGNAGE IS TO BE A DEFERRED SUBMITTAL AND WILL ADHERE BY THE SAP CENTRAL MASTER SIGNAGE AND MAYFINDING PLAN RELEVANT SHEETS FROM THE SAP CENTRAL MASTER SIGNAGE AND MAYFINDING PLAN HAVE BEEN PROVIDED FOR REFERENCE













VILLEBOIS VILLAGE CENTER

COSTA PACIFIC COMMUNITIES

SW BARBER ST WILSONVILLE, OR

PROJECT NO.: 18115

DRAWN: Author

DATE: 14 MAY 2021


LAND USE REVIEW


REVIEW SIGNAGE PLAN - BLDG A & B


CAUTION / WARNING SIGNS G5.0

SIGNAGE PLAN - BLDG
SIGNAGE PLAN - BLDG
MET NO.

A.402







ARCHITECTURE 1645 NW HOYT PORTLAND OREGON 97209 503 444 2200

VILLEBOIS VILLAGE CENTER

COSTA PACIFIC COMMUNITIES

SW BARBER ST WILSONVILLE, OR

PROJECT NO.: 18115

DRAWN: Author

DATE: 14 MAY 2021

LAND USE REVIEW

REVIEW

SIGNAGE PLAN - BLDG A & B

SIGNAGE PLAN - BLDG

SIGNAGE PLAN - BLDG

MET NO.

A.403

SIGNAGE PLAN - GENERAL NOTES

- SITE AND BUILDING SIGNAGE IS TO BE A DEFERRED SUBMITTAL AND WILL ADHERE BY THE SAP CENTRAL MASTER SIGNAGE AND WAYFINDING PLAN
 RELEVANT SHEETS FROM THE SAP CENTRAL MASTER SIGNAGE AND WAYFINDING PLAN HAVE BEEN PROVIDED FOR REFERENCE

ARCHITECTURE
1645 NW HOYT
PORTLAND OREGON 97209
503 444 2200



VILLEBOIS VILLAGE CENTER

COSTA PACIFIC COMMUNITIES

SW BARBER ST WILSONVILLE, OR

LAND USE REVIEW FOR CONSTRUCTION OF THE PROPERTY OF THE PROPER

SIGNAGE PLAN - BLDG A & B

SW

BLDG A

BLDG A

SW CAMPANILE LN

THE PIAZZA AT

VILLEBOIS

SW VILLEBOIS DR S

SW CAMPANILE LN

THE PIAZZA AT

VILLEBOIS

SW VILLEBOIS DR S

SW ROYAL

SW BARBER ST

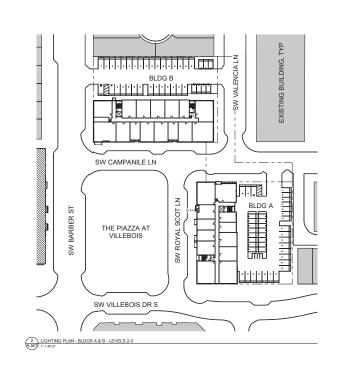
1 LIGHTING PLAN - BLDGS A & B - LEVEL 1

SW BARBER ST

3 LIGHTING PLAN - BLDGS A & B - LEVEL 4













S-2

EXTERIOR RECESSED LED DOWNLIGHT

EATON ENV OR SIMILAR



D-2
FEATURE EXTERIOR RECESSED LED DOWNLIGHT
ACOLYTE RIBBONLYTE OR SIMILAR

S-1

EXTERIOR UP AND DOWNLIGHT SCONCE

EATON LANTERRA 9004-W2-RW OR SIMILAR



S-3

EXTERIOR DOWNLIGHT SCONCE

EATON LANTERRA 9004-W1-RW OR SIMILAR

LIGHTING PLAN - GENERAL NOTES

- ALL OUTDOOR LIGHTING WILL BE DESIGNED TO MEET THE REQUIREMENTS OF LZ 2 OF THE LIGHT ZONE MAP.





COSTA PACIFIC COMMUNITIES

SW BARBER ST WILSONVILLE, OR

REVIEW

SITE LIGHTING PLAN - BLDG A & B

SITE LIGHTING PLAN -