TL 8600, TOWNSHIP 3 SOUTH, RANGE 1 WEST, SECTION 15 W.M. CITY OF WILSONVILLE, OREGON

APPLICANT:

COSTA PACIFIC 14350 SE INDUSTRIAL WAY CLACKAMAS, OR 97015 [P] 503-314-8014 CONTACT: RUDY KADLUB

PLANNER:

PACIFIC COMMUNITY DESIGN. INC. 12564 SW MAIN STREET TIGARD OR 97223 IPI 503-941-9484 CONTACT: STACY CONNERY, AICP

CIVIL ENGINEER:

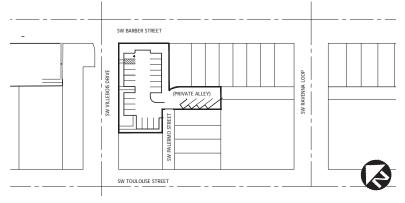
PACIFIC COMMUNITY DESIGN, INC 12564 SW MAIN STREET TIGARD, OR 97223 [P] 503-941-9484 CONTACT: JAKI HUNT, PE

SURVEYOR:

PACIFIC COMMUNITY DESIGN, INC 12564 SW MAIN STREET TIGARD, OR 97223 [P] 503-941-9484 CONTACT: TRAVIS JANSEN, PLS, PE

LANDSCAPE ARCHITECT:

PACIFIC COMMUNITY DESIGN, INC 12564 SW MAIN STREET TIGARD, OR 97223 IPI 503-941-9484 CONTACT:







UTILITIES & SERVICES:

WATER: CITY OF WILSONVILLE STORM: CITY OF WILSONVILLE SEWER: CITY OF WILSONVILLE POWER: PORTLAND GENERAL ELECTRIC GAS: NORTHWEST NATURAL FIRE: TUALATIN VALLEY FIRE & RESCUE

POLICE: CLACKAMAS COUNTY SHERIFF WEST LINN / WILSONVILLE SCHOOL DISTRICT 3JT SCHOOL:

PARKS: CITY OF WILSONVILLE PHONE FRONTIER

WASTE DISPOSAL: REPUBLIC SERVICES

CABLE: COMCAST

BENCHMARK:

OREGON STATE PLANE COORDINATE 5818 LOCATED IN MONUMENT BOX IN CENTERLINE OF TOOZE ROAD .2 MILES WEST OF 110TH.

ELEVATION DATUM: NAVD 88, ELEVATION = 202,991

SHEET INDEX:

- COVER SHEET
- EXISTING CONDITIONS & DEMOLITION PLAN
- SITE / LAND USE PLAN
- PRELIMINARY GRADING & EROSION CONTROL PLAN PRELIMINARY COMPOSITE UTILITY PLAN
- PRELIMINARY CIRCULATION PLAN
- PRELIMINARY PARKING PLAN
- PRELIMINARY TREE PRESERVATION PLAN
- PLANTING PLAN



PDP 1C MOD VILLEBOIS VILLAGE MIXED-USE

97223 [T] 503-941-9484

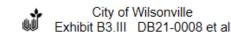
DESCRIPTION

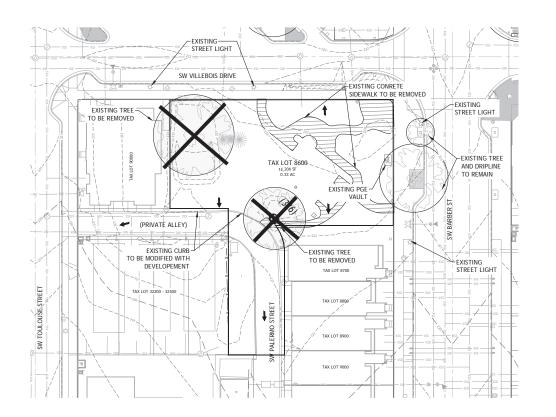
DATE

Preliminary Development Plan

> COVER SHEET

2nd Submittal Date: 05/14/2021







TREE LEGEND:

IMPORTANT GOOD MODERATE POOR

NOT EXAMINED EXISTING TREES TO REMAIN

 \boxtimes

EXISTING TREES LIKELY TO BE REMOVED

EXISTING TREES TO BE REMOVED

TREE PROTECTION FENCING



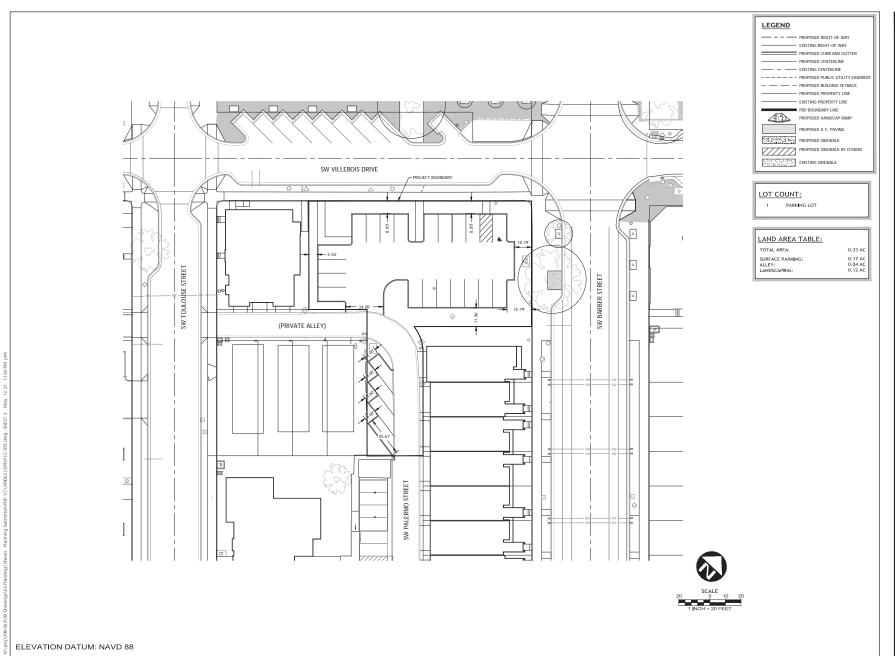


PDP 1C MOD VILLEBOIS VILLAGE MIXED-USE

> Preliminary Development Plan

EXISTING CONDITIONS & DEMOLITION PLAN

2nd Submittal Date: 05/14/2021









(T) 503-941-9484 GEODESIGN, INC

REVISIONS
DATE DESCRIPTION

PDP 1C MOD VILLEBOIS VILLAGE

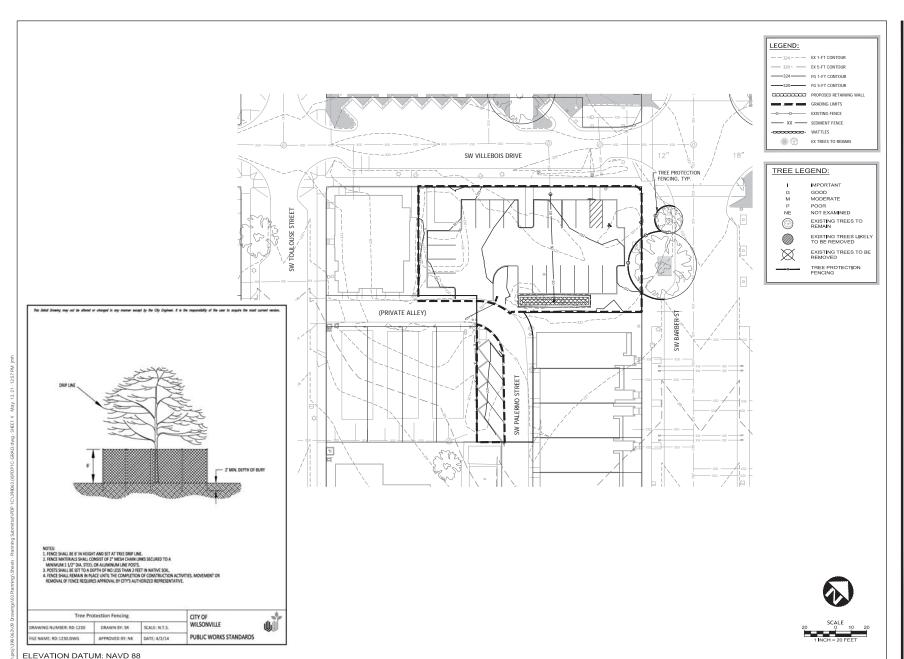
MIXED-USE

Preliminary Development Plan

SITE & LAND USE PLAN

2nd Submittal Date: 05/14/2021

3









12564 SW Main Street Tigard, OR 97223 [T] 503-941-9484 GEODESIGN, INC

REVISIONS DATE

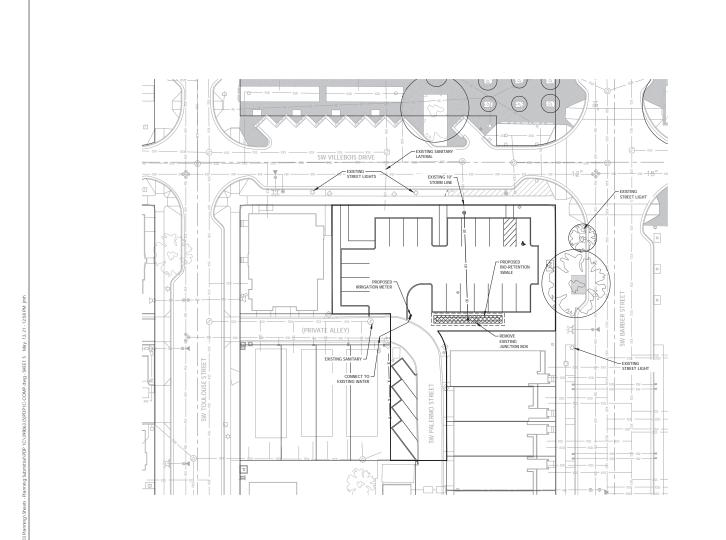
DESCRIPTION

PDP 1C MOD VILLEBOIS VILLAGE MIXED-USE

> Preliminary Development Plan

PRELIMINARY GRADING & EROSION CONTROL PLAN

2nd Submittal Date: 05/14/2021





PDP 1C MOD VILLEBOIS VILLAGE MIXED-USE

ARCHITECTURE

12564 SW Main Street Tigard, OR 97223 [T] 503-941-9484

GEODESIGN, INC

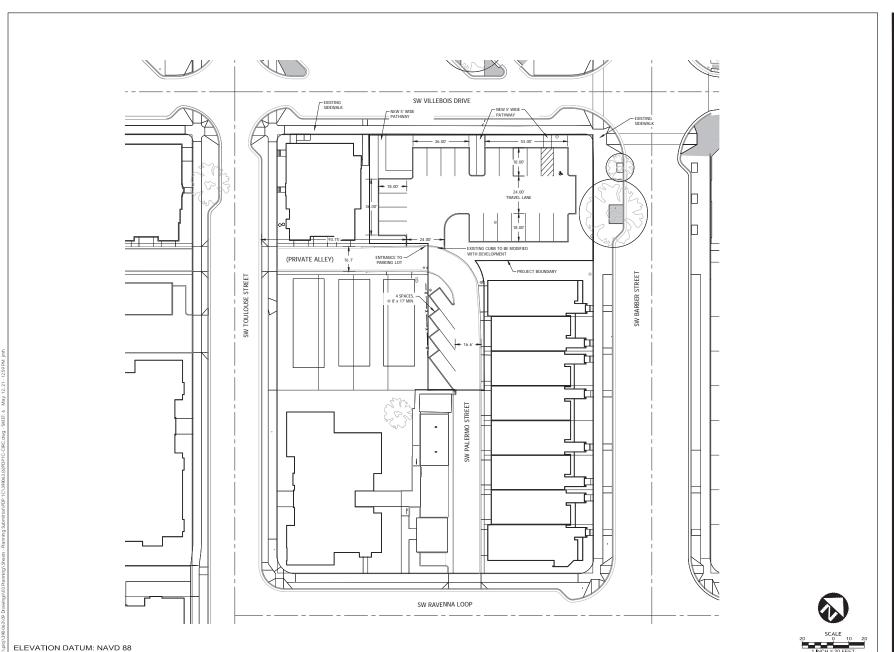
REVISIONS
DATE DESCRIPTION

Preliminary Development Plan

PRELIMINARY COMPOSITE UTILITY PLAN

2nd Submittal Date: 05/14/2021

5









GEODESIGN, INC

REVISIONS DATE DESCRIPTION

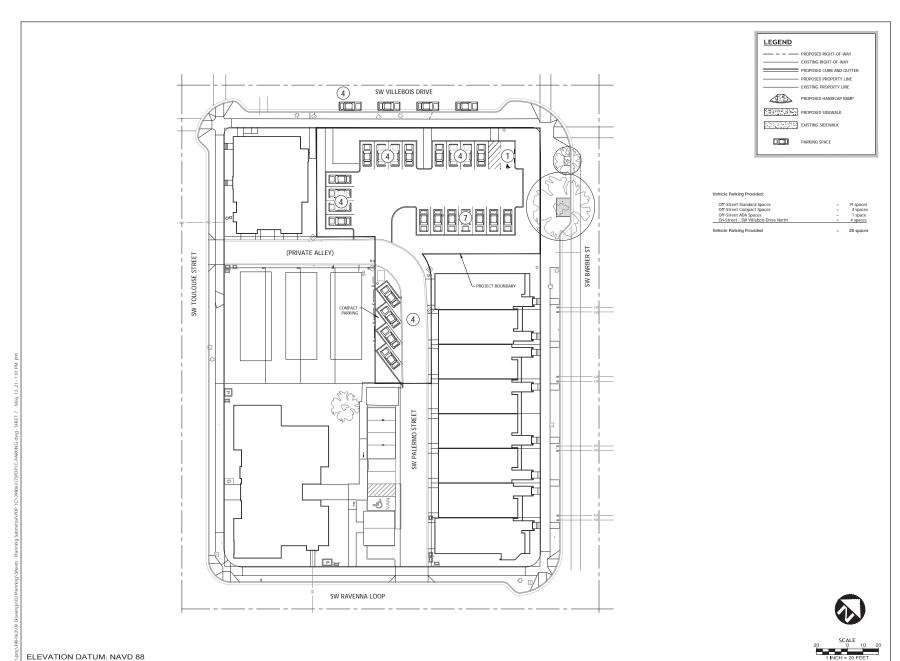
PDP 1C MOD VILLEBOIS VILLAGE MIXED-USE

> Preliminary Development Plan

PRELIMINARY CIRCULATION PLAN

2nd Submittal Date: 05/14/2021









GEODESIGN, INC

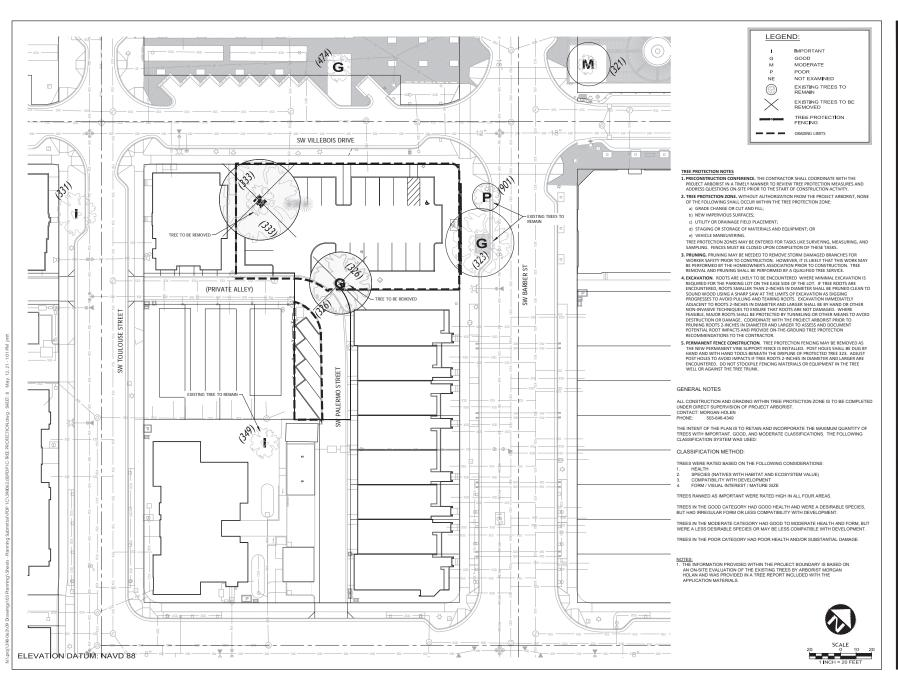
REVISIONS DATE DESCRIPTION

PDP 1C MOD VILLEBOIS VILLAGE MIXED-USE

> Preliminary Development Plan

PRELIMINARY PARKING PLAN

2nd Submittal Date: 05/14/2021









97223 [T] 503-941-9484 GEODESIGN, INC

REVISIONS
DATE DESCRIPTION

PDP 1C MOD VILLEBOIS VILLAGE MIXED-USE

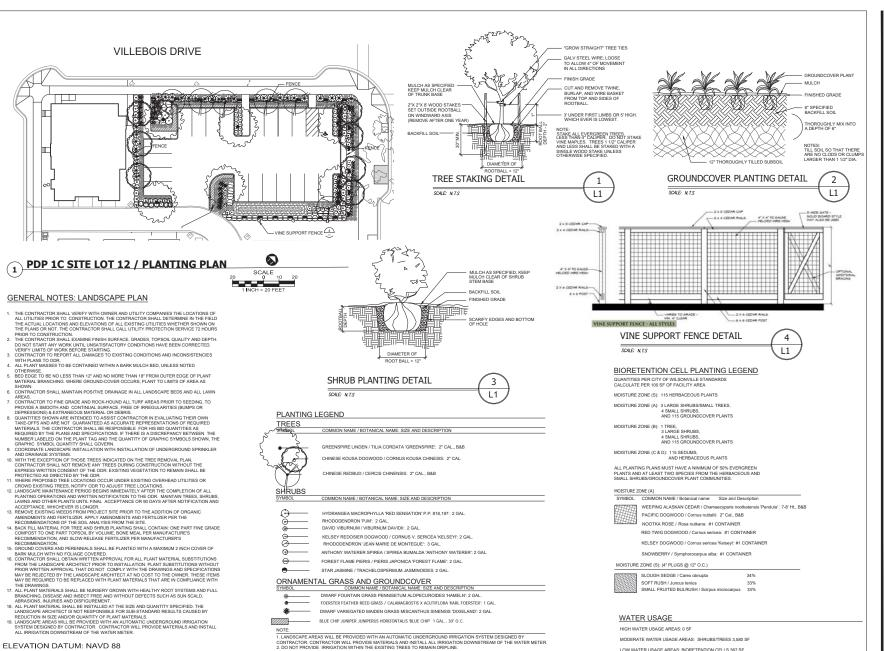
> Preliminary Development Plan

PRELIMINARY TREE PRESERVATION PLAN

2nd Submittal Date:

8

05/14/2021



Villebois

C2K



12564 SW Main Street Tigard, OR 97223 [T] 503-941-9484 GEODESIGN, INC

REVISIONS DATE DESCRIPTION

PDP 1C MOD VILLEBOIS VILLAGE LOT 12

> Final Development Plan

PLANTING PLAN

2nd Submittal Date: 05/14/2021

L1

PHASE 1 CENTRAL MODIFICATION

VILLEBOIS MIXED USE FINAL DEVELOPMENT PLAN

TL 8600, TOWNSHIP 3 SOUTH, RANGE 1 WEST, SECTION 15 W.M. CITY OF WILSONVILLE, OREGON

APPLICANT:

COSTA PACIFIC 14350 SE INDUSTRIAL WAY CLACKAMAS, OR 97015 [P] 503-314-8014 CONTACT: RUDY KADLUB

PLANNER:

PACIFIC COMMUNITY DESIGN. INC. 12564 SW MAIN STREET TIGARD OR 97223 IPI 503-941-9484 CONTACT: STACY CONNERY, AICP

CIVIL ENGINEER:

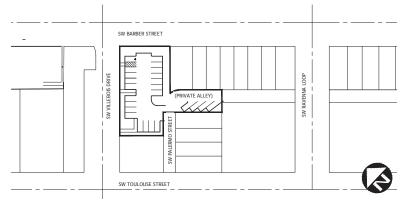
PACIFIC COMMUNITY DESIGN, INC. 12564 SW MAIN STREET TIGARD, OR 97223 [P] 503-941-9484 CONTACT: JAKI HUNT, PE

SURVEYOR:

PACIFIC COMMUNITY DESIGN, INC. 12564 SW MAIN STREET TIGARD, OR 97223 [P] 503-941-9484 CONTACT: TRAVIS JANSEN, PLS, PE

LANDSCAPE ARCHITECT:

PACIFIC COMMUNITY DESIGN, INC 12564 SW MAIN STREET TIGARD, OR 97223 IPI 503-941-9484 CONTACT







-PROJECT SITE

VICINITY MAP

UTILITIES & SERVICES:

WATER: CITY OF WILSONVILLE STORM: CITY OF WILSONVILLE SEWER: CITY OF WILSONVILLE POWER: PORTLAND GENERAL ELECTRIC NORTHWEST NATURAL GAS: TUALATIN VALLEY FIRE & RESCUE FIRE:

POLICE: CLACKAMAS COUNTY SHERIFF WEST LINN / WILSONVILLE SCHOOL DISTRICT 3JT SCHOOL:

PARKS: CITY OF WILSONVILLE PHONE FRONTIER WASTE DISPOSAL: REPUBLIC SERVICES

CABLE: COMCAST

BENCHMARK:

OREGON STATE PLANE COORDINATE 5818 LOCATED IN MONUMENT BOX IN CENTERLINE OF TOOZE ROAD .2 MILES WEST OF 110TH.

ELEVATION DATUM: NAVD 88, ELEVATION = 202,991

SHEET INDEX:

- COVER SHEET
- PRELIMINARY PARKING PLAN
- PLANTING PLAN







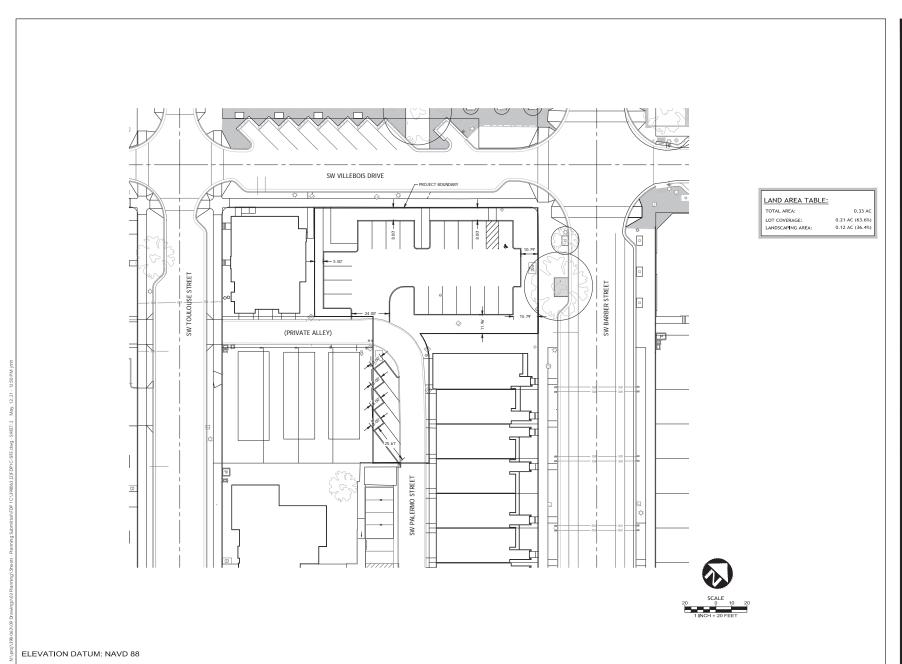
DATE DESCRIPTION

PDP 1C MOD VILLEBOIS VILLAGE MIXED-USE

> Final Development Plan

> > COVER SHEET

2nd Submittal Date: 05/14/2021









97223 [T] 503-941-9484 GEODESIGN, INC

REVISIONS
DATE DESCRIPTION

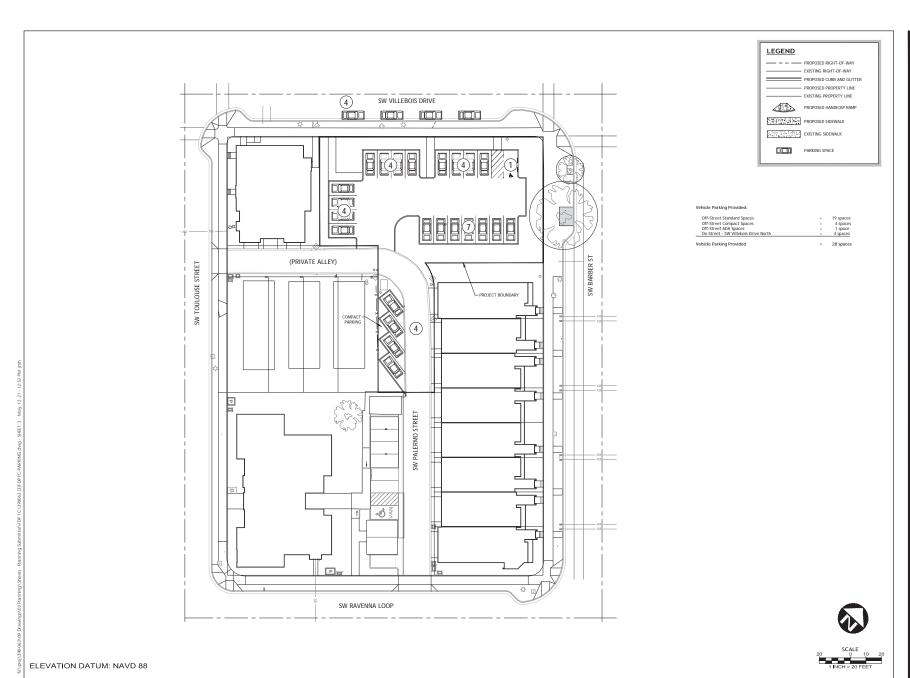
PDP 1C MOD VILLEBOIS VILLAGE MIXED-USE

> Final Development Plan

> SITE PLAN

2nd Submittal Date: 05/14/2021

2









GEODESIGN, INC

REVISIONS
DATE DESCRIPTION

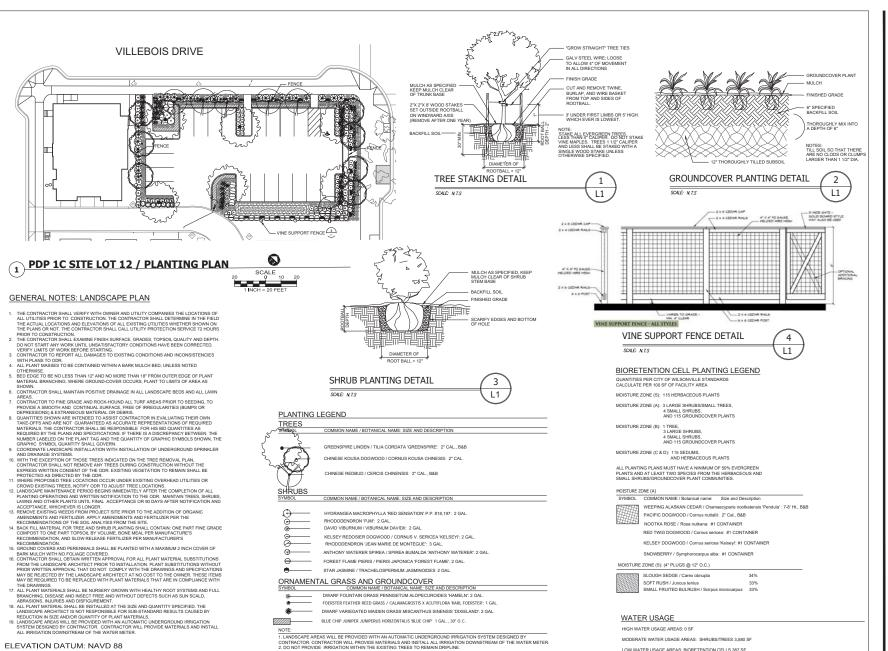
PDP 1C MOD VILLEBOIS VILLAGE MIXED-USE

> Final Development Plan

PRELIMINARY PARKING PLAN

2nd Submittal Date: 05/14/2021

3



Villebois





97223 [T] 503-941-9484 GEODESIGN, INC

REVISIONS
DATE DESCRIPTION

PDP 1C MOD VILLEBOIS VILLAGE LOT 12

> Final Development Plan

PLANTING PLAN

2nd Submittal Date: 05/14/2021

L1