### **ORDINANCE NO. 567**

AN ORDINANCE OF THE CITY OF WILSONVILLE ANNEXING A CERTAIN TRACT OF LAND AND ADJACENT GRAHAM'S FERRY ROAD RIGHT-OF-WAY TO THE CITY OF WILSONVILLE. THE SUBJECT TERRITORY IS IDENTIFIED AS 49.24 ACRES ON TAX LOT 2990 OF SECTION 15, T3S-R1W, CLACKAMAS COUNTY, OREGON, MORE PARTICULARLY DESCRIBED IN ATTACHMENT 1, AND DECLARING AN EMERGENCY. COSTA PACIFIC COMMUNITIES FOR THE STATE OF OREGON, DEPARTMENT OF ADMINISTRATIVE SERVICES, PETITIONER.

WHEREAS, the City received written consent from not less than a majority of electors in the territory proposed to be annexed and the majority of land owners in the territory proposed to be annexed, as required by ORS 222.125; and

WHEREAS, the annexation was considered by Panel A of the Development Review Board and after a duly advertised public hearing held on June 14, 2004, the Development Review Board recommended to the City Council that the annexation be approved; and

WHEREAS, the City Council dispenses with submitting the question of the proposed annexation to the electors of the City for their approval or rejection as provided for in ORS 222.125; and

WHEREAS, on July 19, 2004, the City Council held a public hearing as required by ORS 222.120 (2) and Metro Code 3.09.050, at which time interested parties were afforded an opportunity to appear and be heard; and

WHEREAS, the full record of the file in the Development Review Board proceedings, Case File No. 04DB07, has been entered into the record of these proceedings before the City Council; and

WHEREAS, reports were prepared as required by law, and the City Council having considered the reports and record of the public hearing, does hereby favor the annexation of the

subject territory based on findings and conclusions attached hereto as Attachment 3 (Staff Report to City Council dated July 12, 2004) and Attachment 4 (Development Review Board adopted recommendation, resolution and staff report); and

WHEREAS, the annexation is not contested by any necessary party.

NOW, THEREFORE, THE CITY OF WILSONVILLE ORDAIN AS FOLLOWS:

Section 1. <u>Findings</u>. The above recitals and Attachments 3 and 4, incorporated by reference as though fully set forth, are hereby adopted as findings of fact and conclusions of law.

Section 2. Order. The territory described in Attachment 1 (Legal Description) and depicted on Attachment 2 (Map of area to be annexed), is hereby declared annexed to the City of Wilsonville.

Section 2. <u>Administrative Direction</u>. The City Recorder shall immediately file a certified copy of this ordinance with Metro and other agencies required by Metro Code Chapter 3.09.050(g) and ORS 222.005.

Section 3. Effective Date. The City Council hereby determines that the effective date of this annexation must precede August 4, 2004, a date which, under ORS 222.040, defines a period 90 days prior to the next general election, within which annexation effective dates are delayed. It is critical that the annexation records be filed with the Secretary of State prior to the statutory period because the costs of a delay in the city's assumption of jurisdiction to timely process pending planning and development applications are excessive. Because time is of the essence, an emergency exists and it is in the public interest that this Ordinance shall take effect immediately upon final reading and passage by the Council.

SUBMITTED to the Wilsonville City Council and read for the first time at a regular meeting thereof on the 19th day of July, 2004, commencing at the hour of 7:00PM at the Wilsonville Community Center, and scheduled for second reading on July 20, 2004 at a special meeting of the Council commencing at the hour of 5:30 P.M. at the Wilsonville City Hall.

Sandra C. King, CMC, City Recorder

ENACTED by the City Council on the 20th day of July, 2004, by the following votes:

Yes: -3-

No: -0-

Sandra C. King, Sandra C. King, CMC, City Recorder

DATED and signed by the City Council President this 20<sup>th</sup> day of July 2004.

ALAN KIRK, CITY COUNCIL PRESIDENT

### **SUMMARY OF VOTES:**

Mayor Lehan

Excused

City Council President Kirk Yes

Councilor Holt

Councilor Scott-Tabb

**Excused** 

Councilor Knapp

Yes

# Attachments:

Attachment 1: Legal Description

Attachment 2: Map of Area to be Annexed

Attachment 3: Staff Report to City Council dated July 12, 2004

Attachment 4: Development Review Board Adopted Recommendation, Resolution and Staff Report

REGISTERED PROFESSIONAL LAND SURVEYOR

CREGON
JULY 14, 1998
JEAN M DALRYMPLE FERSON
2875
DIS 12-31-0 S

JULY 19, 2004

LEGAL DESCRIPTION
ANNEXATION WEST VILLEBOIS
CITY OF WILSONVILLE

JOB NO. 398-012

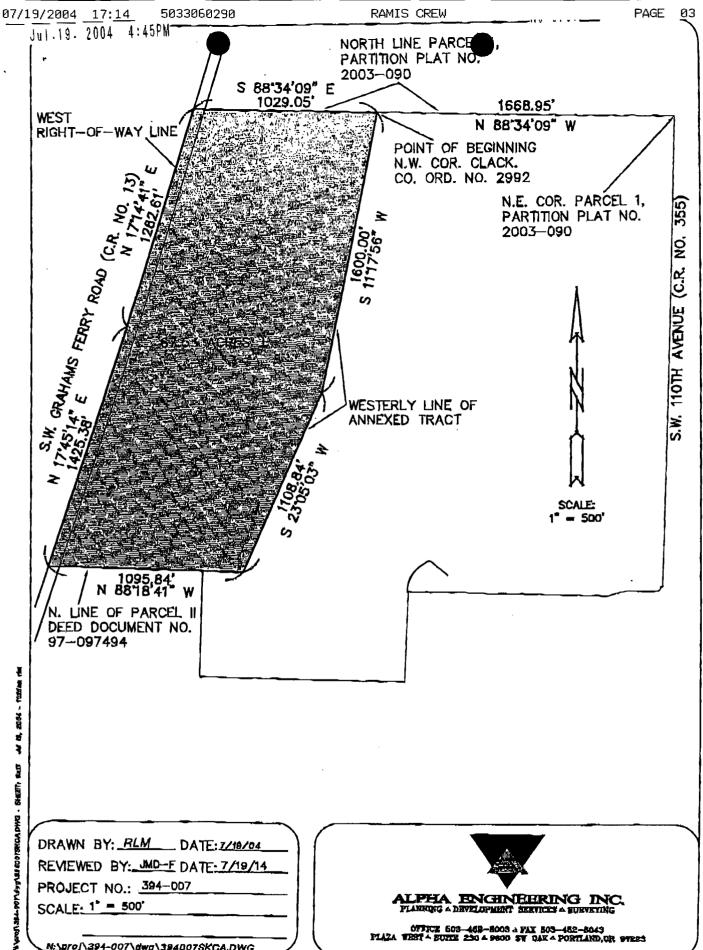
A TRACT OF LAND SITUATED IN THE NORTHWEST AND SOUTHWEST ONE-QUARTERS OF SECTION 15, TOWNSHIP 3 SOUTH, RANGE 1 WEST, WILLAMETTE MERIDIAN, CLACKAMAS COUNTY, OREGON, AND BEING MORE PARTICULARLY DESCRIBED AS FOLLOWS:


BEGINNING AT THE NORTHEAST CORNER OF PARCEL 1, PARTITION PLAT NO. 2003-090, CLACKAMAS COUNTY SURVEY RECORDS; THENCE ALONG THE NORTH LINE OF SAID PARCEL 1, NORTH 88°34'09" WEST, 1668.95 FEET TO THE NORTHWEST CORNER OF THAT TRACT OF LAND ANNEXED TO THE CITY OF WILSONVILLE IN CLACKAMAS COUNTY ORDINANCE NUMBER 2992, DATED DECEMBER 29, 1991 AND BEING THE POINT OF BEGINNING; THENCE ALONG THE WESTERLY LINE OF SAID TRACT, SOUTH 11°17'56" WEST, 1600.00 FEET; THENCE SOUTH 23°05'03" WEST, 1108.84 FEET TO AN ANGLE POINT IN SAID TRACT BOUNDARY, ON THE EASTERLY EXTENSION OF THE NORTH LINE OF THE PROPERTY DESCRIBED AS PARCEL II IN DEED DOCUMENT 97-097494, CLACKAMAS COUNTY DEED RECORDS; THENCE ALONG THE EASTERLY EXTENSION OF THE NORTHERLY LINE OF SAID PROPERTY, THE NORTHERLY LINE AND THE WESTERLY EXTENSION OF THE NORTHERLY LINE OF SAID PROPERTY, NORTH 88°18'41" WEST, 1095.84 FEET, TO A POINT ON THE WESTERLY RIGHT-OF-WAY LINE OF S.W. GRAHAMS FERRY ROAD (COUNTY ROAD NO. 13); THENCE ALONG SAID WESTERLY RIGHT-OF-WAY LINE NORTH 17°45'14" EAST, 1425.38 FEET TO AN ANGLE POINT IN SAID RIGHT-OF-WAY; THENCE NORTH 17°14'41" EAST, 1282.61 FEET TO A POINT ON THE WESTERLY EXTENSION OF THE NORTH LINE OF PARCEL 1, PARTITION PLAT 2003-090, CLACKAMAS COUNTY SURVEY RECORDS; THENCE LEAVING SAID RIGHT-OF-WAY LINE, ALONG THE WESTERLY EXTENSION OF AND THE NORTH LINE OF SAID PARCEL 1, SOUTH 88°34'09" EAST, 1029.05 FEET TO THE POINT OF BEGINNING.

CONTAINS 67.53 ACRES MORE OR LESS.

BASIS OF BEARINGS PER PARTITION PLAT 2003-090, CLACKAMAS COUNTY SURVEY RECORDS.

N-\prof\398-012\Word\39812AnnexationW\_LEG.doc





OFFICE 608-468-8003 a FAX 503-452-8043
PLAZA WEST A SUITE 230 A 9600 SW DAK A PORTLAND, OR SWESS

# WILSONVILLE PLANNING DIVISION STAFF REPORT

Date of Report:

July 12, 2004

**Hearing Date:** 

July 19, 2004

To:

Honorable Mayor and City Council

**Application No.:** 

04DB07

Applicant:

Costa Pacific Communities

Owner:

State of Oregon, Department of Administration

Staff Reviewer:

Blaise Edmonds, Manager of Current Planning

SUMMARY:

Proposed annexation to the City of Wilsonville of 49.24 acres and adjacent Grahams Ferry Road right-of-way. The site is identified as Tax Lot 2990 of Section 15 T3S-R1W.generally bounded on the west by Graham's Ferry Road; specifically, this property is identified in Attachment 1.

**RECOMMENDATION:** 

The Development Review Board recommends that the City Council

approve annexing the selected property.

**BACKGROUND**: Planning Files 02PC06 and 02PC07A. By adoption of the Villebois Village Concept Plan, the City has an ancillary document to the Wilsonville Comprehensive Plan and a refinement to the 1996 Dammasch Area Transportation-Efficient Land Use Plan for 520 acres within the Metro Urban Growth Boundary. Planning Files 02PC07A (Ordinance No 553) authorized a new implementing Plan Map designation, "Residential-Village." Ordinance No's 553, 554 and 555 provides the justification and findings for application of the newly created "Village" Zone to several properties.

The proposed annexation falls under conceptual plan approved in 02PC06. The proposed annexation also falls under the approval of the Comprehensive Plan Text and Comprehensive Plan Map Amendments in 02PC07. When development is proposed it will also fall under the Village (V) zone criteria in 02PC08 and the V zone.

CRITERIA: Wilsonville Comprehensive Plan: Goal 1.1, Policy 1.1.1, Implementation Measure 1.1.1.e, Goal 2.1, Policy 2.1.1, Implementation Measures 2.1.1.b, 2.1.1.c, 2.1.1.d, 2.1.1.f, Policy 2.2.1, Implementation Measures 2.2.1.a, 2.2.1.b. 2.2.2.e, 3.1.2.f, 3.1.10.a, 4.1.5.b, Policy 4.1.6, Implementation Measures 4.1.6.a, 4.1.6.b, 4.1.6.c, 4.1.6.d; Villebois Village Concept Plan; Residential-Village Designation.

Planning and Land Development Ordinance: Section 4.008: Application Procedures in General; Section 4.012: Public Hearing Notices; Hearing Procedures; Section 4.031: Authority of the Development Review Board; Section 4.013: Section 4.032(.01)(B); Section 4.033: Authority of City Council; Section 4.700: Annexations And Urban Growth Boundary Amendments

City of Wilsonville Transportation Systems Plan.

Metro Code Sections 3.09.040

Metro Functional Plan Titles 1, 2, 3, 6 and 7

Statewide Planning Goals

Oregon Revised Statute 222.111, 222.125, 222.120 and 222.170

LAND USE DESIGNATION: Residential Village.

ZONING DESIGNATION: Clackamas County Zone Map Classification: "Exclusive Farm Use"

#### FINDINGS OF FACT

The applicant has provided findings (Exhibit D), which comply with applicable standards in the Planning and Land Development Ordinance and with the goals, policies and implementation measures of the City of Wilsonville Comprehensive Plan, Metro rules and with the applicable State Statutes. Exhibit D is hereby incorporated into this report as affirmative findings for approval.

These Findings are derived from the review of applicable City, Metro, and State land use requirements for the proposed annexation. It reviews the appropriate sections of the supporting documentation for this application (Villebois Concept Plan, Revised Comprehensive Plan policies, amended Comprehensive Plan Map (Ordinances No's 553, 554 and 555)). It finds the proposed annexation complements and is consistent with the support documents.

The applicant is seeking to annex approximately 49 acres of land and the adjacent Graham's Ferry Road into the City of Wilsonville. The applicant will follow up with a separate application for Zone Map Amendment to apply Village zone designation, which require separate public hearings. The subject territory is designated "Residential Village" on the Comprehensive Plan Map.

The proposed annexation meets Oregon Revised Statutes 222.111(3), ORS 222.120, ORS 222.125 and ORS 222.170 for annexation including the double majority provisions. To date, no one with standing has objected to the annexation.

Through development and finance agreements, primary facilities, i.e., roadways, water and sanitary sewer will be available and will be of adequate size to serve the subject territory. Thus, adequate facilities will be provided.

All State Goals have been met as far as possible with an annexation as proposed. The Goals have been met and annexation would be consistent with the goals.

The proposal is consistent with the Clackamas County – City of Wilsonville Urban Growth Management Plan, which requires the city to notify Clackamas County of any annexation decisions.

The proposed annexation is consistent with the Wilsonville Comprehensive Plan as well as the Clackamas County Comprehensive Plan. Specifically the extensive notice requirement particularly emphasizing notice to owners and residents is consistent with the Wilsonville Comprehensive Plan emphasis on citizen involvement.

The proposed annexation meets Metro Code Section 3.09. Metro Code 3.09.050 (d)(l) requires the Council's findings to address consistency with applicable provisions of urban service agreements or annexation plans adopted, which have been demonstrated by the applicant.

Metro Code 3.09.050(d)(5) states that another criterion to be addressed is "Whether the proposed change will promote or not interfere with the timely, orderly and economic provision of public facilities and services." The subject territory will be part of a development agreement and finance plan to assure services adequate to serve this area. Therefore the proposed annexation promotes the timely, orderly and economic provision of services.

The public interest is best served by granting the annexation at this time.

#### **CONCLUSIONARY FINDINGS**

#### Vicinity Information:

1. The proposed annexation is 49.24 acres including adjacent Grahams Ferry Road. The subject territory abuts the Dammasch State hospital property at the west. The subject territory is presently subject to the Clackamas County Zoning. The subject territory is within the City Urban Growth Boundary known as "Area B" on the Comprehensive Plan Map.

# Wilsonville Planning and Land Development Ordinance

Section 4.700. Procedures relating to the processing of requests for annexation and urban growth boundary amendments.

Finding:

1. The City of Wilsonville is located within the Portland Metropolitan Area, and is therefore subject to regional government requirements affecting changes to the city limits and changes to the Urban Growth Boundary (UGB) around Wilsonville. The City has the authority to annex properties as prescribed in State law, but the City's role in determining the UGB is primarily advisory to Metro,

as provided in Oregon Revised Statutes. The following procedures will be used to aid-the City Council in formulating recommendations to those regional entities.

A. Proponents of such changes shall provide the Planning Director with all necessary maps and written information to allow for review by city decision makers. The Planning Director, after consultation with the City Attorney, will determine whether each given request is quasi-judicial or legislative in nature and will make the necessary arrangements for review based upon that determination.

# Finding:

- 2. The proposed annexation is wholly within the existing Urban Growth Boundary. No UGB expansion is proposed. The applicant has provided the Planning Director with all necessary maps and written information to allow for review by city decision-makers. The City has determined that the proposed annexation is quasi-judicial in nature and has made the necessary arrangements for review to the Development Review Board and City Council based upon that determination.
  - B. Written information submitted with each request shall include an analysis of the relationship between the proposal and the City's Comprehensive Plan, applicable statutes, as well as the Statewide Planning Goals and any officially adopted regional plan that may be applicable.

### Finding:

- 3. The findings and conclusions incorporated within this report includes an analysis of the relationship between the proposal and the City's Comprehensive Plan, applicable statutes, as well as the Statewide Planning Goals and any officially adopted regional plan and policies that may be applicable.
  - C. The Planning Director shall review the information submitted by the proponents and will prepare a written report for the review of the City Council and the Planning Commission or Development Review Board. If the Director determines that the information submitted by the proponents does not adequately support the request, this shall be stated in the Director's staff report.

# Finding:

- 4. The Planning Director has reviewed the information submitted by the applicant and has prepared a written report for the review of the Development Review Board and City Council. The Planning Director has determined that the information submitted by the applicant supports the request.
  - D. If the Development Review Board, Planning Commission, or City Council determine that the information submitted by the proponents does not adequately support the request, the City Council may oppose the request to the regional entity having the final decision making authority.

#### Finding:

5. The City Council will determine that the information submitted adequately supports the request.

(.02) Each quasi-judicial request shall be reviewed by the Development Review Board, which shall make a recommendation to the City Council after concluding a public hearing on the proposal.

# Finding:

- 6. The Development Review Board and the City Council in a quasi-judicial procedure are reviewing the proposed annexation.
  - (.03) Each legislative request shall be reviewed by the Planning Commission, which shall make a recommendation to the City Council after concluding a public hearing on the proposal.

# Finding:

- 7. The Planning Director has determined that the proposed annexation is a quasi-judicial request, which affects a small area of the western section of Wilsonville.
  - (.04) The City Council shall consider the information in the record of the Development Review Board or Planning Commission and shall, after concluding a public hearing on the request, determine the appropriate course of action. That course of action may be:
  - A In the case of a proposed amendment to the Regional Urban Growth Boundary: forward its recommendation in the form of a Resolution to the Metro Council.
  - B. In the case of a proposed annexation to the City, select from the following as allowed by State Law (ORS 222):
  - 1. Take no action;
  - 2. Declare the subject property, or some portion thereof, to be annexed; (alternative selected by the City)
  - 3. Set the matter for election of the voters residing within the affected territory; or
  - 4. Set the matter for election of City voters.

# Finding:

- 8. The applicant has submitted evidence that there are no residents on the property, thus the requirements for double majority has been met.
  - (.05) The City Council may adopt a development agreement with the owners of property that is proposed for annexation to the City, and such agreement may include an agreement to annex at a future date. A development agreement with an agreement to annex shall be subject to the same procedural requirement as other annexations in terms of staff report preparation, public review, and public hearings.

### Finding:

9. The City is has approved a development and finance agreements with the developers of Villebois Village regarding development of utility and road services.

Subsection 4.140.09(J)(3): Public facilities:

# Finding:

10. Though approved development and finance agreements the subject territory can be served by full city utilities, which includes water and sanitary sewer.

Subsection 4.140.09(J)(2): Traffic

### Findings:

- The annexation includes Graham's Ferry Road to provide connectivity to the City and Interstate networks. The City's transportation system, SMART, will service the subject territory once it is developed and connected to other areas. The subject territory with improvements suggested by the Transportation Systems Plan can meet the City of Wilsonville "D" Level of Service (LOS 'D') at major intersections in the city.
- 12. The proposal has met all the criteria set forth in Section 4.700 for approval.

# OREGON REVISED STATUTES (ORS) 222.111, 222.120, 222.125 and 222.170: CITY BOUNDARY CHANGES; MERGERS & CONSOLIDATIONS.

- 222.111 Authority and procedure for annexation, generally.
- 222.120 Procedure without election by city electors; hearing; ordinance subject to referendum.
- 222.125 Annexation by consent of all Owners of land and majority of electors; Proclamation of annexation.
- 222.170 Effect of consent to annexation by territory; proclamation with and without city election.
- 222.120 Procedure without election by city electors; hearing; ordinance subject to referendum.
  - (1) Except when expressly required to do so by the city charter, the legislative body of a city is not required to submit a proposal for annexation of territory to the electors of the city for their approval or rejection.
  - (2) When the legislative body of the city elects to dispense with submitting the question of the proposed annexation to the electors of the 'city, the legislative body of the city shall fix a day for a public hearing before the legislative body at which time the electors of the city may appear and be heard on the question of annexation,
  - (3) The city legislative body shall cause notice of the hearing to be published once each week for two successive weeks prior to the day of hearing, in a newspaper of general circulation in the city, and shall cause notices of the hearing to be posted in four public places in the city for a like period.
  - (4) After the hearing, the city legislative body may, by an ordinance containing a legal description of the territory in question:

- (a) Declare that the territory is annexed to the city upon the condition that the majority of the votes cast in the territory is in favor of annexation;
- (b) Declare that the territory is annexed to the city where electors or landowners in the contiguous territory consented in writing to such annexation, as Provided in ORS 222.125 or 222.170, prior to the public hearing held under subsection (2) of this section; or
- (c) Declare that the territory is annexed to the city where the Health Division, prior to the Public hearing held under subsection (1) of this section, has issued a finding that a danger to public health exists because of conditions within the territory as provided by ORS 222.840 to 222.915.
- (5) If the territory described in the ordinance issued under subsection (4) of this section is a part less than the entire area -of a district named in ORS 222.510, the ordinance may also declare that the territory is withdrawn from the district on the effective date of the annexation or on any subsequent date specified in the ordinance. However, if the affective district is a district named is ORS 222.465, the effective date of the withdrawal of territory shall be determined as provided in ORS 222.465.
- (6) The ordinance referred to in subsection (4) of this section is subject to referendum.
- (7) For the purpose of this section, ORS 222.125 and 222.170 11 owner" or "landowner" means the legal owner of record or where there is a recorded land contract which is in force, the purchaser thereunder. If there is a multiple ownership in a parcel of land each consenting owner shall be counted as a fraction to the same extent as the interest of the owner in the land bears in relation to the interest of the other owners and the same fraction shall be applied to the parcel's land mass and assessed value for purposes of the consent petition. If a corporation owns land in territory proposed to be annexed, the corporation shall be considered the individual owner of that land.

# 222.125 Annexation by consent of all Owners of land and majority of electors; Proclamation of annexation.

The legislative body of a city need not call or hold an election in the city or in any contiguous territory proposed to be annexed or hold the hearing other-wise required under ORS 222.120 when all of the owners of land in that territory and not less than 50 percent of the electors, if any, residing in the territory consent in writing to the annexation of the land in the territory and file a statement of their consent with the legislative body. Upon receiving written consent to annexation by owners and electors under this section, the legislative body of the city, by resolution or ordinance, may set the final boundaries of the area to be annexed by a legal description and proclaim the annexation.

# 222.170 Effect of consent to annexation by territory; proclamation with and without city election.

(1) The legislative body of the city need not call or hold an election in any contiguous territory proposed to be annexed if more than half of the owners of land in the territory, who also own more than half of the land in the contiguous territory and of real property therein representing more than half of the assessed value of all real property in the contiguous territory consent in writing to the annexation of their land in the territory and file a statement of their consent with the legislative body on or before the day:

- (a) The public hearing is held under ORS 222.120, if the city legislative body dispenses with submitting the question to the electors of the city; or
- (b) The city legislative body orders the annexation election in the city under ORS 222.111, if the city legislative body submits the question to the electors of the city.
- (2) The legislative body of the city need not call or hold an election in any contiguous territory proposed to be annexed if a majority of the electors registered in the territory proposed to be annexed consent in writing to annexation and the owners of more than half of the land in that territory consent in writing to the annexation of their land and those owners and electors file a statement of their consent with the legislative body on or before the day:
  - (a) The public hearing is held under ORS 222.120, if the city legislative body dispenses with submitting the question to the electors of the city; or
  - (b) The city legislative body orders the annexation election in the city under ORS 222.111, if the city legislative body submits the question to the electors of the city.
- (3) If the city legislative body has not dispensed with submitting the question to the annexation, or if the city legislative body has previously dispensed with submitting the question to the electors of the city as provided in ORS 222.120, the legislative body, by resolution or ordinance, shall set the final boundaries of the area to be annexed by a legal description and proclaim the annexation. Real property that is publicly owned, is the right of way for a public utility telecommunications utility or railroad or is exempt from ad valorem taxation shall not be considered when determining the number of owners, the area of land or the assessed valuation required to grant consent to annexation under this section unless the owner of such property files a statement consenting or opposing annexation with the legislative body of the city on or before a day described in subsection (1) of this section.

### Findings:

- The applicant has filed an application requesting that certain property and Graham's Ferry Road right-of-way be annexed to the City of Wilsonville. Upon receipt of the application the City of Wilsonville twice published and posted notice of the public hearing. The Development Review Board action of this request is a recommendation for approval to the City Council. In accordance with ORS 222.120(3), the office of the City Council has caused notice of the hearing to be published once each week for two successive weeks prior to the hearings, in a newspaper of general circulation in the city, and will cause notices of the hearing to be posted in four public places in the city for a like period. The annexation is being processed under ORS 222.125 under the "double majority" procedure. The applicant has submitted evidence that there are no residents on the property. The requirements for double majority are met.
- 14. Intensive development requires high level of community services and controls. When areas become urbanized and require the full range of community services, priorities are required regarding the type and levels of services that the residents need and desire. In most cases, a single governmental agency is better able to assess the financial resources and therefore is the best mechanism for establishing community service priorities. It is the intent of the City of Wilsonville to provide the widest range of necessary services consistent with the approved finance plan and development agreement.

- 15. The proposed annexation would not result in duplications in services. The proposed annexation will assure adequate quality and quantity of public services.
- 16. The findings in this report and in Exhibit 'D' demonstrate below that the proposed annexation is consistent with the City of Wilsonville Comprehensive Plan and is in conformance with State Planning Goals. The City has considered the applicable Goals, Policies and Implementation Measures of the Wilsonville Comprehensive Plan, and the timing, phasing and availability of services in reviewing the proposed annexation determination.
- 17. The subject territory to be annexed is not within or will be annexed to another city.
- 18. The subject territory to be annexed is within a district that will not be included within or annexed to another district. The subject territory to be annexed contains 49.24 acres.
- 19. Upon annexation to the City the land is automatically annexed to Metro under ORS 199.510(2)(c). The subject territory is within Urban Growth Boundary and Metro's Jurisdictional Boundary.
- 20. The City of Wilsonville Comprehensive Plan has been acknowledged by LCDC.
- 21. Land use planning, building administration, and general governmental services are currently provided by Clackamas County Upon annexation these services will be provided by the City. Appropriate City building setbacks are maintained from public streets.
- 22. The Proposal is consistent with regional, county, and city planning.

#### **Public Facilities and Services:**

23. <u>Transportation.</u> The primary transportation provider in this vicinity will be the City. Clackamas County plans to turn over jurisdiction of the annexed portion of Graham's Ferry Road to Wilsonville. This includes responsibility for improving and maintaining streets in the vicinity, as well as the provision of transit services through South Metro Area Rapid Transit (SMART), a city operation. Transportation services are coordinated with Clackamas County (with continuing responsibility for the roads surrounding of the subject territory) and with the Oregon Department of Transportation (1-5 Wilsonville//Stafford Interchanges).

#### Streets

24. The subject territory currently is included within the Wilsonville Comprehensive Plan. The Graham's Ferry Road frontage will be improved to meet the City Public Works standards with curbs and sidewalk as part of the Villebois Village Plan.

#### Transit

25. Transit service may be provided by Wilsonville - Southern Metro Area Rapid Transport (SMART), making connections to Tri Met and Salem.

#### Pedestrian and Bicycle Routes

- Once improved, the sidewalk and pathway system in the general western Wilsonville area, including planned improvements, will provide good connections between the site and surrounding neighborhoods. On-street bike lanes and separate bicycle routes are planned in the area to serve both commuting and recreational purposes. The subject territory will be linked with the pedestrian and bike route system.
- 27. The applicant has worked with the city staff and representatives from service agencies to determine the adequacy of all services and facilities needed to support the subject territory. As indicated above, all services can be provided efficiently. Upon annexation by the city of Wilsonville, the urban service providers will be as follows:

Water: Wilsonville

Sanitary sewer: Wilsonville Storm sewer: Wilsonville

Police: Clackamas County Sheriff, under contract with Wilsonville Fire: Tualatin Valley Fire and Rescue, under contract with Wilsonville

School District: Sherwood School District

Parks: Wilsonville

Library/Government Services: Wilsonville

28. All urban-level services are provided. These services include the following:

Water. The city has made special arrangements with the developers of Villebois Village to assure that adequate water will be available. A major public water line will be extended to serve the subject territory.

<u>Sanitary sewer</u>. A major public sanitary sewer line will be extended to serve the subject territory. The city has expanded and improved its wastewater treatment plant to accommodate community growth.

Storm drainage. The subject territory served by a storm water drainage system. A combination of on-site storm water detention and use of the natural drainage ways is expected to meet the storm sewer needs of the subject territory.

<u>Fire and Police</u>. The Tualatin Valley Fire and Rescue District provide fire protection services to the subject territory and all properties in the city. The subject territory is within the Tualatin Valley Fire and Rescue District. Since the subject territory is already in the district, this service will not be altered by the annexation. The district operates under contract with the city with a fire station located on Kinsman Road, approximately one mile from the site.

<u>Police.</u> The Clackamas County Sheriff's Department will provide police service to the subject territory and all properties in the city. This service is provided under contract between the county and the city. The Clackamas County Sheriff's Department maintains a station at SW Elligsen Road with officers specifically assigned to the community.

<u>Schools.</u> School services are and will continue to be provided to the subject territory by the Sherwood School and Wilsonville –West Linn School districts.

# CONSISTENCY WITH THE WILSONVILLE COMPREHENSIVE PLAN

29. The relevant plan goals, policies and implementation measures for this application are identified, followed by response findings that were prepared by the applicant (Exhibit D) about how the proposed annexation of the subject territory and the proposed Public Facilities plan and zone designations are consistent with the Wilsonville Comprehensive Plan. Exhibit D is hereby incorporated into this report as affirmative findings for approval.

#### **CONCLUSIONS**

The applicant is seeking to annex 49.24 acres and Graham's Ferry Road right-of-way into the City of Wilsonville. The applicant will follow up with an application for Zone Map amendment to apply the Village land use designation, which will require separate public hearings.

The findings in this report meet the Comprehensive Plan and with the applicable standards in the Planning and Land Development Ordinance and with the goals, policies and implementation measures of the City of Wilsonville Comprehensive Plan.

Primary facilities, i.e., roads and sidewalks, water and sanitary sewer, are available and are of adequate size to serve the subject territory.

The proposed annexation meets Oregon Revised Statutes 222.111, ORS 222.120, ORS 222.125 and ORS 222.170 for annexation.

The location, design, size and uses are such that traffic generated on the subject territory can be accommodated safely and without congestion on existing City of Wilsonville or immediately planned arterial or collector streets.

All State Goals have been met as far as possible with an annexation as proposed. The Goals have been met and annexation would be consistent with the goals.

The proposal is consistent with the Clackamas County – City of Wilsonville Urban Growth Management Plan, which requires the city to notify Clackamas County of any annexation decisions.

The proposed annexation is consistent with the Wilsonville Comprehensive Plan as well as the Clackamas County Comprehensive Plan. Specifically the extensive notice requirement particularly emphasizing notice to owners and residents is consistent with the Wilsonville Comprehensive Plan emphasis on citizen involvement.

Metro Code 3.09.050 (d)(l) requires the Council's findings to address consistency with applicable provisions of urban service agreements or annexation plans adopted pursuant to ORS 195, which has been demonstrated by the applicant.

Metro Code 3.09.050(d)(5) states that another criterion to be addressed is "Whether the proposed change will promote or not interfere with the timely, orderly and economic provision of public facilities and services." City services are adequate to serve this area. Therefore the proposed annexation promotes the timely, orderly and economic provision of services.

The public interest is best served by granting the annexation at this time.

# EXHIBITS 04DB07

The following Exhibits are hereby entered into the public record by the City Council as confirmation of its consideration of the application as submitted.

Attachment 1: Legal Description

Attachment 2: Map of area to be annexed

Attachment 3: Staff Report to City Council dated July 12, 2004

Attachment 4: Development Review Board record including DRB Recommendation, Resolution 04DB07

and Adopted DRB Staff Report,

30000 SW Town Center Loop E Wilsonville, Oregon 97070 (503) 682-1011 (503) 682-1015 Fax (503) 682-0843 TDD

# RECOMMENDATION TO CITY COUNCIL

# DEVELOPMENT REVIEW BOARD PANEL A

Project Name:

Annexation of selected property relative to the Villebois Village

Case File No.:

04DB07

Applicant/Owner:

Costa Pacific Communities for the State of Oregon Department of

Administration

Proposed Action:

Annexation to the City of Wilsonville of 49.24 acres and adjacent

Grahams Ferry Road right-of-way

Property Description: 49.24 acres generally bounded on the west by Graham's Ferry

Road on Tax Lot 2990, Section 15, T3S-RIW, Clackamas County,

Oregon.

On June 14, 2004, at the meeting of the Development Review Board Panel A, the following action was granted on the above-referenced proposed development application.

- The DRB recommends that the City Council approve an annexation to the City of Wilsonville of 49.24 acres, Tax Lot 2990, Section 15, T3S-RIW, Clackamas County, Oregon, as depicted on Exhibit D, and adjacent Graham's Ferry Road right-of-way.
- A City Council hearing date is scheduled for July 19, 2004.

Written decision is attached.

For further information, please contact the Wilsonville Planning Division at the Community Development Building, 8445, SW Elligsen road, Wilsonville, Oregon 97070 or phone 503 682-4960.

Attachments: DRB Resolution No. 04DB07 including Exhibit A, Adopted Staff Report.

Attachment 4

# DEVELOPMENT REVIEW BOARD PANEL A RESOLUTION NO. 04DB07

A RESOLUTION OF THE DEVELOPMENT REVIEW BOARD RECOMMENDING THAT THE CITY COUNCIL APPROVE AN ANNEXATION OF APPROXIMATELY 49.24 ACRES AND THE ADJACENT GRAHAM'S FERRY ROAD RIGHT OF WAY, TO THE CITY OF WILSONVILLE. THE SITE IS LOCATED ON TAX LOT 2990, T3S-RIW, CLACKAMAS COUNTY OF SECTION 15; CLACKAMAS COUNTY, OREGON. COSTA PACIFIC COMMUNITIES FOR THE STATE OF OREGON, DEPARTMENT OF ADMINISTRATION, APPLICANTS.

WHEREAS, an application, together with planning exhibits for the above-captioned annexation, has been submitted in accordance with the procedures set forth in Section 4.008(.01) of the Wilsonville Code, and

WHEREAS, the Planning Staff has prepared reports on the above-captioned annexation dated June 7, 2004, and

WHEREAS, said planning exhibits and staff report were duly considered by the Development Review Board at a regularly scheduled meeting conducted on June 14, 2004, at which time exhibits, together with findings and public testimony were entered into the public record, and

WHEREAS, the Development Review Board considered the subject and the recommendations contained in the staff reports, and

WHEREAS, interested parties, if any, have had an opportunity to be heard on the subject.

NOW, THEREFORE, BE IT RESOLVED that the Development Review Board of the City of Wilsonville does hereby recommend that the City Council approve the annexation request and adopts the staff report attached hereto as Exhibit A, with findings, recommendation and conditions of approval contained therein. A City Council public hearing date is scheduled for July 19, 2004.

Diane Seeley, Chair

Development Review Board, Panel A

Attest:

Sally Hartill, Planning Administrative Assistant

Resolution 04DB07
Costa Pacific Communities

Recommendation to City Council

### STAFF REPORT

# WILSONVILLE PLANNING DIVISION Development Review Board Panel A

Date of Report: June 7, 2004

Hearing Date: June 14, 2004

Application No.: 04DB07

**Request:** Proposed annexation to the City of Wilsonville of 49.24 acres and adjacent Grahams Ferry Road right-of-way. Tax Lot 2990 of Section 15 T3S, R1W.

**LOCATION:** Approximately 49.24 acres generally bounded on the west by Graham's Ferry Road; specifically, this property is identified in Exhibit D.

**CRITERIA:** Wilsonville Comprehensive Plan: Goal 1.1, Policy 1.1.1, Implementation Measure 1.1.1.e, Goal 2.1, Policy 2.1.1, Implementation Measures 2.1.1.b, 2.1.1.c, 2.1.1.d, 2.1.1.f, Policy 2.2.1, Implementation Measures 2.2.1.a, 2.2.1.b, 2.2.2.e, 3.1.2.f, 3.1.10.a, 4.1.5.b, Policy 4.1.6, Implementation Measures 4.1.6.a, 4.1.6.b, 4.1.6.c, 4.1.6.d; Villebois Village Concept Plan; Residential-Village Designation.

Planning and Land Development Ordinance: Section 4.008: Application Procedures in General; Section 4.012: Public Hearing Notices; Hearing Procedures; Section 4.031: Authority of the Development Review Board; Section 4.013: Section 4.032(.01)(B); Section 4.033: Authority of City Council; Section 4.700: Annexations And Urban Growth Boundary Amendments

City of Wilsonville Transportation Systems Plan.

Metro Code Sections 3.09.040

Metro Functional Plan Titles 1, 2, 3, 6 and 7

Statewide Planning Goals

Oregon Revised Statute 222.111, 222.125, 222.120 and 222.170

LAND USE DESIGNATION: Residential Village.

ZONING DESIGNATION: Clackamas County Zone Map Classification: "Exclusive Farm Use"

**APPLICANT**: Costa Pacific Communities

OWNER: State of Oregon, Department of Administration

STAFF REVIEWER: Blaise Edmonds, Manager of Current Planning

**DESCRIPTION OF REQUEST:** Proposed annexation to the City of Wilsonville of 49.24 acres and adjacent Grahams Ferry Road right-of-way.

**BACKGROUND**: Planning Files 02PC06 and 02PC07A. By adoption of the Villebois Village Concept Plan, the City has an ancillary document to the Wilsonville Comprehensive Plan and a refinement to the 1996 Dammasch Area Transportation-Efficient Land Use Plan for 520 acres within the Metro Urban Growth Boundary. Planning Files 02PC07A (Ordinance No 553) authorized a new implementing Plan Map designation, "Residential-Village." Ordinance No's 553, 554 and 555 provides the justification and findings for application of the newly created "Village" Zone to several properties.

The proposed annexation falls under conceptual plan approved in 02PC06. The proposed annexation also falls under the approval of the Comprehensive Plan Text and Comprehensive Plan Map Amendments in 02PC07. When development is proposed it will also fall under the Village (V) zone criteria in 02PC08 and the V zone.

**STAFF RECOMMENDATION:** Staff recommends that the Development Review Board forward a recommendation to the City Council approving annexing the selected property.

# FINDINGS OF FACT

The applicant has provided findings (Exhibit D), which comply with applicable standards in the Planning and Land Development Ordinance and with the goals, policies and implementation measures of the City of Wilsonville Comprehensive Plan, Metro rules and with the applicable State Statutes. Exhibit D is hereby incorporated into this report as affirmative findings for approval.

These Findings are derived from the review of applicable City, Metro, and State land use requirements for the proposed annexation. It reviews the appropriate sections of the supporting documentation for this application (Villebois Concept Plan, Revised Comprehensive Plan policies, amended Comprehensive Plan Map (Ordinances No's 553, 554 and 555). It finds the proposed annexation complements and is consistent with the support documents.

The applicant is seeking to annex approximately 49 acres of land and the adjacent Graham's Ferry Road into the City of Wilsonville. The applicant will follow up with a separate application for Zone Map Amendment to apply Village zone designation, which require separate public hearings. The subject territory is designated "Residential Village" on the Comprehensive Plan Map.

The proposed annexation meets Oregon Revised Statutes 222.111(3), ORS 222.120, ORS 222.125 and ORS 222.170 for annexation including the double majority provisions. To date, no one with standing has objected to the annexation.

Through development and finance agreements, primary facilities, i.e., roadways, water and sanitary sewer will be available and will be of adequate size to serve the subject territory. Thus, adequate facilities will be provided.

All State Goals have been met as far as possible with an annexation as proposed. The Goals have been met and annexation would be consistent with the goals.

The proposal is consistent with the Clackamas County – City of Wilsonville Urban Growth Management Plan, which requires the city to notify Clackamas County of any annexation decisions.

The proposed annexation is consistent with the Wilsonville Comprehensive Plan as well as the Clackamas County Comprehensive Plan. Specifically the extensive notice requirement particularly emphasizing notice to owners and residents is consistent with the Wilsonville Comprehensive Plan emphasis on citizen involvement.

The proposed annexation meets Metro Code Section 3.09. Metro Code 3.09.050 (d)(l) requires the Council's findings to address consistency with applicable provisions of urban service agreements or annexation plans adopted, which have been demonstrated by the applicant.

Metro Code 3.09.050(d)(5) states that another criterion to be addressed is "Whether the proposed change will promote or not interfere with the timely, orderly and economic provision of public facilities and services." The subject territory will be part of a development agreement and finance plan to assure services adequate to serve this area. Therefore the proposed annexation promotes the timely, orderly and economic provision of services.

The public interest is best served by granting the annexation at this time.

### **CONCLUSINARY FINDINGS**

# Vicinity Information:

1. The proposed annexation is 49.24 acres including adjacent Grahams Ferry Road. The subject territory abuts the Dammasch State hospital property at the west. The subject territory is presently subject to the Clackamas County Zoning. The subject territory is within the City Urban Growth Boundary known as "Area B" on the Comprehensive Plan Map.

# Wilsonville Planning and Land Development Ordinance

Section 4.700. Procedures relating to the processing of requests for annexation and urban growth boundary amendments.

- (.01) The City of Wilsonville is located within the Portland Metropolitan Area, and is therefore subject to regional government requirements affecting changes to the city limits and changes to the Urban Growth Boundary (UGB) around Wilsonville. The City has the authority to annex properties as prescribed in State law, but the City's role in determining the UGB is primarily advisory to Metro, as provided in Oregon Revised Statutes. The following procedures will be used to aid-the City Council in formulating recommendations to those regional entities.
- A. Proponents of such changes shall provide the Planning Director with all necessary maps and written information to allow for review by city decision makers. The Planning Director, after consultation with the City Attorney, will determine whether each given request is quasi-judicial or legislative in nature and will make the necessary arrangements for review based upon that determination.

# Finding:

- 2. The proposed annexation is wholly within the existing Urban Growth Boundary. No UGB expansion is proposed. The applicant has provided the Planning Director with all necessary maps and written information to allow for review by city decision-makers. The City has determined that the proposed annexation is quasi-judicial in nature and has made the necessary arrangements for review to the Development Review Board and City Council based upon that determination.
- B. Written information submitted with each request shall include an analysis of the relationship between the proposal and the City's Comprehensive Plan, applicable statutes, as well as the Statewide Planning Goals and any officially adopted regional plan that may be applicable.

# Finding:

3. The findings and conclusions incorporated within this report includes an analysis of the relationship between the proposal and the City's Comprehensive Plan, applicable statutes, as well as the Statewide Planning Goals and any officially adopted regional plan and policies that may be applicable.

C. The Planning Director shall review the information submitted by the proponents and will prepare a written report for the review of the City Council and the Planning Commission or Development Review Board. If the Director determines that the information submitted by the proponents does not adequately support the request, this shall be stated in the Director's staff report.

# Finding:

4. The Planning Director has reviewed the information submitted by the applicant and has prepared a written report for the review of the Development Review Board and City Council. The Planning Director has determined that the information submitted by the applicant supports the request.

D. If the Development Review Board, Planning Commission, or City Council determine that the information submitted by the proponents does not adequately support the request, the City Council may oppose the request to the regional entity having the final decision making authority.

# Finding:

- 5. The Development Review Board and City Council will determine that the information submitted adequately supports the request.
- (.02) Each quasi-judicial request shall be reviewed by the Development Review Board, which shall make a recommendation to the City Council after concluding a public hearing on the proposal.

# Finding:

- 6. The Development Review Board and the City Council in a quasi-judicial procedure are reviewing the proposed annexation.
- (.03) Each legislative request shall be reviewed by the Planning Commission, which shall make a recommendation to the City Council after concluding a public hearing on the proposal.

# Finding:

- 7. The Planning Director has determined that the proposed annexation is a quasi-judicial request, which affects a small area of the western section of Wilsonville.
  - (.04) The City Council shall consider the information in the record of the Development Review Board or Planning Commission and shall, after concluding a public hearing on the request, determine the appropriate course of action. That course of action may be:

A In the case of a proposed amendment to the Regional Urban Growth Boundary: forward its recommendation in the form of a Resolution to the Metro Council.

B. In the case of a proposed annexation to the City, select from the following as allowed by State Law (ORS 222):

- 1. Take no action;
- 2. Declare the subject property, or some portion thereof, to be annexed; (alternative selected by the City)
- 3. Set the matter for election of the voters residing within the affected territory; or
- 4. Set the matter for election of City voters.

# Finding:

- 8. The applicant has submitted evidence that there are no residents on the property, thus the requirements for double majority has been met.
  - (.05) The City Council may adopt a development agreement with the owners of property that is proposed for annexation to the City, and such agreement may include an agreement to annex at a future date. A development agreement with an agreement to annex shall be subject to the same procedural requirement as other annexations in terms of staff report preparation, public review, and public hearings.

# Finding:

9. The City is has approved a development and finance agreements with the developers of Villebois Village regarding development of utility and road services.

Subsection 4.140.09(J)(3): Public facilities:

# Finding:

10. Though approved development and finance agreements the subject territory can be served by full city utilities, which includes water and sanitary sewer.

Subsection 4.140.09(J)(2): Traffic

# Findings:

11. The annexation includes Graham's Ferry Road to provide connectivity to the City and Interstate networks. The City's transportation system, SMART, will service the subject

territory once it is developed and connected to other areas. The subject territory with improvements suggested by the Transportation Systems Plan can meet the City of Wilsonville "D" Level of Service (LOS 'D') at major intersections in the city.

12. The proposal has met all the criteria set forth in Section 4.700 for approval.

# OREGON REVISED STATUTES (ORS) 222.111, 222.120, 222.125 and 222.170: CITY BOUNDARY CHANGES; MERGERS & CONSOLIDATIONS.

- 222.111 Authority and procedure for annexation, generally.
- 222.120 Procedure without election by city electors; hearing; ordinance subject to referendum.
- 222.125 Annexation by consent of all Owners of land and majority of electors; Proclamation of annexation.
- 222.170 Effect of consent to annexation by territory; proclamation with and without city election.
- 222.120 Procedure without election by city electors; hearing; ordinance subject to referendum.
- (1) Except when expressly required to do so by the city charter, the legislative body of a city is not required to submit a proposal for annexation of territory to the electors of the city for their approval or rejection.
- (2) When the legislative body of the city elects to dispense with submitting the question of the proposed annexation to the electors of the 'city, the legislative body of the city shall fix a day for a public hearing before the legislative body at which time the electors of the city may appear and be heard on the question of annexation,
- (3) The city legislative body shall cause notice of the hearing to be published once each week for two successive weeks prior to the day of hearing, in a newspaper of general circulation in the city, and shall cause notices of the hearing to be posted in four public places in the city for a like period.
- (4) After the hearing, the city legislative body may, by an ordinance containing a legal description of the territory in question:
- (a) Declare that the territory is annexed to the city upon the condition that the majority of the votes cast in the territory is in favor of annexation;

(b) Declare that the territory is annexed to the city where electors or landowners in the contiguous territory consented in writing to such annexation, as Provided in ORS 222.125 or 222.170, prior to the public hearing held under subsection (2) of this section; or

(c) Declare that the territory is annexed to the city where the Health Division, prior to the Public hearing held under subsection (1) of this section, has issued a finding that a danger to public health exists because of conditions within the territory as provided by ORS 222.840 to 222.915.

- (5) If the territory described in the ordinance issued under subsection (4) of this section is a part less than the entire area -of a district named in ORS 222.510, the ordinance may also declare that the territory is withdrawn from the district on the effective date of the annexation or on any subsequent date specified in the ordinance. However, if the affective district is a district named is ORS 222.465, the effective date of the withdrawal of territory shall be determined as provided in ORS 222.465.
- (6) The ordinance referred to in subsection (4) of this section is subject to referendum.
- (7) For the purpose of this section, ORS 222.125 and 222.170 11 owner" or "landowner" means the legal owner of record or where there is a recorded land contract which is in force, the purchaser thereunder. If there is a multiple ownership in a parcel of land each consenting owner shall be counted as a fraction to the same extent as the interest of the owner in the land bears in relation to the interest of the other owners and the same fraction shall be applied to the parcel's land mass and assessed value for purposes of the consent petition. If a corporation owns land in territory proposed to be annexed, the corporation shall be considered the individual owner of that land.

# 222.125 Annexation by consent of all Owners of land and majority of electors; Proclamation of annexation.

The legislative body of a city need not call or hold an election in the city or in any contiguous territory proposed to be annexed or hold the hearing other-wise required under ORS 222.120 when all of the owners of land in that territory and not less than 50 percent of the electors, if any, residing in the territory consent in writing to the annexation of the land in the territory and file a statement of their consent with the legislative body. Upon receiving written consent to annexation by owners and electors under this section, the legislative body of the city, by resolution or ordinance, may set the final boundaries of the area to be annexed by a legal description and proclaim the annexation.

# 222.170 Effect of consent to annexation by territory; proclamation with and without city election.

(1) The legislative body of the city need not call or hold an election in any contiguous territory proposed to be annexed if more than half of the owners of land in the territory, who also own more than half of the land in the contiguous territory and of real property therein repres-

enting more than half of the assessed value of all real property in the contiguous territory consent in writing to the annexation of their land in the territory and file a statement of their consent with the legislative body on or before the day:

(a) The public hearing is held under ORS 222.120, if the city legislative body dispenses with submitting the question to the electors of the city; or

(b) The city legislative body orders the annexation election in the city under ORS 222.111, if the

city legislative body submits the question to the electors of the city.

- (2) The legislative body of the city need not call or hold an election in any contiguous territory proposed to be annexed if a majority of the electors registered in the territory proposed to be annexed consent in writing to annexation and the owners of more than half of the land in that territory consent in writing to the annexation of their land and those owners and electors file a statement of their consent with the legislative body on or before the day:
  - (a) The public hearing is held under ORS 222.120, if the city legislative body dispenses with submitting the question to the electors of the city; or (b) The city legislative body orders the annexation election in the city under ORS 222.111,

if the city legislative body submits the question to the electors of the city.

(3) If the city legislative body has not dispensed with submitting the question to the annexation, or if the city legislative body has previously dispensed with submitting the question to the electors of the city as provided in ORS 222.120, the legislative body, by resolution or ordinance, shall set the final boundaries of the area to be annexed by a legal description and proclaim the annexation. Real property that is publicly owned, is the right of way for a public utility telecommunications utility or railroad or is exempt from ad valorem taxation shall not be considered when determining the number of owners, the area of land or the assessed valuation required to grant consent to annexation under this section unless the owner of such property files a statement consenting or opposing annexation with the legislative body of the city on or before a day described in subsection (1) of this section.

# Findings:

The applicant has filed an application requesting that certain property and Graham's Ferry 13. Road right-of-way be annexed to the City of Wilsonville. Upon receipt of the application the City of Wilsonville twice published and posted notice of the public hearing. The Development Review Board action of this request is a recommendation to the City Council. In accordance with ORS 222.120(3), the office of the City Council will cause notice of the hearing to be published once each week for two successive weeks prior to the hearings, in a newspaper of general circulation in the city, and will cause notices of the hearing to be posted in four public places in the city for a like period. The annexation is being processed under ORS 222.125 under the "double majority" procedure. The applicant has submitted evidence that there are no residents on the property. The requirements for double majority are met.

- 14. Intensive development requires high level of community services and controls. When areas become urbanized and require the full range of community services, priorities are required regarding the type and levels of services that the residents need and desire. In most cases, a single governmental agency is better able to assess the financial resources and therefore is the best mechanism for establishing community service priorities. It is the intent of the City of Wilsonville to provide the widest range of necessary services consistent with the approved finance plan and development agreement.
- 15. The proposed annexation would not result in duplications in services. The proposed annexation will assure adequate quality and quantity of public services.
- 16. The findings in this report and in Exhibit 'D' demonstrate below that the proposed annexation is consistent with the City of Wilsonville Comprehensive Plan and is in conformance with State Planning Goals. The City has considered the applicable Goals, Policies and Implementation Measures of the Wilsonville Comprehensive Plan, and the timing, phasing and availability of services in reviewing the proposed annexation determination.
- 17. The subject territory to be annexed is not within or will be annexed to another city.
- 18. The subject territory to be annexed is within a district that will not be included within or annexed to another district. The subject territory to be annexed contains 49.24 acres.
- 19. Upon annexation to the City the land is automatically annexed to Metro under ORS 199.510(2)(c). The subject territory is within Urban Growth Boundary and Metro's Jurisdictional Boundary.
- 20. The City of Wilsonville Comprehensive Plan has been acknowledged by LCDC.
- 21. Land use planning, building administration, and general governmental services are currently provided by Clackamas County Upon annexation these services will be provided by the City. Appropriate City building setbacks are maintained from public streets.
- 22. The Proposal is consistent with regional, county, and city planning.

# **Public Facilities and Services:**

23. <u>Transportation.</u> The primary transportation provider in this vicinity will be the City. Clackamas County plans to turn over jurisdiction of the annexed portion of Graham's

Ferry Road to Wilsonville. This includes responsibility for improving and maintaining streets in the vicinity, as well as the provision of transit services through South Metro Area Rapid Transit (SMART), a city operation. Transportation services are coordinated with Clackamas County (with continuing responsibility for the roads surrounding of the subject territory) and with the Oregon Department of Transportation (1-5 Wilsonville//Stafford Interchanges).

# **Streets**

24. The subject territory currently is included within the Wilsonville Comprehensive Plan. The Graham's Ferry Road frontage will be improved to meet the City Public Works standards with curbs and sidewalk as part of the Villebois Village Plan.

# **Transit**

25. Transit service may be provided by Wilsonville - Southern Metro Area Rapid Transport (SMART), making connections to Tri Met and Salem.

# Pedestrian and Bicycle Routes

- Once improved, the sidewalk and pathway system in the general western Wilsonville area, including planned improvements, will provide good connections between the site and surrounding neighborhoods. On-street bike lanes and separate bicycle routes are planned in the area to serve both commuting and recreational purposes. The subject territory will be linked with the pedestrian and bike route system.
- The applicant has worked with the city staff and representatives from service agencies to determine the adequacy of all services and facilities needed to support the subject territory. As indicated above, all services can be provided efficiently. Upon annexation by the city of Wilsonville, the urban service providers will be as follows:

Water: Wilsonville

Sanitary sewer: Wilsonville Storm sewer: Wilsonville

Police: Clackamas County Sheriff, under contract with Wilsonville Fire: Tualatin Valley Fire and Rescue, under contract with Wilsonville

School District: Sherwood School District

Parks: Wilsonville

Library/Government Services: Wilsonville

28. All urban-level services are provided. These services include the following:

Water. The city has made special arrangements with the developers of Villebois Village to assure that adequate water will be available. A major public water line will be extended to serve the subject territory.

Sanitary sewer. A major public sanitary sewer line will be extended to serve the subject territory. The city has expanded and improved its wastewater treatment plant to accommodate community growth.

Storm drainage. The subject territory served by a storm water drainage system. A combination of on-site storm water detention and use of the natural drainage ways is expected to meet the storm sewer needs of the subject territory.

<u>Fire and Police.</u> The Tualatin Valley Fire and Rescue District provide fire protection services to the subject territory and all properties in the city. The subject territory is within the Tualatin Valley Fire and Rescue District. Since the subject territory is already in the district, this service will not be altered by the annexation. The district operates under contract with the city with a fire station located on Kinsman Road, approximately one mile from the site.

<u>Police.</u> The Clackamas County Sheriff's Department will provide police service to the subject territory and all properties in the city. This service is provided under contract between the county and the city. The Clackamas County Sheriff's Department maintains a station at SW Elligsen Road with officers specifically assigned to the community.

<u>Schools.</u> School services are and will continue to be provided to the subject territory by the Sherwood School and Wilsonville –West Linn School districts.

# CONSISTENCY WITH THE WILSONVILLE COMPREHENSIVE PLAN

29. The relevant plan goals, policies and implementation measures for this application are identified, followed by response findings that were prepared by the applicant (Exhibit D) about how the proposed annexation of the subject territory and the proposed Public Facilities plan and zone designations are consistent with the Wilsonville Comprehensive Plan. Exhibit D is hereby incorporated into this report as affirmative findings for approval.

### **CONCLUSIONS**

The applicant is seeking to annex 49.24 acres and Graham's Ferry Road right-of-way into the City of Wilsonville. The applicant will follow up with an application for Zone Map amendment to apply the Village land use designation, which will require separate public hearings.

The findings in this report meet the Comprehensive Plan and with the applicable standards in the Planning and Land Development Ordinance and with the goals, policies and implementation measures of the City of Wilsonville Comprehensive Plan.

Primary facilities, i.e., roads and sidewalks, water and sanitary sewer, are available and are of adequate size to serve the subject territory.

The proposed annexation meets Oregon Revised Statutes 222.111, ORS 222.120, ORS 222.125 and ORS 222.170 for annexation.

The location, design, size and uses are such that traffic generated by Coffee Creek Corrections Facility on the subject territory can be accommodated safely and without congestion on existing City of Wilsonville or immediately planned arterial or collector streets.

All State Goals have been met as far as possible with an annexation as proposed. The Goals have been met and annexation would be consistent with the goals.

The proposal is consistent with the Clackamas County – City of Wilsonville Urban Growth Management Plan, which requires the city to notify Clackamas County of any annexation decisions.

The proposed annexation is consistent with the Wilsonville Comprehensive Plan as well as the Clackamas County Comprehensive Plan. Specifically the extensive notice requirement particularly emphasizing notice to owners and residents is consistent with the Wilsonville Comprehensive Plan emphasis on citizen involvement.

Metro Code 3.09.050 (d)(l) requires the Council's findings to address consistency with applicable provisions of urban service agreements or annexation plans adopted pursuant to ORS 195, which has been demonstrated by the applicant.

Metro Code 3.09.050(d)(5) states that another criterion to be addressed is "Whether the proposed change will promote or not interfere with the timely, orderly and economic provision of public facilities and services." City services are adequate to serve this area. Therefore the proposed annexation promotes the timely, orderly and economic provision of services.

The public interest is best served by granting the annexation at this time.

# EXHIBITS 04DB07

The following Exhibits are hereby entered into the public record by the Development Review Board as confirmation of its consideration of the application as submitted.

A. Findings

B. City of Wilsonville Comprehensive Plan

C. Chapter 4 of the Wilsonville Code

D. Applicant's submittal documents - including supplemental findings

Attachments to Exhibit D (Applicant's submittal documents)

Attachment #1:

Map of area to be annexed

Attachment #2:

Legal Description, in Case File 04DB07

Attachment #3:

Application of property owner involved in the annexation

Attachment #4:

Engineering Department Memorandum, 5/27/04

Office of the Secretary of State

Bill Bradbury Secretary of State



**Archives Division** ROY TURNBAUGH Director

800 Summer Street NE Salem, Oregon 97310 (503) 373-0701

Facsimile (503) 373-0953

July 21, 2004

City of Wilsonville City Recorder 30000 SW Town Center Loop E Wilsonville, Oregon 97070

Dear City Recorder,

Please be advised that we have received and filed, as of July 21, 2004, the following records annexing territory to the City of Wilsonville.

Ordinance/Resolution Number(s)

Our File Number

**ORD NO 567** 

**ORD NO 568** 

AN 2004-0157

AN 2004-0158

For your records please verify the effective date through the application of ORS 199.519.

Our assigned file number(s) are included in the above information.

Sincerely,

Linda Bjornstad

Official Public Documents

Linda Aspoint-l

cc: County Clerk(s)

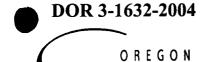
**ODOT** 

Department of Revenue

Population Research Center

# **Notice to Taxing Districts**

ORS 308.225



DEPARTMENT OF REVENUE

Cartographic Unit PO Box 14380 Salem, OR 97309-5075 (503) 945-8297, fax 945-8737

City of Wilsonville City Recorder 30000 SW Town Center Loop E Wilsonville, OR 97070

150-303-039 (Rev. 4-01)

**Description and Map Approved** July 21, 2004 As Per ORS 308.225

Description Map received from: CITY On: 7/21/2004
This is to notify you that your boundary change in Clackamas County for
ANNEXATION TO CITY OF WILSONVILLE
ORD. #568
has been: Approved 7/21/2004  Disapproved
Notes:
Department of Revenue File Number: 3-1632-2004
Prepared by: Carolyn Sunderman, 503-945-8882
Boundary:
Formation of a new district Annexation of a territory to a district Withdrawal of a territory from a district Dissolution of a district Transfer Merge Establishment of Tax Zone
axing District copy - Copies to: County Assessor, Department of Revenue, County Commissioners or County Court/Boundary Commission (If appropriate)

# **Notice to Taxing Districts** ORS 308.225



DOR 3-1633-2004

Cartographic Unit PO Box 14380 Salem, OR 97309-5075 (503) 945-8297, fax 945-8737

City of Wilsonville City Recorder 30000 SW Town Center Loop E Wilsonville, OR 97070 Description and Map Approved

July 21, 2004

As Per ORS 308.225

Description
This is to notify you that your boundary change in Clackamas County for
ANNEXATION TO CITY OF WILSONVILLE
ORD. #567
has been: Approved 7/21/2004  Disapproved
Notes:
Department of Revenue File Number: 3-1633-2004
Prepared by: Carolyn Sunderman, 503-945-8882
Boundary:  Change  Proposed Change  Change is for:
Formation of a new district
Annexation of a territory to a district  Withdrawal of a territory from a district
Dissolution of a district
Transfer
Merge
Establishment of Tax Zone
Developed of Developed Commissionary or County Court/Roundary Commission (If an

Taxing District copy - Copies to: County Assessor, Department of Revenue, County Commissioners or County Court/Boundary Commission (If appropriate)

150-303-039 (Rev. 4-01)

ORIGINAL