

# Wilsonville Walks



Walk SMART leads you on explorations in Wilsonville. From paved trails to gravel paths, explore our parks, neighborhoods and more at your own pace. Discover our area's rich history and varied landscapes.

Think SMART. Walk SMART.

### Welcome to Walk SMART!

The City of Wilsonville is proud to bring you Wilsonville Walks.

Walk SMART is a free program designed to increase walking among residents and employees in Wilsonville. Walking more can lead to better health for you and the environment and can provide an opportunity to spend quality time with family and friends.

Regular, brisk walking is one of the simplest and safest forms of physical exercise. By incorporating a 30-minute walk every day, your risk of heart disease and diabetes can be reduced and it is easier to maintain a healthy weight. Next time you have a chance to walk rather than drive, consider the benefits. Look for opportunities to walk with your children, family or friends.

Try adding other walking routines to your day like organizing a lunchtime walking group at work. You can also have walking groups with friends or neighbors before and after work.

What are you waiting for? It's time to walk SMART!

### **Walking Tips**

- Wear comfortable shoes.
- Walk with a friend.
- Use crosswalks to cross the street.
- Bring water to keep you hydrated.
- Use sunscreen.
- Wear a hat to protect from the sun.
- Wear reflective clothing if walking at dusk or dawn.



## **Table of Contents**



Courtside Park Boeckman Crossing Page 9



Boones Ferry Park to Memorial Park Page 13



Charbonneau Historic Sites Page 17



95th Avenue through Villebois Page 21



Old Town Historic Sites Page 25



City Hall to Memorial Park Page 29



Sofia Park to Graham Oaks Nature Park <sub>Page 33</sub>



SMART Central to Edelweiss Park Page 37



Boones Ferry Park to Boat Club Page 41



Community Garden and Beyond Page 45



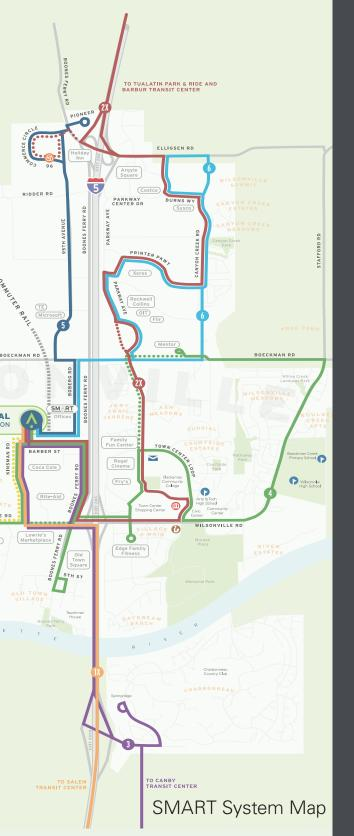
Charbonneau Neighborhood Loop Page 49



CREST to Water Treatment Plant Park Page 53

## Legend

<b>∱</b>  ↑	Restroom
Ρ	Parking
A	Point of Interest
	School
$\sim$	Off-leash Dog Area
Begin and End	School Off-leash Dog Area Start Point - End Point
·	v valking trail
	WES Commuter Rail
Bus R (2x) (2x) (3) (4) (5) (6)	Salem Salem Barbur Charboner Charboner Wilsonville Read 95th Avenue
EROLIS T ROUS	Villebois



### **Courtside Park Boeckman Crossing**

#### Directions

- Begin at Courtside Park. Walk east along SW Wimbledon Circle which will curve to go north.
- Just before the second curve, look for a sign on the right of the road that leads to the Boeckman Creek Crossing Trail.
- Follow the trail as it winds down the canyon, crosses Boeckman Creek and climbs back uphill. As you emerge from the canyon, turn right on Meadows Loop.
- Follow the sidewalk and turn right on Wilsonville Road.
- Turn right at Town Center Loop E. which is across from Murase Plaza.
- Once you reach Courtside Drive, turn right.
- Make a right on SW Wimbledon to return back to Courtside Park.

#### Walk Statistics

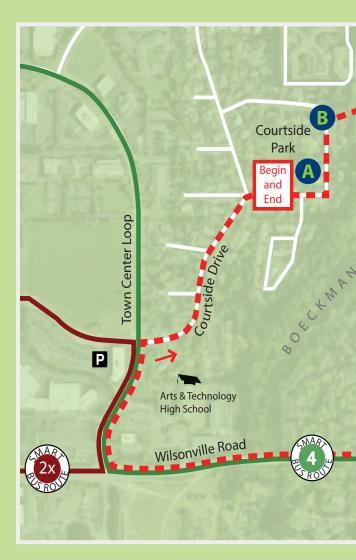
ime: teps: alories:

Distance: 2.0 miles 40 minutes 3,150 250 to 350





### Courtside Park Boeckman Crossing













### Boones Ferry Park to Memorial Park

#### Directions

- Start at Boones Ferry Park.
- Follow the paved path east through the park that winds up to Tauchman Street.
- At Tauchman Street turn right.
- Soon after at the fork in the road, go left, following signs that take you under Boone Bridge and to a cul-de-sac.
- Turn right on Kalyca Drive followed by a left onto SW Parkway Avenue.
- Turn right onto SW Wilson Lane.
- Follow SW Wilson Lane until it leads to Memorial Park Forest trail.
- Follow Memorial Park Forest trail loop around the ball fields to the dog park and back to SW Wilson Lane.
- Retrace your steps to return to Boones Ferry Park.

#### Walk Statistics

Distance: Time: Steps: Calories:

2.5 miles 50 minutes 5,000 200 to 300





### Boones Ferry Park to Memorial Park







## Charbonneau **Historic Sites**

#### Directions


- From Wilsonville, take a free ride on the Route 3 SMART bus to Charbonneau and get off at the Springridge stop.
- Follow the sidewalk along SW French Prairie Road. Look for the historical marker for the Ice Age Boulders along the pathway.
- Proceed along the path until you come to the next road crossing, vou will be facing the Wagner Well House.
- Continue on and you will see a historical marker for the Curry House.
- Soon after you will come to Gordon Lane. On your left you will see the Gordon House historical marker
- Retrace your steps back to the Springridge SMART stop. You can use the trip planner at ridesmart.com to find out when the bus will arrive

#### Walk Statistics

ime: teps: alories:

Distance: 1.8 miles 40 minutes 3,100 150 to 250

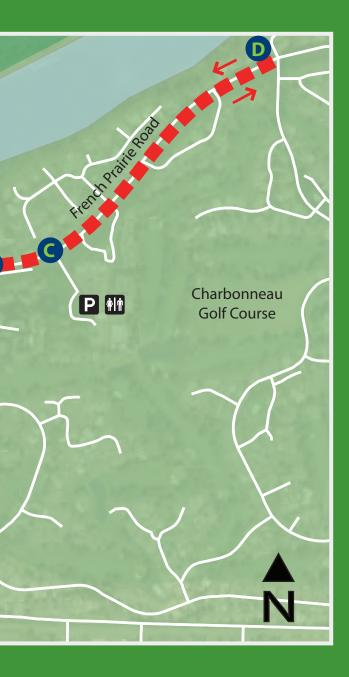




### Charbonneau Historic Sites







## 95th Avenue through Villebois

#### Directions

- Begin on SW 95th Ave near the Wilsonville Business Center sign.
- Turn right onto Boeckman Road and continue over Coffee Creek bridge.
- At the traffic circle, stay left to go down SW Villebois Drive N.
- At the second traffic circle follow SW Costa Circle.
- Make a left onto St. Moritz Loop and you will see Lowrie Primary School.
- Turn right onto SW Serenity Way.
- Take a left onto Lisbon Street.
- When you reach SW Coffee Lake Drive, turn right.
- Turn left on SW Barber Street and over Barber bridge. You will pass SMART Central Station where there is access to SMART, TriMet and Cherriots.
- Turn left on SW Boberg Road.
- Turn left on Boeckman Road then right to return back to 95th Ave.

#### Walk Statistics

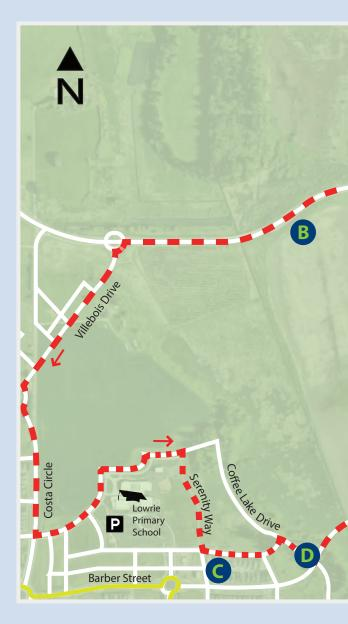
teps: alories:

stance: 3.25 miles 60 minutes 6.491 450 to 550





### 95th Avenue through Villebois







### **Old Town Historic Sites**

#### Directions

- Begin at Boones Ferry Park near Boones Ferry Landing on the Willamette River.
- Follow SW Boones Ferry Road north, passing the Tauchman House and Norris Young Machine Shop to 5<sup>th</sup> Street.
- Take a right turn on 5<sup>th</sup> Street and continue for two blocks, until you see St. Cyril's Catholic Church.
- Return on 5<sup>th</sup> Street back to SW Boones Ferry Road and turn right at the old Drug Store and Lodge Hall.
- Continue just past Bailey Street and you will see the Catholic Church on your right.
- From here, turn and head back to Boones Ferry Park where you started. On your right, just past 3<sup>th</sup> street, you will see the historic site of Bill Flynn's Saloon.

#### Walk Statistics

Distance: Time: Steps: Calories: 1.2 miles 30 minutes 2,600 110 to 210





### **Old Town Historic Sites**



Built around 1900, the Tauchman House was the residence of Emil Tauchman, operator of the Boones Ferry for 30 years. From 1971 to 1976, it was the location of Wilsonville's City Hall.

Norris Young Machine Shop was a false front building built in the early 1900's. It originally was a lodge hall and Wilsonville's Community Center during that time.

В

St. Cyril's Catholic Church was built in 1936. Its Sunday service was held aboard a chapel car from Portland, parked at the Wilsonville train depot. Today this church can be seen tucked behind the Cottage Hotel.

Dedicated in 1911, the property was originally purchased from a member of the congregation for \$1. Today the church is owned by McMenamins and has been remodeled into the Old Church and Pub.

## **City Hall to Memorial Park**

#### Directions

- Start at Wilsonville City Hall, walk south on Town Center Loop East.
- Cross Wilsonville Road and enter Murase Plaza at the corner of Wilsonville Road and Memorial Drive.
- Head south on the trail past the children's play area and the historic Stein-Boozier barn.
- Turn left and walk around the Central Loop Trail.
- About halfway around the loop you will see a pedestrian path that connects to Wilson Lane.
- From Wilson Lane, turn right onto Rogue Lane.
- Turn right on Memorial Drive and return to City Hall on Town Center Loop East.

#### Walk Statistics

Time: Steps: Calories:

Distance: 1.2 miles 30 minutes 2,600 110 to 210





### City Hall to Memorial Park







### Sofia Park to **Graham Oaks Nature Park**

#### Directions

- Start at Sofia Park in Villebois and begin heading east on SW Costa Circle East. You will pass Palermo Park on your right.
- Just after SW Orleans Avenue, turn south to follow the Tonguin Trail.
- Once vou reach Covote Way Trail turn west to follow it.
- Stay on Coyote Way Trail until you reach a marker for the Oak Woodland Walk Trail. Take this path back to Tonguin Trail.
- Turn left to go north on Tonguin Trail and retrace your steps back to Sofia Park

#### Walk Statistics

lime: Steps: alories:

Distance: 2.8 miles 55 minutes 5,500 250 to 350





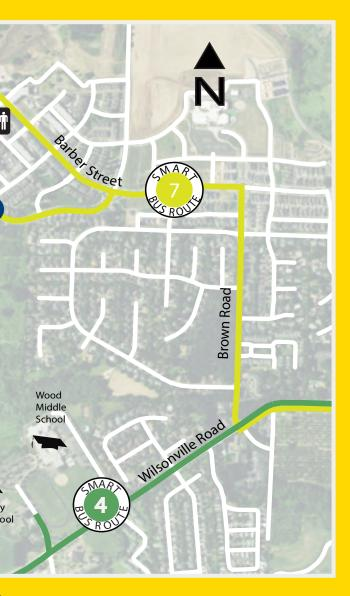
### Sofia Park to Graham Oaks Nature Park



In addition to the regular route, there is a free Shopper Shuttle that runs weekdays from Villebois to shopping areas in Wilsonville.

Г





### SMART Central to Edelweiss Park

#### Directions

- Begin at SMART Central Station and follow sidewalk out to SW Barber Street.
- Make a right on SW Barber Street and go straight. You will pass over Barber bridge into Villebois.
- You will reach a traffic circle, from there, continue on SW Barber Street.
- At the next traffic circle, remain on SW Barber Street.
- At the intersection of SW Barber and Costa Circle W. follow a paved trail to Edelweiss Park.
- Follow the paved trail around the wooded area and loop back to the entrance of Edelweiss Park.
- Trace your steps back to SMART Central Station, where you can ride any SMART bus within Wilsonville for free.

#### **Walk Statistics**

Distance: Time: Steps: Calories:

3.2 miles 60 minutes 6,461 450 to 550





### SMART Central to Edelweiss Park







# Boones Ferry Park to Boat Club

#### Directions

- Starting at Boones Ferry Park, follow the paved path east through the park that winds back to Tauchman Street.
- At Tauchman Street turn right.
- Soon after at the fork in the road, go left, following signs that take you under Boone Bridge and up to a cul-de-sac.
- Turn right along Kalyca Drive.
- Soon after, make a right onto SW Parkway Avenue which will turn into SW Metolius Lane.
- Continue on until you reach Metolius Loop where you can either follow the pavement around the pond or take a wider loop through the neighborhood.
- Follow this path until you reach your starting point at Metolius Loop, then retrace your steps back to Boones Ferry Park.

### **Walk Statistics**

Distance: Time: Steps: Calories:

1.8 miles 40 minutes 3,589 250 to 350





### Boones Ferry Park to Boat Club



#### Did you know?

Every September, SMART and volunteers do a Bike/Pedestrian Count on Wilsonville trails and intersections to understand how to improve walking and biking around the city.





# **Community Garden** and Beyond

#### Directions

- Begin at Murase Plaza. Head east by following the plaza's water feature down to Kolbe Lane.
- Turn right on SW Kolbe Lane.
- Cross over Boeckman Creek foot bridge and turn right.
- Soon after, go around the community garden so that it is on your left.
- At the end of the garden follow an unpaved trail through the grassy field into the forest.
- At the divide in the path, turn right on the trail heading south.
- Stay to the left of the frisbee golf park on Memorial Park Forest Trail.
- You will come out of the forest and pass the Memorial Park river shelter.
- Walk along the street passing the volleyball and basketball courts.
- Just after the Parks and Rec barn go left and take a trail up to the Stein-Boozier Barn and back to Murase Plaza.

### Walk Statistics

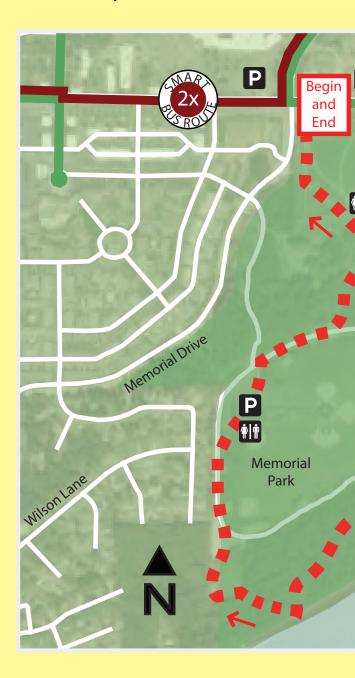
ime: Steps: alories:

Distance: 1.97 miles 40 minutes 3,945 250 to 350





## Community Garden and Beyond







# Charbonneau Neighborhood Loop

#### Directions

- Begin your walk at the Charbboneau • Golf Club.
- Walk past the fountain to SW French Prairie Road. Cross the street to reach the sidewalk and make a right.
- Follow SW French Prairie Road until you reach SW Old Farm Road, then turn right.
- Turn right on SW Lake Drive which will turn into SW Arbor Lake Drive.
- Continue along until you reach SW Middle Greens Road then turn right.
- Turn left on SW Lake Point Court.
- Soon after take a right on SW • Fairway Drive.
- Turn left on SW Boones Bend Road.
- Turn right to return back on to SW • French Prairie Road
- Continue on French Prairie Road to return back to the Golf Club.

### Walk Statistics

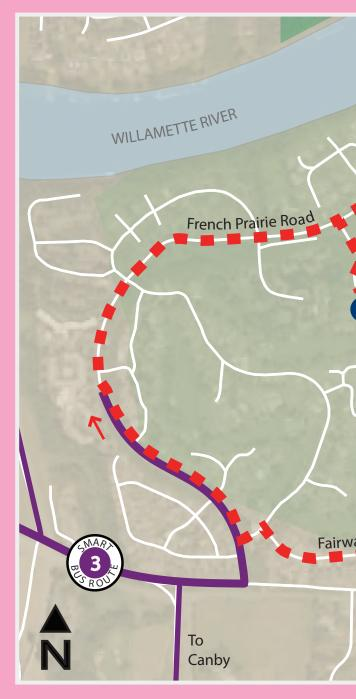
me: Steps: alories:

Distance: 2.88 miles 50 minutes 5,766 550 to 650

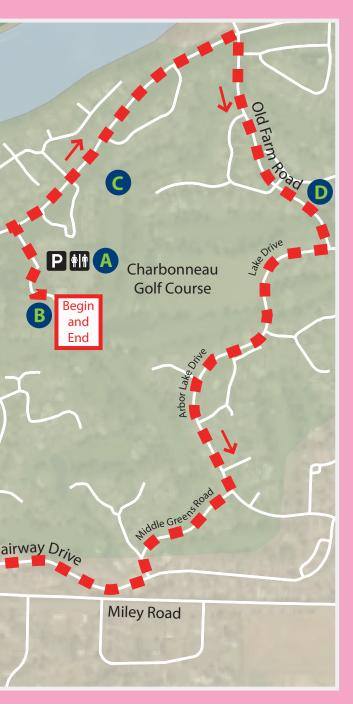




## Charbonneau Neighborhood Loop







# **CREST to Water Treatment Plant Park**

### Directions

- Begin at CREST headquarters.
- Walk south by crossing Wilsonville Road.
- Continue walking down Willamette Way East.
- Take a left to get onto Tonguin Trail.
- Follow the trail until you reach Arrowhead Creek Lane, then turn right.
- Soon after Arrowhead Creek Lane turn right on SW Brockway Drive and immediately take the left side of the paved path.
- Follow this path through the Water Treatment Plant Park until vou reach the lookout point.
- Turn around at the lookout point and go left to complete the loop around the water treatment plant and retrace your steps back to CREST.

### Walk Statistics

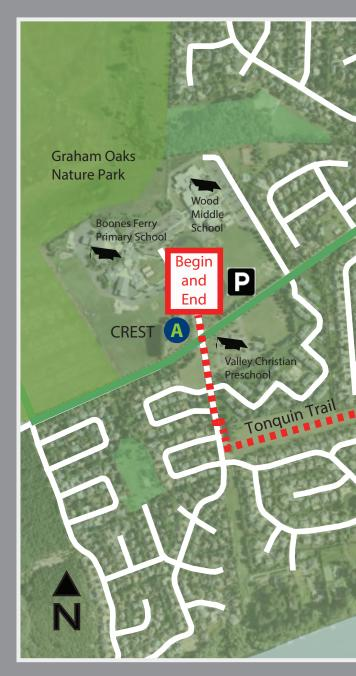
Time: Steps: Calories:

Distance: 1.75 miles 35 minutes 3,300 100 to 200





# CREST to Water Treatment Plant Park









South Metro Area Regional Transit (SMART) offers a variety of services to meet the transportation needs of Wilsonville's citizens, employees and visitors.

SMART services include bus connections to the south metro area and Dial-A-Ride services, as well as SMART Options programs such as Walk SMART, Bike SMART and Rideshare.

Walk SMART is a free program designed to increase walking among residents and employees in Wilsonville.



To get involved in this program e-mail walkandbike@ridesmart.com

Call SMART at 503-682-7790 or explore our website at www.ridesmart.com to learn more.



This booklet is funded by Metro.

Design and maps by Brad Dillingham and Nicole Hendrix Cover illustration by Sarah Hoopes Copyright © 2016 by SMART