Coffee Creek Urban Renewal Plan & Report

Adopted by the City of Wilsonville
October 17, 2016
Ordinance No. 796



Coffee Creek Urban Renewal Plan

Adopted by the City of Wilsonville
October 17, 2016
Ordinance No. 796

If Amendments are made to the Plan, the resolution or Ordinance Number and date will be listed here. The amendment will be incorporated into the Plan and noted through a footnote.



List of Participants

Mayor Tim Knapp

Scott Starr, Council President City Council

> Julie Fitzgerald, Councilor Charlotte Lehan, Councilor Susie Stevens, Councilor

Planning Commission: Jerry Greenfield, Chair

Eric Postma, Vice Chair

Peter Hurley Al Levit

Kamran Mesbah Phyllis Millan Simon Springall

City Manager Bryan Cosgrove City Attorney Barbara Jacobson Community Development Director Nancy Kraushaar

Finance Director

Susan Cole Capital Projects Engineering Mgr. Eric Mende Engineering Administrative Asst. Candi Garrett

Urban Renewal Task Force Chair - City Council President Scott Starr

> Ben Altman Bill Bach Mary Closson **Brenner Daniels**

Chief Mike Duyck/Brian Sherrard

Rob Fagliano Lonnie Gieber Phil Johanson Gale Lasko Susan Myers Christine Reynolds **Larry Remmers** Fred Robinson

Dick Spence Alan Steiger Erin Wardell Doris Wehler

Consultant Team Elaine Howard Consulting LLC, Elaine Howard

ECONorthwest, Nick Popenuk, Ali Danko, Lizzie

Gooding

TABLE OF CONTENTS

I.	DEFINITIONS	7
II.	INTRODUCTION	7
III.	GOALS AND OBJECTIVES	10
IV.	OUTLINE OF MAJOR URBAN RENEWAL PROJECT ACTIVITIES	12
V.	URBAN RENEWAL PROJECTS	12
VI.	PROPERTY ACQUISITION AND DISPOSITION	14
VII.	RELOCATION METHODS	17
VIII	TAX INCREMENT FINANCING OF PLAN	15
IX.	FUTURE AMENDMENTS TO PLAN	19
X.	RELATIONSHIP TO LOCAL OBJECTIVES	18
ΔPP	PENDIX A. LEGAL DESCRIPTION	25

I. <u>DEFINITIONS</u>

- "Agency" means the Wilsonville Urban Renewal Agency. This Agency is responsible for administration of the urban renewal plan. In Wilsonville, the Agency is the Wilsonville City Council.
- "Annual report" means annual report on impacts to taxing jurisdictions and former year and following year budgets as required in ORS 457.460.
- "Area" means the properties and rights of way located with the Coffee Creek urban renewal boundary.
- "Blight" is defined in ORS 457.010(1)(A-E) and identified in the ordinance adopting the urban renewal plan.
- "City" means the city of Wilsonville, Oregon.
- "City Council" or "Council" means the City Council of the city of Wilsonville.
- "Commission" means the Washington County Commission.
- "Comprehensive Plan" means the city of Wilsonville comprehensive land use plan and its implementing ordinances, policies and standards. If the Washington County Comprehensive Plan is referred to it will be spelled out in its entirety.
- "County" means Washington County.
- "Fiscal year" means the year commencing on July 1 and closing on June 30.
- "Frozen base" means the total assessed value including all real, personal, manufactured and utility values within an urban renewal area at the time of adoption. The county assessor certifies the assessed value after the adoption of an urban renewal plan.
- "Increment" means that part of the assessed value of a taxing district attributable to any increase in the assessed value of the property located in an urban renewal area, or portion thereof, over the assessed value specified in the certified statement.
- "Maximum indebtedness" means the amount of the principal of indebtedness included in a plan pursuant to ORS 457.190 and does not include indebtedness incurred to refund or refinance existing indebtedness.
- "ORS" means the Oregon revised statutes and specifically Chapter 457, which relates to urban renewal.
- "Planning Commission" means the Wilsonville Planning Commission. If the Washington County Planning Commission is referred to it will be spelled out in its entirety.
- "Revenue Sharing" means sharing tax increment proceeds as defined in ORS 457.470.
- "Task Force" means the committee composed of public officials and consultants to provide input on the Coffee Creek Urban Renewal Plan. Those members are identified on the acknowledgement page of the urban renewal plan.
- "Tax increment financing (TIF)" means the funds that are associated with the division of taxes accomplished through the adoption of an urban renewal plan.
- "Tax increment revenues" means the funds allocated by the assessor to an urban renewal area due to increases in assessed value over the frozen base within the area.

- "Under-levy" means taking less than the available tax increment in any year as defined in ORS 457.455.
- "Urban renewal agency" or "Agency" means an urban renewal agency created under ORS 457.035 and 457.045. This agency is responsible for administration of the urban renewal plan.
- "Urban renewal area" means a blighted area included in an urban renewal plan or an area included in an urban renewal plan under ORS 457.160.
- "Urban renewal plan" or "Plan" means a plan, as it exists or is changed or modified from time to time, for one or more urban renewal areas, as provided in ORS 457.085, 457.095, 457.105, 457.115, 457.120, 457.125, 457.135 and 457.220.
- "Urban renewal project" or "Project" means any work or undertaking carried out under ORS 457.170 in an urban renewal area.
- "Urban renewal report" or "Report" means the official report that accompanies the urban renewal plan pursuant to ORS 457.085(3).
- "Wilsonville Transportation Systems Plan (TSP)" means the Transportation System Plan adopted by the Wilsonville City Council.
- "Wilsonville Urban Renewal Task Force" is the Task Force convened by the city of Wilsonville to develop the Wilsonville Urban Renewal Strategic Plan and review urban renewal issues.
- "Wilsonville Urban Renewal Strategic Plan" is the Strategic Plan adopted by the Wilsonville City Council in 2014.

II. INTRODUCTION

During the 2015 November election, Wilsonville voters expressed advisory support for creating a new urban renewal district in the Coffee Creek Industrial area, an area that is located near the Coffee Creek Correctional Facility in northwest Wilsonville south of Day Road, west of I- 5, north of Ridder Road and east of Grahams Ferry Road.

With support from voters, City Council directed staff to begin developing an urban renewal plan for the Coffee Creek Industrial Area.

The Coffee Creek urban renewal district was first envisioned in the Coffee Creek Master Plan that was adopted by City Council in October 2007. The original plan envisioned development of a new employment area in north Wilsonville with approximately 1,470 permanent jobs and an estimated annual payroll of \$55 million at build-out. The plan predicted the area would attract general industrial, warehouse, flex, and research and development related businesses. Subsequent to the Master Plan, a detailed infrastructure analysis was completed in 2011 to define infrastructure needs and cost estimates. The infrastructure needs and costs were further refined by the City in 2015 and early 2016 in preparation for this urban renewal plan.

The recommendation to create the new urban renewal district is also in the Wilsonville Urban Renewal Strategic Plan (Strategic Plan) that Council adopted in 2014 based upon the input from a community task force that included representatives from local taxing districts, as well as community and business leaders. The Strategic Plan concluded that in order to attract private-sector industrial development, the Coffee Creek industrial area requires a substantial investment in public infrastructure improvements such as new roads, sidewalks and utility lines. Once in place, these public improvements are expected to attract private investment and development that is estimated to increase the assessed value of the proposed district from a tax base of approximately \$62 million to approximately \$900 million over the life of the district.

The Coffee Creek Urban Renewal Plan (Plan) has been developed for the Wilsonville City Council (City Council) and the Washington County Commission (Commission) with the cooperative input from the Wilsonville Urban Renewal Task Force (Task Force), and community input from an Open House, Planning Commission meetings of both Wilsonville and Washington County, the Wilsonville City Council hearing, and the Washington County Commission hearing. A Washington County representative and Sherwood School District representative were added as ad-hoc members to the Task Force. As property is located in unincorporated Washington County, the Washington County Planning Commission must review the Plan and the Washington County Commission must also adopt the Plan.

The Task Force met on April 25, 2016 to review components of the Plan and Report accompanying the Plan (Report), specifically the goals and objectives, projects, amendment procedures, duration of the Plan, funding, and financial tables in the Report. The Task Force voted unanimously of those present to forward the Plan and Report to the Wilsonville Urban Renewal Agency.

The public meeting was also held on April 25, 2016 at which approximately ten citizens, mostly property owners and developer representatives, participated. There were draft documents, a Frequently Asked Questions handout, presentation boards and other materials to educate the public about the impacts of the proposed urban renewal district and to receive

their input. Staff and representatives of the consultant team were in attendance to answer questions from the public.

In addition, the consultant and city staff briefed the Sherwood School District on the urban renewal plan on April 15, 2016. They also briefed the Washington County staff on March 9, 2016 and the Washington County Commission on May 17, 2016.

The Plan contains goals, objectives, and projects for the development of the Coffee Creek Urban Renewal Area (Area). The overall purpose of the Plan is to use tax increment financing to overcome obstacles to the proper development of the Area.

The purpose of urban renewal is to improve specific areas of a city that are poorly developed or underdeveloped, called blighted areas in ORS 457. These areas can have old or deteriorated buildings, public spaces that need improvements, streets and utilities in poor condition, a complete lack of streets and utilities altogether, or other obstacles to development. The Coffee Creek Area has infrastructure needs as identified in the Report accompanying the Coffee Creek Urban Renewal Plan and specifically cited in the ordinance for adoption of the Plan.

Urban renewal allows for the use of tax increment financing (TIF), a financing source that is unique to urban renewal, to fund its projects. Tax increment revenues – the amount of property taxes generated by the increase in total assessed values in the urban renewal area from the time the urban renewal area is first established – are used to repay borrowed funds. The funds borrowed are used to pay for urban renewal projects.

In general, urban renewal projects can include construction or improvement of streets, utilities, and other public facilities; assistance for rehabilitation or redevelopment of property; acquisition and re-sale of property (site assembly) from willing sellers; and improvements to public spaces. The specific projects to be approved in this Plan are outlined in Sections IV and V.

Urban renewal is put into effect when the local government (the City of Wilsonville, in this case) adopts an urban renewal plan. The urban renewal plan defines the urban renewal area, states goals and objectives for the area, lists projects and programs that can be undertaken, provides a dollar limit on the funds borrowed for urban renewal projects, and states how the plan may be changed in the future.

The Area, shown in Figure 1, consists of approximately 258.35 total acres: 231.81 acres of land in tax lots and 26.54 acres of public right-of-way.

The Plan will be administered by the Wilsonville Urban Renewal Agency (Agency), which was established by the Wilsonville City Council as the City's Urban Renewal Agency. Substantial changes to the plan must be approved by the city council as outlined in Section IX of this Plan.

The Plan is accompanied by an Urban Renewal Report (Report) that contains additional information, as required by ORS 457.085. The technical information in the Report includes:

- A description of the physical, social, and economic conditions in the area;
- Expected impact of the Plan, including fiscal impact in light of increased services;
- Reasons for selection of the Plan Area;
- The relationship between each project to be undertaken and the existing conditions;
- The total cost of each project and the source of funds to pay such costs;
- The estimated completion date of each project;

- The estimated amount of funds required in the Area and the anticipated year in which the debt will be retired;
- A financial analysis of the Plan;
- A fiscal impact statement that estimates the impact of tax increment financing upon all entities levying taxes upon property in the urban renewal area; and
- A relocation report.

It is anticipated that the Plan will take 25 years of tax increment collections to implement. The maximum amount of indebtedness (amount of tax increment financing for projects and programs) that may be issued for the Plan is \$67,000,000.

Future amendments will be listed numerically in this section of the Plan and then incorporated into the Plan document and noted by footnote as to amendment number and date adopted.

III. GOALS AND OBJECTIVES

The goals of the Plan represent the basic intents and purposes. Accompanying each goal are objectives, which generally describe how the Agency intends to achieve the goals. The urban renewal projects identified in Sections IV and V of the Plan are the specific means of meeting the objectives. The goals relate to adopted plans, as detailed in Section X, and were developed with input from the Wilsonville Urban Renewal Task Force. The goals and objectives will be pursued as economically as is feasible and at the discretion of the Agency. The goals and objectives are not ranked by priority.

Goal 1: PUBLIC INVOLVEMENT

Maintain a citizen involvement program that ensures the opportunity for citizens to be involved in all phases of the urban renewal implementation process.

Objectives:

- 1. Provide opportunities for public input throughout the implementation process.
- 2. Utilize the Wilsonville Urban Renewal Task Force to review councilapproved and substantial amendments to the Plan.

Goal 2: *ECONOMY*

Create conditions that are attractive to the growth of existing business and attract new businesses to Wilsonville to create new jobs. Provide an adequate number of sites of suitable sizes, types, and locations to accommodate a variety of economic opportunities. Increase property values so that the Area will contribute its fair share to the costs of public services provided.

Objectives:

- 1. Build utility infrastructure to accommodate growth in the Area.
- 2. Assist in the improvement of transportation infrastructure to support existing development and allow for future development.
- 3. Leverage the Agency's financial resources to the maximum extent possible with other public and private investments and other public and private funding sources.

Goal 3: INFRASTRUCTURE

Provide a safe and efficient multi-modal transportation system consistent with the Transportation System Plan. Provide public services and facilities to meet the present and future needs of the Coffee Creek area.

Objectives:

- 1. Assist in the improvement of transportation infrastructure to support existing development and allow for future development.
- 2. Build utility infrastructure to accommodate growth in the Area.

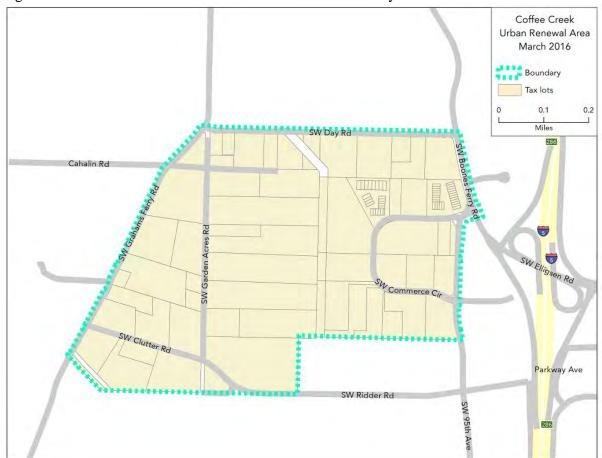


Figure 1 – Coffee Creek Urban Renewal Plan Area Boundary

Source: ECONorthwest

IV. OUTLINE OF MAJOR URBAN RENEWAL PROJECT ACTIVITIES

The projects within the Area include:

Public infrastructure including transportation and utility improvements

Debt service and plan administration

V. <u>URBAN RENEWAL PROJECTS</u>

Urban renewal projects authorized by the Plan are described below. Public improvements authorized under the Plan include upgrading infrastructure including transportation and utilities to encourage development.

A. Infrastructure Improvements

1. Upgrade/provide infrastructure as necessary to allow for the development or redevelopment of parcels within and adjacent to the urban renewal area. The specific projects include:

a) SW Day Road: SW Boones Ferry Road to SW Grahams Ferry Road

SW Day Road will be upgraded to a concrete surfaced five- lane multi-modal urban (Major Arterial) standards including re-constructed intersections at SW Boones Ferry Road, and a new sewer system.

b) SW Grahams Ferry Road: SW Day Road to Railroad Undercrossing

SW Grahams Ferry Road will be upgraded to multi-modal urban (Minor Arterial) standards, with sewer, water and stormwater systems and including intersections at SW Cahalin Road, Java Road, and SW Elligsen Way.

c) SW Java Road

Construct new three lane road section with bike lanes, sidewalks, and landscaping from Garden Acres Road to Grahams Ferry Road.

d) SW Garden Acres Road: SW Ridder Road to SW Day Road

SW Garden Acres Road will be reconstructed to a three lane multi-modal urban (Collector) standards and will include a sewer and stormwater system. The reconstruction will include intersections with SW Day Road, SW Cahalin Road, SW Java Road, and SW Ridder Road/SW Clutter Road. The intersection at SW Day Road will be reconfigured and may signalized or be constructed as a roundabout.

e) SW Clutter Road: SW Ridder Road to SW Grahams Ferry Road

SW Clutter Road will be reconstructed to a two lane multi-modal local street section with a cul-de-sac or hammerhead at the west end. Water, sewer and storm water systems will be installed.

f) Coffee Creek Industrial Area Sewer Extensions

A new sewer collector will be installed to connect existing sewer collection pipes with new development in the Coffee Creek Industrial Area and extend to the new sewer to be constructed as part of the Day Road project.

g) Lower SW Grahams Ferry Road Storm Outfall

A large diameter stormwater pipe serving as the main discharge outfall for the CCIA will be installed in lower SW Grahams Ferry Road.

h) Coffee Creek Industrial Area Regional Detention Pond

Construct a regional detention pond with a surface area of approximately 260,000 square feet with an outfall to Basalt Creek.

i) Coffee Creek Fiber Optic Network

Fiber optic conduit and cable will be installed concurrent with other dry utilities as various roads are constructed.

j) Railroad Undercrossing

Grahams Ferry Road undercrossing project development. Perform preliminary analysis to determine needs and requirements for a modified underpass on Grahams Ferry Road and potentially partially fund improvements.

B. Debt Service and Plan Administration

This project will allow for the repayment of costs associated with the implementation of the Coffee Creek Urban Renewal Plan. It also includes ongoing administration and any financing costs associated with issuing long- and short-term debt, relocation costs and other administrative costs.

VI. PROPERTY ACQUISITION AND DISPOSITION

The Plan authorizes the acquisition and disposition of property as described in this section. Property includes any and all interests in property, including fee simple ownership, lease, easements, licenses, or other rights to use. If property is acquired it will be identified in the Plan through a Minor Amendment. Identification of property to be acquired and the anticipated disposition of the property is required by ORS 457.085(g).

A. Property acquisition for public improvements

The Agency may acquire any property within the Area for the public improvement projects undertaken pursuant to the Plan by all legal means, including use of eminent domain. Good faith negotiations for such acquisitions must occur prior to institution of eminent domain procedures.

B. Property acquisition – from willing sellers

The Plan authorizes Agency acquisition of any interest in property within the Area that the Agency finds is necessary to support private redevelopment, but only in those cases where the property owner wishes to convey such interest to the Agency. The Plan does not authorize the Agency to use the power of eminent domain to acquire property from a private party to transfer property to another private party for private redevelopment. Property acquisition from willing sellers may be required to support development of projects within the Area.

C. Land disposition

The Agency will dispose of property acquired for a public improvement project by conveyance to the appropriate public agency responsible for the construction and/or maintenance of the public improvement. The Agency may retain such property during the construction of the public improvement.

The Agency may dispose of property acquired under Subsection B of this Section VI by conveying any interest in property acquired. Property shall be conveyed at its fair reuse value. Fair reuse value is the value, whether expressed in terms of rental or capital price, at which the urban renewal agency, in its discretion, determines such land should be made available in order that it may be developed, redeveloped, cleared, conserved, or rehabilitated for the purposes specified in such plan. Because fair reuse value reflects limitations on the use of the property to those purposes specified in the Plan, the value may be lower than the property's fair market value.

Where land is sold or leased, the purchaser or lessee must agree to use the land for the purposes designated in the Plan and to begin and complete the building of its improvements within a period of time that the Agency determines is reasonable.

VII. RELOCATION METHODS

When the Agency acquires occupied property under the Plan, residential or commercial occupants of such property shall be offered relocation assistance, as required under applicable

state law. Prior to such acquisition, the Agency shall adopt rules and regulations, as necessary, for the administration of relocation assistance. No specific acquisitions that would result in relocation benefits have been identified, however, there are plans to acquire land for infrastructure which may trigger relocation benefits in the future in the Area.

VIII. TAX INCREMENT FINANCING OF PLAN

Tax increment financing consists of using annual tax increment revenues to make payments on debt, usually in the form of bank loans or revenue bonds. The proceeds of the bonds are used to finance the urban renewal projects authorized in the Plan. Bonds may be either long-term or short-term.

Tax increment revenues equal most of the annual property taxes imposed on the cumulative *increase* in assessed value within an urban renewal area over the total assessed value at the time an urban renewal plan is adopted. (Under current law, the property taxes for general obligation (GO) bonds and local option levies approved after October 6, 2001 are not part of the tax increment revenues.)

A. General description of the proposed financing methods

The Plan will be financed using a combination of revenue sources. These include:

- Tax increment revenues:
- Advances, loans, grants, and any other form of financial assistance from the federal, state, or local governments, or other public bodies;
- Loans, grants, dedications, or other contributions from private developers and property owners, including, but not limited to, assessment districts; and
- Any other public or private source.

Revenues obtained by the Agency will be used to pay or repay the costs, expenses, advancements, and indebtedness incurred in (1) planning or undertaking project activities, or (2) otherwise exercising any of the powers granted by ORS Chapter 457 in connection with the implementation of this Plan.

B. Tax increment financing and maximum indebtedness

The Plan may be financed, in whole or in part, by tax increment revenues allocated to the Agency, as provided in ORS Chapter 457. The ad valorem taxes, if any, levied by a taxing district in which all or a portion of the Area is located, shall be divided as provided in Section 1c, Article IX of the Oregon Constitution, and ORS 457.440. Amounts collected pursuant to ORS 457.440 shall be deposited into the unsegregated tax collections account and distributed to the Agency based upon the distribution schedule established under ORS 311.390.

The maximum amount of indebtedness that may be issued or incurred under the Plan, based upon good faith estimates of the scope and costs of projects in the Plan and the schedule for their completion is \$67,000,000 (sixty seven million dollars). This amount is the principal of such indebtedness and does not include interest or indebtedness incurred to refund or refinance existing indebtedness or interest earned on bond proceeds. It does

include initial bond financing fees and interest earned on tax increment proceeds, separate from interest on bond proceeds.

IX. FUTURE AMENDMENTS TO PLAN

The Plan may be amended as described in this section.

A. Substantial Amendments

Substantial Amendments, in accordance with ORS 457.085(2)(i), shall require the same notice, hearing, and approval procedure required of the original Plan, under ORS 457.095, including public involvement, consultation with taxing districts, presentation to the Agency, the Planning Commission, and adoption by the City Council by non-emergency ordinance after a hearing. Notice of such hearing shall be provided to individuals or households within the City of Wilsonville, as required by ORS 457.120. Notice of adoption of a Substantial Amendment shall be provided in accordance with ORS 457.095 and 457.115. Substantial Amendments will be reviewed by the Urban Renewal Task Force.

Substantial Amendments are amendments that:

- 1. Add land to the urban renewal area, except for an addition of land that totals not more than 1% of the existing area of the urban renewal area; or
- 2. Increase the maximum amount of indebtedness that can be issued or incurred under the Plan.

B. Council Approved Amendments

Council Approved Amendments consist solely of those changes found by the Agency to be significant changes to the goals and objectives of the Plan. Council Approved Amendments shall require approval by the Agency by resolution and approval by the City Council by resolution. Council Approved Amendments will be reviewed by the Urban Renewal Task Force.

C. Minor Amendments

Minor Amendments are amendments that are not Substantial Amendments or Council Approved Amendments as defined in this Plan and in ORS 457. Minor Amendments require approval by the Agency by resolution.

D. Amendments to the Wilsonville Comprehensive Plan/Washington County Comprehensive Plan and/or Wilsonville Zoning Ordinance/Washington County Zoning Ordinance.

Amendments to the Wilsonville Comprehensive Plan, Washington County Comprehensive Plan and/or Wilsonville Zoning Ordinance or Washington County Zoning Ordinance that affect the Urban Renewal Plan and/or the Urban Renewal Area shall be incorporated automatically within the Urban Renewal Plan without any separate action required by the Agency, Washington County or the City Council.

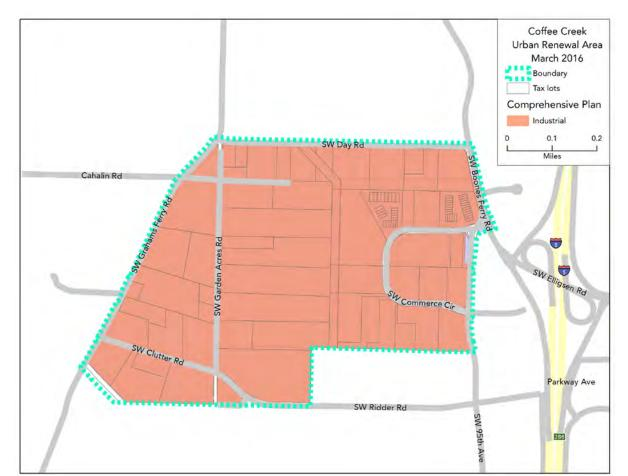


Figure 2 – Comprehensive Plan Designations

Source: ECONorthwest

The properties are identified as industrial in both the City of Wilsonville and Washington County Comprehensive Plans.

X. <u>RELATIONSHIP TO LOCAL OBJECTIVES</u>

The Plan relates to local planning and development objectives contained within the Washington County Comprehensive Plan, Washington County Community Development Code, Article III Land Use Districts, Wilsonville Comprehensive Plan, the Wilsonville Planning and Land Development Ordinance (Chapter 4 Sections 4.100 -4.141 Zoning), and the Transportation System Plan. The following section describes the purpose and intent of these plans, the particular goals and policies within each planning document to which the proposed Plan relates, and an explanation of how the Plan relates to these goals and policies. The numbering of the goals, policies, and implementation strategies will reflect the numbering that occurs in the original document. Italicized text is text that *has* been taken directly from an original planning document.

The Comprehensive Plan designations are shown in Figure 2. The maximum densities and building requirements are contained in the Washington County Community Development Code. The proposed land uses conform to Figure 2, the comprehensive plan designations and the maximum densities and building requirements can be found in the Washington County Community Development Code and the Wilsonville Planning and Land Development Ordinance also known as the Development Code of Zoning Code, Chapter 4 of the Wilsonville Code.

This is not a comprehensive list of all parts of the Washington County Comprehensive Plan and Wilsonville Comprehensive Plan that are supported by this Plan. This list includes the major Goals and Policies from the comprehensive plans that are in conformance with the urban renewal plan however, there may be other Goals and Policies that are not listed, but are still in conformance with this Plan.

A. City of Wilsonville Comprehensive Plan

The Plan conforms to the Citizen Involvement, Urban Growth Management, Public Facilities and Services, Transportation, and Use and Development goals as it contains projects to upgrade the transportation and utility infrastructure, to support existing business and allow for development of new businesses to create jobs, utilizing underutilized and/or blighted sites.

Citizen Involvement

To encourage and provide means for interested parties to be involved in land use planning processes, on individual cases and city-wide programs and policies.

The Plan conforms to the Citizen Involvement goal as it has undergone ongoing citizen involvement in its preparation. The City of Wilsonville adopted an Urban Renewal Strategic Plan in 2015 that had as one of its components the creation of a new urban renewal area in Coffee Creek. That plan had a guiding Task Force with meetings open to the public, there were articles in the Boones Ferry Messenger and an open house was held on the Urban Renewal Strategic Plan. In addition, the city put the formation of the new district out for an advisory vote in the November 2015 election and received majority support.

As part of the Coffee Creek Urban Renewal Plan preparation, the original Task Force was briefed again, another open house was held and there were hearings by the Washington County Planning Commission, Washington County Commission, Wilsonville Planning Commission, and Wilsonville City Council.

Urban Growth Management

To allow for urban growth while maintaining community livability, consistent with economics of development, city administration, and the provision of public facilities and services.

The Plan conforms to the Urban Growth management Policy as it envisions development of the Area into industrial uses as conform to future comprehensive plan designations. As this land develops, it will be annexed into the City of Wilsonville. The Plan is designed to help provide the infrastructure necessary to allow for the future development, providing the employment opportunities and the provision of public facilities and services.

Public Facilities and Services

GOAL 3.1: To assure that good quality public facilities and services are available with adequate, but not excessive, capacity to meet community needs, while also assuring that growth does not exceed the community's commitment to provide adequate facilities and services.

Water:

Policy 3.1.5 The City shall continue to develop, operate and maintain a water system, including wells, pumps, reservoirs, transmission mains and a surface water treatment plant capable of serving all urban development within the incorporated City limits, in conformance with federal, state, and regional water quality standards. The City shall also continue to maintain the lines of the distribution system once they have been installed and accepted by the City.

The Plan conforms to this section of the comprehensive plan as a project funded through the Plan is the construction of new water lines in SW Grahams Ferry Road and Clutter Road.

Fire:

Policy 3.1.8 The City of Wilsonville shall continue to coordinate planning for fire safety with the Tualatin Valley Fire and Rescue District.

The Plan conforms to this section of the Comprehensive Plan as development will comply with Fire Safety requirements. Inclusion of new water lines in Grahams Ferry Road and Clutter Road will assist in provision of water for fire response needs.

Transportation:

GOAL 3.2: To encourage and support the availability of a variety of transportation choices for moving people that balance vehicular use with other transportation modes, including walking, bicycling and transit in order to avoid principal reliance upon any one mode of transportation.

Policy 3.2.1 To provide for safe and efficient vehicular, transit, pedestrian and bicycle access and circulation.

Implementation Measure 3.3.1.a. Encourage a balance among housing, employment, and commercial activities within the City so more people are able to live and work within Wilsonville, thereby reducing cross-jurisdictional commuting.

Implementation Measure 3.3.2.a. Provide pedestrian and bicycle connections between residential neighborhoods and major commercial, industrial, and recreational activity centers throughout the city, as shown in the Bicycle and Pedestrian Master Plan. Coordinate the system of pathways planned by adjacent jurisdictions to allow for regional travel.

Implementation Measure 3.3.2.b. Concrete sidewalks will be provided on both sides of all streets unless waived when alternative provisions are found to adequately address pedestrian needs.

Implementation Measure 3.3.2.c. Transportation facilities shall be ADA-compliant.

Implementation Measure 3.3.2.d. Fill gaps in the existing sidewalk and off-street pathway systems to create a continuous network of safe and accessible bicycle and pedestrian facilities.

Goal 3.4 To facilitate sage, efficient and economic flow of freight and other goods and services within the city and the region.

Policy 3.4.1 Upgrade and/or complete the street network on the west side of I-5, including in the Coffee Creek and Basalt Creek areas, to serve warehousing, distribution, and other industrial uses located there.

GOAL 3.8: To maintain coordination with neighboring cities, counties, Metro, ODOT local

businesses, residents and transportation service providers regarding transportation planning and implementation.

The Plan is in conformance with the Transportation section of the Comprehensive Plan as projects to be funded in the Plan are transportation projects to allow for a more efficient transportation system, including multimodal travel, and to complete the transportation system in the Area. The city of Wilsonville is coordinating these improvements with the Washington County and the State of Oregon.

Land Use and Development

GOAL 4.1 To have an attractive, functional, economically vital community with a balance of different types of land uses.

Policy 4.1.3 City of Wilsonville shall encourage light industry compatible with the residential and urban nature of the City.

Implementation Measure 4.1.3.a Develop an attractive and economically sound community.

Implementation Measure 4.1.3.b Maintain high-quality industrial development that enhances the livability of the area and promotes diversified economic growth and a broad tax base.

Implementation Measure 4.1.3.e Site industries where they can take advantage of existing transportation corridors such as the freeway, river, and railroad.

Implementation Measure 4.1.3.f Encourage a diversity of industries compatible with the Plan to provide a variety of jobs for the citizens of the City and the local area.

The Plan conforms to this section of the Comprehensive Plan as the development of infrastructure will help facilitate access to any new industrial development within the Area, providing access to industrial lands and new employment opportunities in the Area.

B. City of Wilsonville Economic Development Policy

The City of Wilsonville Economic Development Strategy was adopted in August of 2012. It specified ten key actions, one of which is relevant:

Action 3.1 Coordinate capital improvement planning to ensure infrastructure availability on employment land.

The Plan is in conformance with the Economic Development Policy as some of the projects to be completed are infrastructure projects. The transportation projects will allow for a more efficient transportation system and to complete the transportation system in the Area, allowing for increased growth on employment land. The utility projects will provide the necessary infrastructure to support the growth on employment land.

C. Washington County Comprehensive Plan

The Plan conforms to the Citizen Involvement, Intergovernmental Coordination, Urbanization, Managing Growth, Roles and Responsibilities for Serving Growth, Urban Area Economy, Public Facilities and Services, Transportation, and Land Use Conservation policies/goals as it contains projects to upgrade the transportation and utility infrastructure, to support existing business and allow for development of new businesses to create jobs, utilizing underutilized and/or blighted sites.

Policy: Citizen Involvement

It is the policy of Washington County to encourage citizen participation in all phases of the planning process and to provide opportunities for continuing involvement and effective communication between citizens and their County government.

The Plan conforms to the Citizen Involvement goal as it has undergone ongoing citizen involvement in its preparation. The City of Wilsonville adopted an Urban Renewal Strategic Plan in 2015 that had as one of its components the creation of a new urban renewal area in Coffee Creek. That plan had a guiding Task Force with meetings open to the public, there were articles in the Boones Ferry Messenger and an open house was held on the Urban Renewal Strategic Plan. In addition, the city put the formation of the new district out for an advisory vote in the November 2015 election and received majority support. As part of the Coffee Creek Urban Renewal Plan preparation, the original Task

Force was briefed again, another open house was held and there were hearings by the Washington County Planning Commission, Washington County Commission, Wilsonville Planning Commission, and Wilsonville City Council.

Policy: Intergovernmental Coordination

It is the policy of Washington County to effectively coordinate its planning and development efforts with Federal, State and other local governments and Special Districts to ensure that the various programs and activities undertaken by these bodies are consistent with the County Comprehensive Plan.

The Plan conforms to the Intergovernmental Coordination Policy as it will be implemented by the City of Wilsonville as the lands within the Area will be annexed as they become developed. In order to pursue these infrastructure developments, the County needs to coordinate with the City of Wilsonville to allow for the establishment of the urban renewal area. In addition, all impacted taxing districts are being provided detailed information about the plan and the potential impacts on them.

Policy: Urbanization

It is the policy of Washington County to establish a growth management system for the unincorporated areas within the UGB which promotes:

- 1. Efficient economic provision of public facilities and services;
- 2. Infill development in established areas while preserving existing neighborhood character;
- 3. Development near or contiguous to existing urban development where services are available;
- 4. Parcelization of land such that future development at urban densities can take place;
- 5. Development which is compatible with existing land uses;
- 6. Agriculture use of agriculture land until services are available to allow development;
- 7. Development in concert with adopted community plans.

The Plan conforms to the Urbanization Policy as it envisions development of the Area into industrial uses as conforms to the comprehensive plan designations. As this land develops, it will be annexed into the City of Wilsonville. The Plan is designed to help provide the infrastructure necessary to allow for the future development, providing the desired efficient economic provision of public facilities and services.

Policy: Managing Growth

It is the policy of Washington County to manage growth on unincorporated lands within the UGB such that public facilities and services are available to support orderly urban development. This policy applies to urban unincorporated lands, except in New Urban Areas which are subject to Policy 44. The Plan conforms to the Managing Growth Policy as it envisions development of the Area into industrial uses as conforms to the comprehensive plan designations. As this land develops, it will be annexed into the city of Wilsonville. The Plan is designed to help provide the infrastructure necessary to allow for the future development, providing the desired efficient economic provision of public facilities and services to support orderly urban development.

Policy: Roles and Responsibilities for Serving Growth

It is the policy of Washington County to work with service providers, including cities and special service districts and Metro, to ensure that facilities and services required for growth will be provided when needed by the agency or agencies best able to do so in a cost effective and efficient manner.

The Plan conforms to the Roles and Responsibilities for Serving Growth Policy as it envisions development of the Area into industrial uses as conforms to the comprehensive plan designations. As this land develops, it will be annexed into the city of Wilsonville. The Plan is designed to help provide the infrastructure necessary to allow for the future development, providing the desired provision of public facilities and services by the agencies that will provide the future services to the Area.

Policy: Urban Area Economy

It is the policy of Washington County to encourage and participate in activities which strengthen the local economy through:

- 1. Retention and expansion of existing businesses and industry;
- 2. Provision of diverse employment opportunities;
- 3. Education and training of the local labor force; and
- 4. Continued diversification of the County's economic base.

The Plan conforms to the Urban Area Economy Policy as it envisions development of the Area into industrial uses, both of existing and new industry, providing industrial wage employment opportunities in Washington County.

Policy: Public Facilities and Services: Sanitary Sewerage Collection and Treatment

It is the policy of Washington County that whenever feasible all areas within the UGB be served with sanitary sere service as provided in the Regional Wastewater Treatment Management Plan.

The Plan conforms to the Public Facilities and Service: Sanitary Sewerage Collection and Treatment Policy as it provides sanitary sewer facilities to the Area by installing, if necessary, sanitary sewer systems in the roads as they are either constructed or upgraded.

Policy: Public Facilities and Services: Water Supply and Distribution

It is the policy of Washington County that all residences and businesses be served with an adequate supply of potable water for consumption and fire suppression purposes.

The Plan conforms to the Public Facilities: Service Water Supply and Distribution Policy as it provides water facilities to the Area by installing, if necessary, water systems in the roads as they are either constructed or upgraded.

Policy: Public Facilities and Services: Drainage Management

It is the policy of Washington County that drainage be managed Countywide through a system which coordinates the activities of County agencies, local jurisdictions and special districts, ad addresses both the water quality and quantity aspects of drainage management.

The Plan conforms to the Public Facilities: Drainage Management Policy as it provides draining management facilities to the Area by installing drainage systems, if necessary, as the roads are either constructed or upgraded. The projects identified in the Plan also include an outfall at Lower Grahams Ferry Road and a Coffee Creek Industrial Area Regional Detention Pond.

Policy: Transportation

It is the policy of Washington County to regulate the existing transportation system and to provide for the future transportation needs of the County through the development of a Transportation Plan as an Element of the Comprehensive Plan.

The Plan conforms to the Transportation Policy as the main projects identified in the Plan are transportation related and will improve or construct SW Day Road, SW Grahams Ferry Road, Java Road, SW Garden Acres Road, and SW Clutter Road.

Policy: Transportation Conservation

It is the policy of Washington County to establish a balanced and efficient transportation system which implements the land use plan and is designed to minimize energy impacts.

The Plan conforms to the Transportation Policy as the main projects identified in the Plan are transportation related and will improve or construct SW Day Road, SW Grahams Ferry Road, Java Road, SW Garden Acres Road, and SW Clutter Road.

Policy: Land Use Conservation

It is the policy of Washington County to develop land use strategies which take advantage of density and location to reduce the need to travel, increase access to transit, increase the use of alternate modes of transportation, including transit and permit building configurations which increase the heating and cooling of residences.

The Coffee Creek Area is located in close proximity to I-5, a major transportation route for industrial uses. The full development of the Area will add needed jobs and be close to transportation networks. It is anticipated that the city of Wilsonville's SMART transit system will serve the Area.

APPENDIX A: LEGAL DESCRIPTION



AKS ENGINEERING & FORESTRY, LLC 12565 SW Herman Road, Suite 100, Tualatin, DR 97062 P: (503) 563-615] P: (503) 563-6152

AKS Job #5438

OFFICES IN: TUALATIN, OR - VANCOUVER, WA - SALEM-KEIZER, OR

Coffee Creek Urban Renewal District

EXHIBIT A

Legal Description

A tract of land located in the Northeast One-Quarter, Southeast One-Quarter, Southwest One-Quarter, and Northwest One-Quarter of Section 2, and the Northeast One-Quarter and Southeast One-Quarter of Section 3, Township 3 South, Range 1 West, Willamette Meridian, Washington County, Oregon and being more particularly described as follows:

Beginning at the southwest corner of Lot 13 of the plat "Edwards Business Industrial Park No. 2"; thence along the southerly line of said Lot 13, and the southerly line of Lots 14 through 16 of said plat and the easterly extension thereof, Easterly 1,634 feet, more or less, to the easterly right-of-way line of SW 95th Avenue; thence along said easterly right-of-way line, Northerly 1,473 feet, more or less, to the most northerly point on said easterly right-of-way line; thence leaving said easterly right-of-way line, Northeasterly 154 feet, more or less, to the easterly rightof-way line of SW Boones Ferry Road; thence along said easterly right-of-way line, Northwesterly 1,018 feet, more or less, to the easterly extension of the northerly right-of-way line of SW Day Road; thence along said easterly extension and the northerly right-of-way line of SW Day Road and the northerly line of Document Number 2004-063726, Westerly 3,014 feet, more or less, to the southwesterly corner of Document Number 89000075, also being on the easterly right-of-way line of SW Grahams Ferry Road; thence along said easterly right-of-way line, Northerly 132 feet, more or less; thence Westerly 80 feet, more or less, to the westerly right-of-way line of SW Grahams Ferry Road; thence along said westerly right of-way line, Southwesterly 3,381 feet, more or less, to the westerly extension of the southwesterly right-ofway line of Oregon Electric Railway; thence along said westerly extension and the southwesterly right-of-way line of Oregon Electric Railway, Southeasterly 569 feet, more or less, to the south line of Section 3, also being a point on the Washington/Clackamas County line; thence along said south Section 3 line and the south line of Section 2 and said County line, Easterly 2,313 feet, more or less, to the southerly extension of the easterly line of Parcel 1 of Partition Plat 1995-101; thence along said southerly extension and the easterly line of Parcel 1 of Partition Plat 1995-101, Northerly 664 feet, more or less, to the southerly line of Lot 12 of the plat "Garden Acres", also being the northwesterly corner of the Bonneville Power Administration Oregon City Substation (Document Number 95005916); thence along the northerly line of said Document Number 95005916, Easterly 323 feet, more or less, to the Point of Beginning.

The above described tract of land contains 259 acres, more or less.

7/15/2016

REGISTERED PROFESSIONAL LAND SURVEYOR

OREGON
JANUARY 9, 2007
NICK WHITE
7055215

RENEWS: 6/30/18

Report Accompanying the Coffee Creek Urban Renewal Plan

Adopted by the City of Wilsonville October 17, 2016 Ordinance No. 796

Coffee Creek Urban Renewal Area

Consultant Team **Elaine Howard Consulting, LLC**Elaine Howard

ECONorthwest

Nick Popenuk Ali Danko Lizzie Gooding Rob Wyman



TABLE OF CONTENTS

I. INTRODUCTION
II. EXISTING PHYSICAL, SOCIAL, AND ECONOMIC CONDITIONS AND IMPACTS ON MUNICIPAL SERVICES
III. REASONS FOR SELECTION OF EACH URBAN RENEWAL AREA IN THE PLAN 39
IV. THE RELATIONSHIP BETWEEN URBAN RENEWAL PROJECTS AND THE EXISTING CONDITIONS IN THE URBAN RENEWAL AREA
V. THE ESTIMATED TOTAL COST OF EACH PROJECT AND THE SOURCES OF MONEYS TO PAY SUCH COSTS
VI. THE ANTICIPATED COMPLETION DATE FOR EACH PROJECT 43
VII. THE ESTIMATED AMOUNT OF TAX INCREMENT REVENUES REQUIRED AND THE ANTICIPATED YEAR IN WHICH INDEBTEDNESS WILL BE RETIRED 47
VIII.FINANCIAL ANALYSIS OF THE PLAN5
IX. IMPACT OF THE TAX INCREMENT FINANCING54
X. COMPLIANCE WITH STATUTORY LIMITS ON ASSESSED VALUE AND SIZE OF URBAN RENEWAL AREA58
XI. RELOCATION REPORT58

I. INTRODUCTION

The Report on the Coffee Creek Urban Renewal Plan (Report) contains background information and project details that pertain to the Coffee Creek Urban Renewal Plan (Plan). The Report is not a legal part of the Plan, but is intended to provide public information and support the findings made by the City Council as part of the approval of the Plan. The Report provides the analysis required to meet the standards of ORS 457.085(3), including financial feasibility. The format of the Report is based on this statute. The Report documents not only the proposed projects in the Plan, but also documents the existing conditions in the Coffee Creek Urban Renewal Area (Area).

The Report provides only guidance on how the urban renewal plan might be implemented. As the Wilsonville Urban Renewal Agency (Agency) reviews revenues and potential projects each year, it has the authority to make adjustments to the assumptions in this Report. The Agency may allocate budgets differently, adjust the timing of the projects, decide to incur debt at different timeframes than projected in this Report, and make other changes, as allowed in the amendments section of the Plan.

Coffee Creek
Urban Renewal Area
March 2016

Boundary
Tax lots
0 0.1 0.2
Miles

SW Clatter Rd

Parkway Ave

Figure 1 – Coffee Creek Urban Renewal Plan Area Boundary

Source: ECONorthwest

II. EXISTING PHYSICAL, SOCIAL, AND ECONOMIC CONDITIONS AND IMPACTS ON MUNICIPAL SERVICES

This section of the Report describes existing conditions within the Coffee Creek Urban Renewal Area and documents the occurrence of "blighted areas," as defined by ORS 457.010(1).

A. Physical Conditions

1. Land Use

The Coffee Creek Urban Renewal Feasibility Study Area (Coffee Creek) shown in Figure 1, contains 59 parcels consisting of 231.81 acres and 26.54 acres of existing right of way, for a total of 258.35 acres.

Coffee Creek is located in the northwest area of Wilsonville with some of the tax lots within the City limits and some in unincorporated Washington County.

An analysis of property classification data from Washington County FY 2015/16 Assessment and Taxation database was used to determine the land use designation of parcels in Coffee Creek. By acreage, Commercial use accounts for the largest land use within the area (34%). This is followed by Single Family Residential (26%), and Farmland (17%). The total land uses of the Coffee Creek, by acreage and parcel, are shown in Table 1.

Table 1 – Existing Land Use of Area

Existing Land Use	Parcels	Acres	Percent of Acres
Commercial	22	79.59	34.3%
SF Residential	19	60.97	26.3%
Farmland	5	38.40	16.6%
Industrial	6	26.17	11.3%
Vacant	4	17.40	7.5%
MF Residential	2	8.65	3.7%
Exempt	1	0.63	0.3%
Total	59	231.81	100.0%

Calculated by ECONorthwest with source data from the Washington County Office of Assessor and Taxation

2. Zoning and Comprehensive Plan Designations

As shown in Table 2, some of these properties are in the City of Wilsonville and some in unincorporated Washington County. Some will have City of Wilsonville zoning and comprehensive plan categories and some will have Washington County zoning and comprehensive plan categories. The tax lots that are unincorporated are located within the Urban Growth Boundary. The tax lots that are located within the City of Wilsonville are currently zoned Planned Development Industrial. The properties are all designated as Industrial in the Comprehensive Plan.

In adding the Coffee Creek Master Plan area to the Urban Growth Boundary, Metro required the City to agree to plan the land to be used for regionally significant industrial purposes which allow large-lot and standard-industrial uses and limits non-industrial uses. When land located in the Coffee Creek Master Plan area is annexed to the city of Wilsonville, the land is ultimately planned to be zoned as planned development industrial – regionally significant industrial (PDI-RSI). This zone is appropriate for most light manufacturing, warehousing, distribution, and flex uses. Corporate headquarters and technology campuses are also allowed. Retail and service uses are allowed as long as their uses are limited, as specified in the zoning code. Office uses may not exceed 20% of the total floor area within a site. The PDI-RSIA designation will help meet the region's documented needs for high-wage light industrial development, and provide a land use type that is compatible with surrounding industrial uses. ¹

As illustrated in Table 2 and Figure 2, the majority (66%) of the Area by acreage is zoned as Future Development-20 acre minimum (FD-20). The remainder of the acreage (33%) is zoned Planned Development Industrial, except for two small tax lots on the edges of the Area, one of which is zoned Planned Development Commercial, and another zoned Agriculture and Forestry District. These two outlier tax lots are small slivers of land that account for less than 1% of the acreage of the Area.²

¹ Coffee Creek Industrial Master Plan, p8.

² City of Wilsonville staff noted that one tax lot in the area was recently annexed into the City and has been zoned as Regionally Significant Industrial. However, this zoning is not reflected in the Metro RLIS 2016 Quarter 1 GIS data set, which was the official source used for our analysis.

Table 2 – Existing Zoning Designations of Area

			Percent of
Zoning	Parcels	Acres	Acres
Future Urban Development - 20 acre min.	38	153.39	66.2%
Planned Development Industrial	19	77.23	33.3%
Agriculture and Forestry District	1	0.63	0.3%
Planned Development Commercial	1	0.56	0.2%
Grand Total	21	231.81	100.0%

Calculated by ECONorthwest with source data from Metro RLIS 2016 Quarter 1

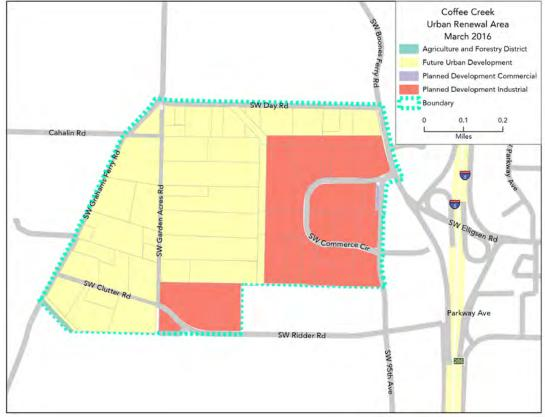
As illustrated in Table 3, 100% of the acreage is designated as Industrial in the Washington County Comprehensive Plan and the City of Wilsonville Comprehensive Plan.

Table 3 – Existing Comprehensive Plan Designations of Area

Comprehensive Plan	Parcels		Acres	Percent of Acres
Industrial		59	231.81	100.00%
Total		59	231.81	100.00%

Source: Washington County Assessor Data

Figure 2 – Area Zoning Designations



Source: ECONorthwest with data from Metro RLIS 2016 Q1



Figure 3 – Area Comprehensive Plan Designations

Source: ECONorthwest

B. Infrastructure

This section identifies the existing conditions in the Area to assist in establishing blight. There are projects listed in City of Wilsonville master plans and Transportation System Plan that identify these existing conditions. This does not mean all of these projects are included in the urban renewal plan. The specific projects to be included in the urban renewal plan are listed in Sections IV and V of this document.

1. Transportation

The Wilsonville Transportation Systems Plan³ details the transportation needs within the Area.

Streets and Intersections

There are significant transportation needs within the Area:

• Garden Acres Road. Classified as a collector (TSP No. UU-08).

Construct a multi-modal three-lane roadway from Ridder Road to Day Road; project includes an upgraded signalized intersection or roundabout at Day Road, an upgraded unsignalized intersection at Ridder Road, and new unsignalized intersections at Java Road and Cahalin Road

• Day Road widening. Classified as a major arterial (TSP No. RW-02).

Widen and upgrade structural section of Day Road from Boones Ferry Road to Grahams Ferry Road to multi-modal five-lane major arterial; project includes improvements at the Day Road/Boones Ferry Road intersection.

• Clutter Road. Classified as a local street. Not listed in TSP (TSP only includes Collectors and above).

Upgrade Clutter Road to include landscaping, bike lanes, and sidewalks and dead-end with a cul-de-sac or similar treatment at the west end of Clutter Road.

• Grahams Ferry Road railroad undercrossing project development (TSP no. SI-02).

Perform or participate in project development to determine project scope for a modified railroad undercrossing on Grahams Ferry Road, and potentially partially fund improvements.

Grahams Ferry Road. Classified as a minor arterial (TSP No. UU-P4).

Widen and reconstruct Grahams Ferry Road from Tooze Road to Day Road to a multi-modal urban minor arterial; project includes a signalized intersection at Java Road and unsignalized intersections at Cahalin Road, Elligsen Way, Wheatland Drive and Malloy Way.

• Java Road. Classified as a Collector. TSP SI-01.

³ Wilsonville Transportation System Plan 2013. Project descriptions on page 86.

Construct new three-lane multi-modal urban collector from Garden Acres Road to Grahams Ferry Road.

2. Water

The water system needs for the Area are identified in the City of Wilsonville 2012 Water System Master Plan (Water Systems Master Plan). According to the Water System Master Plan, water improvements for the Area are considered to be Priority 3 projects, which are those projects that will happen as development or redevelopment occurs and. Priority 3 improvements include improvements intended to address poor or marginal hydrant coverage in developed industrial and commercial areas and provide water to currently unserved areas. There is an existing 12-inch water main in Ridder Road, an 18-inch main in Garden Acres road, and an 18-inch main in Day Road.

Appendix A - Figure 4 of the City of Wilsonville Water System Master Plan identifies needed water lines on Kinsman Road, Grahams Ferry Road, Java Road, and Clutter Road. Based on current planning, the Kinsman Road water line identified for the Area is no longer needed. All of the water lines needed for the Area are part of Project 362 (upsize costs) from Table 5-2 of the Water System Master Plan.⁴

An overall stormwater management system does not currently exist in the Area to the west of

3. Storm Water

the Commerce Circle industrial area. Specific stormwater infrastructure needs for the Area are identified in the 2011 Coffee Creek Industrial Area Infrastructure Study (CCIAIS). The Stormwater Master Plan identifies two projects needed in the Area: Project CLC-1, a regional detention/wetland facility adjacent to Basalt Creek; and Project CLC-3, a channel restoration project on the western edge of the Commerce Circle industrial area

As detailed in the Coffee Creek Industrial Area Master Plan, the Coffee Creek planning area is located within the Coffee Creek Basin. Basalt Creek, with its headwaters north of Day Road in the Basalt Creek Concept Plan Area, drains into Coffee Creek Lake.. In addition to the regional detention facility mentioned above (CLC-1), the CCIAIS identifies stormwater infrastructure needed to service the new road network within the Coffee Creek Industrial Area. Necessary infrastructure includes a combination of bioswales, street catch basins and inlets, and subsurface piping. In addition, all surface water generated by private development is expected to be managed and treated on-site with subdistrict facilities, such as detention swales and ponds. The Coffee Creek Industrial Area Master Plan also supports construction of "green street design standards" for collector street improvements.⁵

4. Sewer

The Coffee Creek Industrial Area is located entirely within the Coffee Creek Interceptor Sewer Basin. As described in the City of Wilsonville Wastewater Collection System Master Plan, the Coffee Creek Interceptor Sewer Basin is the City's largest basin, covering 2,340 acres, and consists primarily of industrial zoned land, with a commercial component near Elligsen Road, and residential areas within the Brenchley Estates and Ash Meadows developments. ⁶

⁴ City of Wilsonville 2012 Water System Master Plan

⁵ Coffee Creek Industrial Area Master Plan

⁶ City of Wilsonville Wastewater Collection Systems Master Plan, November 14, 2014

The Coffee Creek Industrial Area is served by the main Coffee Creek Interceptor which zig zags through the western half of the Area, providing current service to the Coffee Creek Correctional Facility located northwest of the Area. Sewer interceptors range in size from 15 to 27-inch diameter within the basin, with the portion of the interceptor within the area sized at 18 or 21-inch diameter.

There are a number of projects listed in the Capital Improvement Program, Table 7–1 of the Wastewater Collections System Master Plan, only some of which are directly within the Area, but all of which are impacted by increased discharges from the Area:

CIP – 01 - Coffee Creek Interceptor Railroad Undercrossing, 160 Lineal Feet (LF) of 21-inch diameter, railroad undercrossing. The existing undercrossing has capacity to serve Coffee Creek development and approximately 13% of the Basalt Creek, West Railroad, and Southwest 12th development prior to improvement. May require bore and jack construction.

 ${
m CIP-02}$ - Coffee Creek Interceptor Phase I, 1030 LF of 27-inch diameter, 610 LF of 30-inch diameter, and 1,020 LF of 36-inch diameter, from Boeckman Road to Barber Street.

CIP – 04 - Coffee Creek Interceptor Phase II, 2,000 LF of 21-inch diameter from P&W Railroad to Boeckman Road

 ${
m CIP-10}$ - Coffee Creek Interceptor Phase III, 4,090 LF of 36-inch diameter from Barber Street to Orepac Avenue

 ${\it CIP-27}$ - Coffee Creek – Clutter Road, 1,410 LF of 15-inch diameter, from Grahams Ferry Road to Garden Acres Road.

 ${\it CIP-28}$ - Coffee Creek – Ridder Road, 910 LF of 18-diameter, from Garden Acres Road to BPA Substation.

CIP – 29 - Coffee Creek - Grahams Ferry Road, 600 LF of 8-inch diameter, and 580 LF of 12-inch diameter, from Clutter Road to Cahalen Road.

CIP – 30 - Coffee Creek - Garden Acres, 1,480 LF of 8-inch diameter, from 25450 Southwest Garden Acres Road to Cahalin Road.

CIP - 31 - Coffee Creek – Day Road, 2,060 LF of 18-inch diameter, and 900 LF of 12-inch diameter, from Grahams Ferry Road to Boones Ferry Road.

 ${\it CIP}-32$ - Coffee Creek – Kinsman Road, 3,100 LF of 18-inch diameter from Day Road to Ridder Road.

The Wilsonville Capital Improvement Plan⁸ includes Project 2079: Coffee Creek Interceptor Phase 1 – design and construction to resolve deficiencies and upsize line to provide additional capacity for growth, and relocate sewer main within the Kinsman Road Extension project from Barber Street to Boeckman Road.

The Wilsonville Capital Improvement Plan 5-Year Forecast includes the following projects:

- Coffee Creek Interceptor Phase 1
- Coffee Creek Interceptor Railroad Undercrossing

5. Parks and Open Space

The Coffee Creek Industrial Area currently has no established public parks or open spaces. The City of Wilsonville Parks and Recreation Master Plan⁹ identifies the following project for the Area:

⁷ Coffee Creek Infrastructure Study, p 2.

⁸ City of Wilsonville Capital Improvement Projects, FY 2015/16

⁹ City of Wilsonville Parks and Recreation Master Plan, Figure 3, Park System Map

P13 Industrial Area Waysides: allowance for design and implementation of three Wayside areas along planned regional trails and community trails in this area. Allowance based on average cost of \$200,000 per Wayside, not including trail construction.

The vision for this area is to provide small turnout areas along the community trails that are easily accessible to employees. Recommendations for the waysides include:

- 1. Waysides provided within about ¼ mile of employees.
- 2. As development occurs in this area, locate and design the waysides. Securing easements or land for each of the waysides should occur as part of the development review and approval process.
- 3. Each wayside should include any of a variety of amenities to increase year-round usability and encourage employee activity during work breaks on a paved plaza area.
- 4. Besides the benches and shelters, the addition of interpretive signage can enhance the experience of viewing the wetlands the natural areas for their history and wildlife.
- 5. Consider the installation of periodic exercise stations at the waysides to provide active exercise incentives to trail participants.

6. Planning for Urban Renewal Area

The Wilsonville Capital Improvement Plan lists Coffee Creek Planning as a future project, identified for FY 2015/16. The project was specified to undertake an urban renewal feasibility study and plan for the annexation and infrastructure phasing. The urban renewal feasibility study has been completed.

7. Other Utilities

Electrical service, telecommunications service via fiber optic cable and natural gas services will also need to be extended into the Area to support development. These "dry" utilities are assumed to be constructed "as-needed" in support of specific developments. Private developments will be required to dedicate Public Utility Easements to facilitate extension of these utilities.

C. Social Conditions

For social conditions we refer to data from the US Census Bureau. The geographies used by the Census Bureau to summarize data do not strictly conform to the boundary of the Coffee Creek Urban Renewal Area. As such, we use the Census Bureau geographies that most closely align with the Urban Renewal Area boundary. Within the Coffee Creek Urban Renewal Area, there are 67 tax lots shown as residential use and another 3 parcels have manufactured structures. According to the US Census Bureau, ACS 2009-2013, this area is part of Census Tract 410670321101 and includes blocks 1018, 1062, 1063, 1064, and 1066. In these blocks, there were 64 residents. In these census blocks, 89% of the residents are white. The largest percentage of residents is between 10-14 years of age (11%). Not all demographic data is reported at the Census block level. Some data is only available at the block group level. The Coffee Creek Urban Renewal Area is located within US Census Block Group 1, in Census Tract 321.10, in Washington County, Oregon. However, the Coffee Creek Urban Renewal Area accounts for only 10% of the acreage of the block group,

and 3.0% of the population. Therefore the demographic data reported for the larger block group may not be indicative of the social conditions specific to the Coffee Creek Urban Renewal Area. However, this block group data is the most specific and recent data available for these social conditions. For the larger block group, 18% have earned a bachelor's degree or higher, another 39% have some college education without a degree, and another 30% have graduated from high school.

D. Economic Conditions

1. Taxable Value of Property within the Area

The estimated total assessed value of the Area from the FY 2015/16 Washington County tax rolls, including all real, personal, personal manufactured, and utility properties, is estimated to be \$84,613,785. Some properties are presently in unincorporated Washington County and some within the city of Wilsonville.

2. Building to Land Value Ratio

An analysis of property values can be used to evaluate the economic condition of real estate investments in a given area. The relationship of a property's improvement value (the value of buildings and other improvements to the property) to its land value is generally an accurate indicator of the condition of real estate investments. This relationship is referred to as the "Improvement to Land Value Ratio," or "I:L." The values used are real market values. In urban renewal areas, the I:L is often used to measure the intensity of development or the extent to which an area has achieved its short- and long-term development objectives. Table 4 below shows the improvement to land ratios for properties within Coffee Creek. The majority of parcels in the area (71% of the acreage) has I:L ratios of less than 1.0. In other words, the improvements on these properties are worth less than the land they sit on. Determining a "healthy" I:L ratio for this area is challenging, as it is zoned for industrial development, which typically have relatively low-value buildings, with large amounts of land devoted to storage, parking, and loading areas. Additionally, significant value for industrial uses often comes from machinery and equipment. These types of personal property are not reflected in an I:L analysis, which only looks at value from real property. Given these factors, ECONorthwest identifies a target I:L ratio of 2.0 for properties in this area. Only eight parcels in the area, including 12% of the acreage have I:L ratios of 2.0 or more in FY 2015-16. With the exception of the Commerce Circle subarea, the Coffee Creek area as a whole, is underdeveloped and not contributing significantly to the tax base in Wilsonville nor the tax base in Washington County.

Table 4 – I:L Ratio of Parcels in the Area

Improvement/Land Ratio	Parcels	Acres	Percent of Acres
Exempt	1	0.63	0.27%
No Improvement Value	8	34.05	14.69%
0.01-0.50	26	108.22	46.69%
0.51-1.00	8	23.35	10.07%
1.01-1.50	7	33.20	14.32%
1.51-2.00	1	4.32	1.86%
2.01-2.50	3	10.13	4.37%

2.51-3.00	1	3.93	1.70%
3.01-4.00	2	5.33	2.30%
>4.00	2	8.65	3.73%
Total	59	231.81	100.00%

Calculated by ECONorthwest with source data from Washington County Office of Assessment and Taxation

E. Impact on Municipal Services

The fiscal impact of tax increment financing on taxing districts that levy taxes within the Area (affected taxing districts) is described in Section IX Impact of Tax Increment Financing of this Report. This subsection discusses the fiscal impacts resulting from potential increases in demand for municipal services.

The projects being considered for future use of urban renewal are utility and transportation projects. The use of urban renewal funding for these projects allows the City to match other funding sources to actually construct the improvements. It also allows the City to tap a different funding source besides the City of Wilsonville's general fund, the City's system development charges (SDC), or Washington County Transportation Development Tax (TDT) funds to make these improvements.

It is anticipated that these improvements will catalyze development on the undeveloped and underdeveloped parcels. This development would not occur if the infrastructure is not upgraded. This development will require city services. However, since the majority of the property is within the urban growth boundary, the city has anticipated the need to provide infrastructure to the Area. As the development will be new construction or redevelopment, it will be up to current building code and will aid in any fire protection needs. An upgraded transportation system will also assist in fire prevention to the Area.

The financial impacts from tax increment collections will be countered by providing future jobs to the Wilsonville area and, in the future, placing property back on the property tax rolls with future increased tax bases for all taxing jurisdictions. As the parcels develop, they will be annexed, providing future tax revenue to the city of Wilsonville.

III. REASONS FOR SELECTION OF EACH URBAN RENEWAL AREA IN THE PLAN

The reason for selecting the Area is to provide the ability to fund improvements necessary to cure blight within the Area.

IV. THE RELATIONSHIP BETWEEN URBAN RENEWAL PROJECTS AND THE EXISTING CONDITIONS IN THE URBAN RENEWAL AREA

The projects identified for the Area are described below, including how they relate to the existing conditions in the Area.

A. Infrastructure Improvements

- 1. Upgrade/provide infrastructure as necessary to allow for the development or redevelopment of parcels within and adjacent to the urban renewal area. The specific projects include:
- SW Day Road: SW Boones Ferry Road to SW Grahams Ferry Road SW Day Road will be upgraded to a concrete surfaced five lane multi-modal urban (Major Arterial) standards including re-constructed intersections at SW Boones Ferry Road, and new a sewer system.

Existing conditions: Day Road exists in an asphalt surfaced three lane configuration without sidewalks. The pavement section is failing. The Day Road intersections at Grahams Ferry Road and Boones Ferry Road do not meet long-term mobility standards. The sewer system within the road does not exist.

• SW Grahams Ferry Road: SW Day Road to Railroad Underpass SW Grahams Ferry Road will be upgraded to multi-modal urban (Minor Arterial) standards, with sewer, water and storm water system, including intersections at SW Cahalin Road, Java Road, and SW Elligsen Way.

Existing conditions: The Graham's Ferry Road segment is a two-lane rural road section without sidewalks or bike lanes. The three intersections are unsignalized and do not meet urban standards. Sewer, water and storm water systems do not exist within the road.

SW Java Road

Construct new three lane road section with bike lanes, sidewalks, and landscaping from Garden Acres Road to Grahams Ferry Road.

Existing conditions: SW Java Road does not presently exist.

SW Garden Acres Road: SW Ridder Road to SW Day Road
 SW Garden Acres Road will be reconstructed to multi-modal urban (Collector)
 standards and will include a sewer and storm water system. The reconstruction will
 include intersections with SW Day Road, SW Cahalin Road, SW Java Road, and SW
 Ridder Road/SW Clutter Road. The intersection at SW Day Road will be
 reconfigured and will be signalized or may be constructed as a round-about.

Existing conditions: SW Garden Acres Road is a two lane rural road section that dead-ends at Day Road. It does not have sewer and storm water systems within the road.

• SW Clutter Road: SW Ridder Road to SW Grahams Ferry Road SW Clutter Road will be reconstructed to a two lane multi-modal local street section with a cul-de-sac or hammerhead at the west end. Water, sewer and storm water systems will be installed.

Existing conditions: SW Clutter Road is a two-lane rural road section without bike lanes or sidewalks. It does not have water, sewer and storm water systems within the road.

Coffee Creek Industrial Area Sewer Extensions

A new sewer collector will be installed to connect existing sewer collection pipes with new development in the Coffee Creek Industrial Area (CCIA) and extend to the new sewer to be constructed as part of the Day Road project.

Existing conditions: A main sewer collector exists in the southern reach of Garden Acres Road, turning west at approximately Java Road, and extending to the Coffee Creek Correctional Facility. No sewer lines exist east of Garden Acres Road.

• Lower SW Grahams Ferry Road Storm Outfall A large diameter stormwater pipe serving as the main discharge outfall for the CCIA will be installed in lower SW Grahams Ferry Road.

Existing conditions: No stormwater piping in SW Grahams Ferry Road exists.

Coffee Creek Industrial Area Regional Detention Pond
 Construct a regional detention pond with a surface area of approximately 260,000 square feet with an outfall to Basalt Creek.

Existing conditions: Basalt Creek flows through the regional detention pond site, which is bordered by small local stormwater detention ponds with inadequate capacity to control stormwater flows. Frequent flooding is experienced.

• Coffee Creek Fiber Optic Network

Fiber optic conduit and cable will be installed concurrent with other dry utilities as various roads are constructed.

Existing conditions: There is no fiber optic cable in the Coffee Creek Industrial Area.

• Railroad Undercrossing

Grahams Ferry Road undercrossing project development. Perform preliminary analysis to determine needs and requirements for a modified underpass on Grahams Ferry Road and potentially partially fund improvements.

Existing conditions: The current underpass allows two-way traffic, has severe height limitations and other deficiencies for existing and future users.

B. Debt Service and Administration

This project will allow for the repayment of costs associated with the implementation of the Coffee Creek Urban Renewal Plan. It also includes ongoing administration and any financing costs associated with issuing long- and short-term debt, relocation costs and other administrative costs.

Existing Conditions: As there is currently no urban renewal program, these activities do not exist.

V. THE ESTIMATED TOTAL COST OF EACH PROJECT AND THE SOURCES OF MONEYS TO PAY SUCH COSTS

The costs of the projects are shown in Table 5. The sources of funds in the project costs column are a combination of tax increment funds and other funds. There will be other funding sources sought to leverage urban renewal funds. These sources include City of Wilsonville general funds, system development funds, state funding, or other sources of funding the City may identify, including private developer contributions. The table below indicates some capacity within the \$67 million of maximum indebtedness to repay a portion of the other funding.

The allocations are the best estimates of expenditures at the time of preparation of the urban renewal plan. The Agency will be able to review and update the allocations on an annual basis when they prepare the annual budget. Nominal dollars are year of expenditure dollars, adjusted by 3% annually to account for inflation.

Table 5 – Projects to be Completed Using Urban Renewal Area Funds

	Project Costs			
Projects	2016 Dollars	Nominal Dollars		
SW Day Road	\$10,560,565	\$13,491,500		
SW Grahams Ferry Road	\$10,766,185	\$17,631,400		
SW Java Road	\$3,206,320	\$4,137,800		
SW Garden Acres Road	\$14,911,850	\$16,961,200		
SW Clutter Road	\$5,597,540	\$7,205,000		
Coffee Creek Industrial Area Sewer Extension	\$1,798,390	\$1,997,900		
Lower Grahams Ferry Road Storm Outfall	\$939,160	\$1,495,900		
Coffee Creek Regional Detention Pond	\$5,824,000	\$8,900,000		
Fiber Optic Cable	Included above	Included above		
Railroad Undercrossing	\$2,400,000	\$3,947,500		
Administration	\$1,222,582	\$1,874,600		
Finance Fees	\$1,000,700	\$1,382,000		
Total	\$58,227,292	\$79,025,000		
Sources of Funds				
SDC or other funds	\$11,282,276	\$14,025,000		
Interest Earnings	\$51,808	\$80,081		
Tax Increment Funds	\$46,893,208	\$64,919,919		
Total	\$58,227,292	\$79,025,000		

Source: City of Wilsonville, ECONorthwest forecasts

VI. THE ANTICIPATED COMPLETION DATE FOR EACH PROJECT

The schedule for construction of infrastructure projects will be based on the availability of funding and the specific infrastructure needs from proposed new development. The projects will be ongoing and will be completed as directed by the Agency. The assumptions in the finance plan are that the initial phase of private development could proceed with limited investment in new public infrastructure. The increase in assessed value from those initial developments would generate sufficient tax increment finance revenue to finance the construction of additional projects in the Plan.

The finance plan assumes that infrastructure projects in the early years of the urban renewal area would be funded through loans from the State of Oregon, with favorable payment terms that reflect the inherent lag time between when investments occur and when tax increment finance revenues increase as a result of those investments. City staff have had preliminary discussions with representatives of the Oregon Infrastructure Authority (IFA) and the Oregon Department of Transportation: Oregon Transportation Investment Board (OTIB), regarding the potential sources of funding and repayment terms for these initial urban renewal projects. The Area is anticipated to complete all projects in FYE 2034 and have sufficient tax increment finance revenue to terminate the district in FYE 2042. The projections in the financial model rely on assumptions for the amount, timing, and value of future speculative development in the Coffee Creek area. These assumptions are informed by the Coffee Creek Funding and Marketing Plan prepared by FCS Group (April 5, 2011). The assumptions have been updated to reflect the final urban renewal area boundary, and to provide more generic and conservative assumptions on value and timing of development. These assumptions are predicated on a strong economy with demand for industrial land in this location. Changes in market conditions could affect the assumed development schedule.

Projected project dates are in Table 6. The Agency may change the completion dates in their annual budgeting process or as project decisions are made in administering the urban renewal plan. The first year of tax increment collections is FY 2017/18.

Table 6 – Projects and Costs in Year of Expenditure Dollars

	• •	•						
PROJECT FUND								
	Total	2017-18	2018-19	2019-20	2020-21	2021-22	2022-23	2023-24
Resources								
Beginning Fund Balance		\$0	\$13,048	\$28,958	\$56,536	\$20,093	\$394,010	\$57,399
Pay-as-you-go (Transfer from TIF Fund)	\$14,884,919	\$56,448	\$312,345	\$534,733	\$153,274	\$433,517	\$317,219	\$628,953
Bond/Loan Proceeds	\$50,035,000	\$335,000	\$1,650,000	\$8,750,000	\$2,200,000	\$0	\$0	\$7,100,000
SDC or Other Funds	\$14,025,000	\$0	\$0	\$0	\$5,500,000		\$1,325,000	\$3,000,000
Interest Earnings	\$80,081	\$0	\$65	\$145	\$283	\$100	\$1,970	\$287
Total Resources	\$79,025,000	\$391,448	\$1,975,458	\$9,313,836	\$7,910,093	\$453,710	\$2,038,199	\$10,786,639
Expenditures (nominal \$)								
SW Day Road	-\$13,491,500						-\$1,919,300	-\$5,700,600
SW Grahams Ferry Road	-\$17,631,400							
SW Java Road	-\$4,137,800							-\$1,528,200
SW Garden Acres Road	-\$16,961,200	-\$318,300	-\$983,400	-\$7,878,500	-\$7,781,000			
SW Clutter Road	-\$7,205,000							-\$3,290,600
Coffee Creek Industrial Area Sewer Extension	-\$1,997,900		-\$872,400	-\$1,125,500				
Lower Grahams Ferry Road Storm Outfall	-\$1,495,900							
Regional Detention Pond	-\$8,900,200							
Railroad Undercrossing Project	-\$3,947,500							
Admin	-\$1,874,600	-\$53,000	-\$54,600	-\$56,300	-\$58,000	-\$59,700	-\$61,500	-\$63,300
Finance Fees	-\$1,382,000	-\$7,100	-\$36,100	-\$197,000	-\$51,000			-\$179,900
Total Expenditures	-\$79,025,000	-\$378,400	-\$1,946,500	-\$9,257,300	-\$7,890,000	-\$59,700	-\$1,980,800	-\$10,762,600
Ending Fund Balance		\$13,048	\$28,958	\$56,536	\$20,093	\$394,010	\$57,399	\$24,039

Table 6 – Projects and Costs in Year of Expenditure Dollars, page 2

PROJECT FUND									
	2024-25	2025-26	2026-27	2027-28	2028-29	2029-30	2030-31	2031-32	2032-33
Resources									
Beginning Fund Balance	\$24,039	\$42,530	\$486,533	\$1,295,037	\$1,984,027	\$3,077,557	\$14,071	\$5,052,633	\$70,301
Pay-as-you-go (Transfer from TIF Fund)	\$957,471	\$510,990	\$875,271	\$753,815	\$1,157,010	\$1,580,926	\$1,183,892	\$1,651,905	\$1,280,759
Bond/Loan Proceeds	\$8,750,000	\$0	\$0	\$0	\$0	\$0	\$10,500,000	\$0	\$10,750,000
SDC or Other Funds	\$3,000,000					\$1,200,000			
Interest Earnings	\$120	\$213	\$2,433	\$6,475	\$9,920	\$15,388	\$70	\$25,263	\$352
Total Resources	\$12,731,630	\$553,733	\$1,364,237	\$2,055,327	\$3,150,957	\$5,873,871	\$11,698,033	\$6,729,801	\$12,101,412
Expenditures (nominal \$)									
SW Day Road	-\$5,871,600								
SW Grahams Ferry Road							-\$2,751,700	-\$4,814,100	-\$4,958,400
SW Java Road	-\$2,609,600								
SW Garden Acres Road									
SW Clutter Road	-\$3,914,400								
Coffee Creek Industrial Area Sewer Exten									
Lower Grahams Ferry Road Storm Outfall							-\$372,600	-\$1,123,300	
Regional Detention Pond						-\$5,784,200	-\$3,116,000		
Railroad Undercrossing Project								-\$641,900	-\$3,305,600
Admin	-\$65,200	-\$67,200	-\$69,200	-\$71,300	-\$73,400	-\$75,600	-\$77,900	-\$80,200	-\$82,600
Finance Fees	-\$228,300						-\$327,200		-\$355,400
Total Expenditures	-\$12,689,100	-\$67,200	-\$69,200	-\$71,300	-\$73,400	-\$5,859,800	-\$6,645,400	-\$6,659,500	-\$8,702,000
Ending Fund Balance	\$42,530	\$486,533	\$1,295,037	\$1,984,027	\$3,077,557	\$14,071	\$5,052,633	\$70,301	\$3,399,412

Table 6 – Projects and Costs in Year of Expenditure Dollars, page 3

PROJECT FUND									
	2033-34	2034-35	2035-36	2036-37	2037-38	2038-39	2039-40	2040-41	2041-42
Resources									
Beginning Fund Balance	\$3,399,412	\$0	\$0	\$0	\$0	\$0	\$0	\$0	\$0
Pay-as-you-go (Transfer from TIF Fund)	\$1,775,891	\$87,700	\$90,300	\$93,000	\$95,800	\$98,700	\$101,600	\$104,700	\$48,700
Bond/Loan Proceeds	\$0	\$0	\$0	\$0	\$0	\$0	\$0	\$0	\$0
SDC or Other Funds									
Interest Earnings	\$16,997	\$0	\$0	\$0	\$0	\$0	\$0	\$0	\$0
Total Resources	\$5,192,300	\$87,700	\$90,300	\$93,000	\$95,800	\$98,700	\$101,600	\$104,700	\$48,700
Expenditures (nominal \$)									
SW Day Road									
SW Grahams Ferry Road	-\$5,107,200								
SW Java Road									
SW Garden Acres Road									
SW Clutter Road									
Coffee Creek Industrial Area Sewer Exten									
Lower Grahams Ferry Road Storm Outfall									
Regional Detention Pond									
Railroad Undercrossing Project									
Admin	-\$85,100	-\$87,700	-\$90,300	-\$93,000	-\$95,800	-\$98,700	-\$101,600	-\$104,700	-\$48,700
Finance Fees									
Total Expenditures	-\$5,192,300	-\$87,700	-\$90,300	-\$93,000	-\$95,800	-\$98,700	-\$101,600	-\$104,700	-\$48,700
Ending Fund Balance	\$0	\$0	\$0	\$0	\$0	\$0	\$0	\$0	\$0

VII. THE ESTIMATED AMOUNT OF TAX INCREMENT REVENUES REQUIRED AND THE ANTICIPATED YEAR IN WHICH INDEBTEDNESS WILL BE RETIRED

Table 7 shows the tax increment revenues, interest earnings, their allocation to loan repayments, reimbursements, and debt service.

It is anticipated that all debt will be retired by FYE 2042 (any outstanding bonds will be defeased). The maximum indebtedness is \$67,000,000 (sixty seven million dollars). The estimated total amount of tax increment revenues required to service the maximum indebtedness of \$67 million is \$99,602,388 and includes both tax increment revenues from permanent rate levies and division of tax revenues from the general obligation bond of the Sherwood School District as explained in Section IX.

There have been discussions with the State IFA for initial funding for the Area as tax increment revenues are predicated on development occurring within the Area. If the State IFA is able to help with the financing of the initial improvements, then parcels will become developable and the increment from any new development will help repay the State IFA loan.

The interest rate for the loans and bonds are estimated at 5% with varying terms. Some loans are assumed to have a period of interest only payments. Some loans are assumed to have a period of up to three years for funds to be drawn down. With few exceptions, the assumed financing plan maintains a debt service coverage ratio of at least 1.25 x total annual debt service payments. The large debt service payments shown in FYE 2042 are not intended to reflect a debt structure that requires a balloon payment in those years, but instead reflects the ability to repay all outstanding future debt service payments at that time.

The time frame of urban renewal is not absolute; it may vary depending on the actual ability to meet the maximum indebtedness. If the economy is slower, it may take longer; if the economy is more robust than the projections, it may take a shorter time period. The Agency may decide to issue bonds or take on loans on a different schedule, and that will alter the financing assumptions. These assumptions show one scenario for financing and this scenario is financially feasible.

Table 7 – Tax Increment Revenues and Allocations to Debt Service

DEBT SERVICE FUND	,							
	Total	2017-18	2018-19	2019-20	2020-21	2021-22	2022-23	2023-24
Resources								
Beginning Fund Balance		\$0	\$0	\$0	\$0	\$0	\$0	\$0
Interest Earnings	\$837,460	\$0	\$0	\$0	\$0	\$0	\$0	\$0
TIF for URA	\$99,602,388	\$56,448	\$312,345	\$534,733	\$800,024	\$1,080,267	\$1,375,916	\$1,687,650
Total Resources	\$99,602,388	\$56,448	\$312,345	\$534,733	\$800,024	\$1,080,267	\$1,375,916	\$1,687,650
Expenditures								
Debt Service								
Loan(s) from State - FYE 2018	-\$1,293,500	\$0	\$0	\$0	-\$646,750	-\$646,750	\$0	\$0
Refunding Loan - FYE 2023	-\$20,115,243						-\$1,058,697	-\$1,058,697
Loan(s) from State - FYE 2024	-\$1,585,000							\$0
Refunding Loan - FYE 2028	-\$25,945,640							
New Loan - FYE 2031	-\$16,850,940							
New Loan - FYE 2033	-\$17,252,160							
Repayment to SDC Fund	-\$2,000,000							
Total Debt Service	-\$85,042,483	\$0	\$0	\$0	-\$646,750	-\$646,750	-\$1,058,697	-\$1,058,697
Coverage Ratio		0.00	0.00	0.00	1.24	1.67	1.30	1.59
Transfer to Project Fund	-\$14,559,905	-\$56,448	-\$312,345	-\$534,733	-\$153,274	-\$433,517	-\$317,219	-\$628,953
Total Expenditures	-\$99,602,388	-\$56,448	-\$312,345	-\$534,733	-\$800,024	-\$1,080,267	-\$1,375,916	-\$1,687,650
Ending Fund Balance		\$0	\$0	\$0	\$0	\$0	\$0	\$0

Table 7 – Tax Increment Revenues and Allocations to Debt Service, page 2

DEBT SERVICE FUND									
	2024-25	2025-26	2026-27	2027-28	2028-29	2029-30	2030-31	2031-32	2032-33
Resources									
Beginning Fund Balance	\$0	\$0	\$0	\$0	\$0	\$0	\$0	\$0	\$0
Interest Earnings	\$0	\$0	\$0	\$0	\$0	\$0	\$0	\$0	\$0
TIF for URA	\$2,016,168	\$2,362,187	\$2,726,468	\$3,109,794	\$3,512,989	\$3,936,905	\$4,382,418	\$4,850,431	\$5,341,893
Total Resources	\$2,016,168	\$2,362,187	\$2,726,468	\$3,109,794	\$3,512,989	\$3,936,905	\$4,382,418	\$4,850,431	\$5,341,893
Expenditures									
Debt Service									
Loan(s) from State - FYE 2018	\$0	\$0	\$0	\$0	\$0	\$0	\$0	\$0	\$0
Refunding Loan - FYE 2023	-\$1,058,697	-\$1,058,697	-\$1,058,697	-\$1,058,697	-\$1,058,697	-\$1,058,697	-\$1,058,697	-\$1,058,697	-\$1,058,697
Loan(s) from State - FYE 2024	\$0	-\$792,500	-\$792,500	\$0	\$0	\$0	\$0	\$0	\$0
Refunding Loan - FYE 2028				-\$1,297,282	-\$1,297,282	-\$1,297,282	-\$1,297,282	-\$1,297,282	-\$1,297,282
New Loan - FYE 2031							-\$842,547	-\$842,547	-\$842,547
New Loan - FYE 2033									-\$862,608
Repayment to SDC Fund									
Total Debt Service	-\$1,058,697	-\$1,851,197	-\$1,851,197	-\$2,355,979	-\$2,355,979	-\$2,355,979	-\$3,198,526	-\$3,198,526	-\$4,061,134
Coverage Ratio	1.90	1.28	1.47	1.32	1.49	1.67	1.37	1.52	1.32
Transfer to Project Fund	-\$957,471	-\$510,990	-\$875,271	-\$753,815	-\$1,157,010	-\$1,580,926	-\$1,183,892	-\$1,651,905	-\$1,280,759
Total Expenditures	-\$2,016,168	-\$2,362,187	-\$2,726,468	-\$3,109,794	-\$3,512,989	-\$3,936,905	-\$4,382,418	-\$4,850,431	-\$5,341,893
Ending Fund Balance	\$0	\$0	\$0	\$0	\$0	\$0	\$0	\$0	\$0

Table 7 – Tax Increment Revenues and Allocations to Debt Service, page 3

DEBT SERVICE FUND									
	2033-34	2034-35	2035-36	2036-37	2037-38	2038-39	2039-40	2040-41	2041-42
Resources									
Beginning Fund Balance	\$0	\$20,776	\$2,271,226	\$3,098,239	\$5,875,256	\$8,818,963	\$11,841,402	\$14,944,968	\$18,131,932
Interest Earnings	\$0	\$104	\$11,356	\$15,491	\$29,376	\$44,095	\$59,207	\$74,725	\$90,660
TIF for URA	\$5,857,801	\$6,399,180	\$6,967,091	\$6,915,660	\$7,071,265	\$7,138,178	\$7,207,093	\$7,278,073	\$6,681,411
Total Resources	\$5,857,801	\$6,420,060	\$9,249,673	\$10,029,390	\$12,975,897	\$16,001,236	\$19,107,702	\$22,297,766	\$24,904,003
Expenditures									
Debt Service									
Loan(s) from State - FYE 2018	\$0	\$0							
Refunding Loan - FYE 2023	-\$1,058,697	-\$1,058,697	-\$1,058,697	-\$1,058,697	-\$1,058,697	-\$1,058,697	-\$1,058,697	-\$1,058,697	
Loan(s) from State - FYE 2024	\$0	\$0	\$0	\$0					
Refunding Loan - FYE 2028	-\$1,297,282	-\$1,297,282	-\$1,297,282	-\$1,297,282	-\$1,297,282	-\$1,297,282	-\$1,297,282	-\$1,297,282	-\$7,783,692
New Loan - FYE 2031	-\$842,547	-\$842,547	-\$842,547	-\$842,547	-\$842,547	-\$842,547	-\$842,547	-\$842,547	-\$7,582,923
New Loan - FYE 2033	-\$862,608	-\$862,608	-\$862,608	-\$862,608	-\$862,608	-\$862,608	-\$862,608	-\$862,608	-\$9,488,688
Repayment to SDC Fund			-\$2,000,000						
Total Debt Service	-\$4,061,134	-\$4,061,134	-\$6,061,134	-\$4,061,134	-\$4,061,134	-\$4,061,134	-\$4,061,134	-\$4,061,134	-\$24,855,303
Coverage Ratio	1.44	1.58	1.15	1.70	1.74	1.76	1.77	1.79	2.23
Transfer to Project Fund	-\$1,775,891	-\$87,700	-\$90,300	-\$93,000	-\$95,800	-\$98,700	-\$101,600	-\$104,700	-\$48,700
Total Expenditures	-\$5,837,025	-\$4,148,834	-\$6,151,434	-\$4,154,134	-\$4,156,934	-\$4,159,834	-\$4,162,734	-\$4,165,834	-\$24,904,003
Ending Fund Balance	\$20,776	\$2,271,226	\$3,098,239	\$5,875,256	\$8,818,963	\$11,841,402	\$14,944,968	\$18,131,932	\$0

VIII. FINANCIAL ANALYSIS OF THE PLAN

The estimated tax increment revenues through FY 2041/42, as shown above, are based on projections of the assessed value of development within the Area and the total tax rate that will apply in the Area. The assumptions include new development projects, as identified by the City of Wilsonville and minimum growth rates of existing assessed value at 3% for real property, 1% for personal and utility property, and 0% for manufactured property. There is substantial acreage in the Area that is undeveloped where the full future development value will add to the incremental assessed value of the Area.

Table 8 shows the assumptions on when development within the Area will come on the property tax rolls. These assumptions are informed by the Coffee Creek Funding and Marketing Plan prepared by FCS Group (April 5, 2011). The assumptions have been updated to reflect the final urban renewal area boundary, and to provide more generic and conservative assumptions on value and timing of development. The first year that significant exception value from new development is anticipated in the area is FYE 2019, based on the timing of building permits that have been submitted for projects in the area at the time this report was written. Full build out of the area is assumed to take 20 years, through FYE 2038.

Table 8 – New Development to go on Property Tax Rolls

	Exception AV Real	
FYE	Property	Total
2019	\$18,694,152	\$18,694,152
2020	\$19,255,302	\$19,255,302
2021	\$19,833,559	\$19,833,559
2022	\$20,428,926	\$20,428,926
2023	\$21,041,400	\$21,041,400
2024	\$21,672,693	\$21,672,693
2025	\$22,322,805	\$22,322,805
2026	\$22,991,737	\$22,991,737
2027	\$23,681,198	\$23,681,198
2028	\$24,391,189	\$24,391,189
`2029	\$25,123,421	\$25,123,421
2030	\$25,877,894	\$25,877,894
2031	\$26,654,607	\$26,654,607
2032	\$27,453,561	\$27,453,561
2033	\$28,276,466	\$28,276,466
2034	\$29,125,034	\$29,125,034
2035	\$29,999,264	\$29,999,264
2036	\$30,899,156	\$30,899,156
2037	\$31,826,422	\$31,826,422
2038	\$32,612,520	\$32,612,520

Source: ECONorthwest, informed by City of Wilsonville Coffee Creek Funding and Marketing Plan

Table 9 shows the projected incremental assessed value, projected tax rates that would produce tax increment revenues, and the annual tax increment revenues (adjusted for undercollection, penalties, and interest). These projections of increment are the basis for the

projections in Tables 6 and 7. The first year of tax increment collections is FY 2017/2018. Gross TIF is calculated by multiplying the tax rate times the excess value. The tax rate is per thousand dollars of value, so the calculation is "tax rate times excess value divided by one thousand". Adjustments are from undercollections and delinquencies. The tax rate includes permanent rates and the Sherwood School District general obligation bond. In FYE 2020 the tax rate reduces, due to the expiration of the Sherwood School District general obligation bond

Table 9 – Projected Incremental Assessed Value, Tax Rates, and Tax Increment Revenues

	110,0000			Tax Increment Finance Revenue					
								Cumulative	
FYE	Assessed Value	Frozen Base	Excess Value	Tax Rate	Gross TIF	Adjustments	Net TIF	TIF	
2017	\$86,979,833	\$84,613,785	\$0	0.0000	\$0	\$0	\$0	\$0	
2018	\$89,415,151	\$84,613,785	\$4,801,366	12.3754	\$59,419	(\$2,971)	\$56,448	\$56,448	
2019	\$110,453,856	\$84,613,785	\$25,840,071	12.7238	\$328,784	(\$16,439)	\$312,345	\$368,793	
2020	\$132,684,782	\$84,613,785	\$48,155,674	11.6887	\$562,877	(\$28,144)	\$534,733	\$903,526	
2021	\$156,160,832	\$84,613,785	\$72,039,832	11.6898	\$842,131	(\$42,107)	\$800,024	\$1,703,550	
2022	\$180,936,501	\$84,613,785	\$97,274,793	11.6898	\$1,137,123	(\$56,856)	\$1,080,267	\$2,783,817	
2023	\$207,067,920	\$84,613,785	\$123,897,153	11.6898	\$1,448,333	(\$72,417)	\$1,375,916	\$4,159,733	
2024	\$234,614,611	\$84,613,785	\$151,967,912	11.6898	\$1,776,474	(\$88,824)	\$1,687,650	\$5,847,383	
2025	\$263,637,892	\$84,613,785	\$181,549,913	11.6898	\$2,122,282	(\$106,114)	\$2,016,168	\$7,863,551	
2026	\$294,200,907	\$84,613,785	\$212,707,905	11.6898	\$2,486,513	(\$124,326)	\$2,362,187	\$10,225,738	
2027	\$326,370,414	\$84,613,785	\$245,510,315	11.6898	\$2,869,966	(\$143,498)	\$2,726,468	\$12,952,206	
2028	\$360,215,168	\$84,613,785	\$280,027,631	11.6898	\$3,273,467	(\$163,673)	\$3,109,794	\$16,062,000	
2029	\$395,807,707	\$84,613,785	\$316,334,190	11.6898	\$3,697,883	(\$184,894)	\$3,512,989	\$19,574,989	
2030	\$433,222,740	\$84,613,785	\$354,506,582	11.6898	\$4,144,111	(\$207,206)	\$3,936,905	\$23,511,894	
2031	\$472,537,225	\$84,613,785	\$394,623,711	11.6898	\$4,613,072	(\$230,654)	\$4,382,418	\$27,894,312	
2032	\$513,830,418	\$84,613,785	\$436,766,868	11.6898	\$5,105,717	(\$255,286)	\$4,850,431	\$32,744,743	
2033	\$557,185,674	\$84,613,785	\$481,021,521	11.6898	\$5,623,045	(\$281,152)	\$5,341,893	\$38,086,636	
2034	\$602,690,557	\$84,613,785	\$527,477,428	11.6898	\$6,166,106	(\$308,305)	\$5,857,801	\$43,944,437	
2035	\$650,435,258	\$84,613,785	\$576,227,071	11.6898	\$6,735,979	(\$336,799)	\$6,399,180	\$50,343,617	
2036	\$700,512,669	\$84,613,785	\$627,365,719	11.6898	\$7,333,780	(\$366,689)	\$6,967,091	\$57,310,708	
2037	\$753,020,192	\$84,613,785	\$680,993,242	11.6898	\$7,960,675	(\$398,034)	\$7,562,641	\$64,873,349	
2038	\$807,889,992	\$84,613,785	\$737,040,354	11.6898	\$8,615,854	(\$430,793)	\$8,185,061	\$73,058,410	
2039	\$831,990,946	\$84,613,785	\$761,141,308	11.6898	\$8,897,590	(\$444,880)	\$8,452,710	\$81,511,120	
2040	\$856,813,570	\$84,613,785	\$785,963,932	11.6898	\$9,187,761	(\$459,388)	\$8,728,373	\$90,239,493	
2041	\$882,379,503	\$84,613,785	\$811,529,865	11.6898	\$9,486,622	(\$474,331)	\$9,012,291	\$99,251,784	
2042	\$908,711,028	\$84,613,785	\$837,861,390	11.6898	9,794,432	(489,722)	9,304,710	108,556,494	

Source: ECONorthwest

Notes:

TIF is tax increment revenues

Tax rates are expressed in terms of dollars per \$1,000 of assessed value.

Changes in total tax rates are due to general obligation bonds with variable rates. These bonds are scheduled to be retired in FYE 2019, after which the total tax rate for the area will stabilize as the sum total of all permanent rates for affected taxing districts.

Revenue sharing is part of the 2009 legislative changes to urban renewal and means that, at thresholds defined in ORS 457.470, the impacted taxing jurisdictions will receive a share of the incremental growth in the area. The share is a percentage basis dependent upon the tax rates of the taxing jurisdictions. The first threshold is 10% of the original maximum indebtedness. At the 10% threshold, the Agency will receive the full 10% of the initial maximum indebtedness plus 25% of the increment above the 10% threshold and the taxing jurisdictions will receive 75% of the increment above the 10% threshold. The second threshold is set at 12.5% of the maximum indebtedness. If this threshold is met, revenue for the district would be capped at 12.5% of the maximum indebtedness, with all additional tax revenue being shared with affected taxing districts. This 12.5% threshold is not anticipated to be reached prior to the termination of this district.

Table 10 shows revenue sharing, projected to commence in FYE 2037, as the Area is projected to meet the revenue sharing target at 10% of initial maximum indebtedness in the

prior year. If assessed value in the Area grows more quickly than projected, the revenue sharing triggers would be reached at an earlier date.

Table 10 – Projected Revenue Sharing

		TIF	
FYE	Total	for URA	Shared
2017	\$0	\$0	\$0
2018	\$56,448	\$56,448	\$0
2019	\$312,345	\$312,345	\$0
2020	\$534,733	\$534,733	\$0
2021	\$800,024	\$800,024	\$0
2022	\$1,080,267	\$1,080,267	\$0
2023	\$1,375,916	\$1,375,916	\$0
2024	\$1,687,650	\$1,687,650	\$0
2025	\$2,016,168	\$2,016,168	\$0
2026	\$2,362,187	\$2,362,187	\$0
2027	\$2,726,468	\$2,726,468	\$0
2028	\$3,109,794	\$3,109,794	\$0
2029	\$3,512,989	\$3,512,989	\$0
2030	\$3,936,905	\$3,936,905	\$0
2031	\$4,382,418	\$4,382,418	\$0
2032	\$4,850,431	\$4,850,431	\$0
2033	\$5,341,893	\$5,341,893	\$0
2034	\$5,857,801	\$5,857,801	\$0
2035	\$6,399,180	\$6,399,180	\$0
2036	\$6,967,091	\$6,967,091	\$0
2037	\$7,562,641	\$6,915,660	\$646,981
2038	\$8,185,061	\$7,071,265	\$1,113,796
2039	\$8,452,710	\$7,138,178	\$1,314,532
2040	\$8,728,373	\$7,207,093	\$1,521,280
2041	\$9,012,291	\$7,278,073	\$1,734,218
2042	\$9,304,710	\$6,681,411	\$2,623,299

Source: ECONorthwest TIF is tax increment revenues

IX. IMPACT OF THE TAX INCREMENT FINANCING

This section describes the impact of tax increment financing of the new maximum indebtedness, both until and after the indebtedness is repaid, upon all entities levying taxes upon property in the urban renewal area.

The impact of tax increment financing on overlapping taxing districts consists primarily of the property tax revenues foregone on permanent rate levies as applied to the growth in assessed value in the Area. These projections are for impacts estimated through FYE 2042, and are shown in Tables 11a and 11b.

The Sherwood School District and the Northwest Regional Education Service District are not *directly* affected by the tax increment financing, but the amounts of their taxes divided for the urban renewal plan are shown in the following tables. Under current school funding law, property tax revenues are combined with State School Fund revenues to achieve per-student funding targets. Under this system, property taxes foregone, due to the use of tax increment financing, are substantially replaced with State School Fund revenues, as determined by a funding formula at the State level.

Tables 11a and 11b show the projected impacts to <u>permanent rate levies</u> of taxing districts as a result of this Plan. It assumes the growth as projected in Table 8 in this Report, in addition to general appreciation in real property assessed value. Table 11a shows the general government levies and Table 11b shows the education levies.

General obligation bonds and local option levies are impacted by urban renewal only if they were originally approved by voters in an election prior to October 6, 2001. There are no local option levies approved prior to October 6, 2001 that are in effect in the Coffee Creek urban renewal area. There is, however, one general obligation bond that will be impacted. For general obligation bonds, the impact is on the property owner, not on the taxing district. The assessor must assess a slightly higher rate to all properties in the taxing district to account for the division of taxes of the general obligation bond.

Table 11c shows the projected impact to the property owner as a result of a general obligation bond issued by the Sherwood School District prior to 2001. As a result of urban renewal, a property tax owner will pay an additional 15 cents per \$100,000 of value in 2018 and 82 cents per \$100,000 of value in 2019, totaling 97 cents of additional taxes per \$100,000 of value over the life of the district. This impact is only for two years as that is when the Sherwood School District Bond is set to expire. Any bonds issued after October of 2001 are not subject to urban renewal division of taxes.

Table 11a – Projected Impact on Taxing District Permanent Rate Levies - General Government

General Government								
	Washington	ington City of						
	County	Wilsonville	Metro	TVF&R	Port of Portland			
FYE	Perm	Perm	Perm	Perm	Perm	Subtotal		
2018	-\$10,165	-\$9,799	-\$402	-\$6,956	-\$320	-\$27,642		
2019	-\$54,703	-\$61,070	-\$2,354	-\$37,440	-\$1,720	-\$157,287		
2020	-\$101,944	-\$115,262	-\$4,419	-\$69,774	-\$3,207	-\$294,606		
2021	-\$152,507	-\$172,504	-\$6,611	-\$104,381	-\$4,797	-\$440,800		
2022	-\$205,929	-\$232,931	-\$8,927	-\$140,945	-\$6,478	-\$595,210		
2023	-\$262,288	-\$296,680	-\$11,370	-\$179,520	-\$8,251	-\$758,109		
2024	-\$321,713	-\$363,898	-\$13,946	-\$220,192	-\$10,120	-\$929,869		
2025	-\$384,338	-\$434,734	-\$16,661	-\$263,055	-\$12,090	-\$1,110,878		
2026	-\$450,298	-\$509,344	-\$19,520	-\$308,201	-\$14,165	-\$1,301,528		
2027	-\$519,740	-\$587,892	-\$22,530	-\$355,730	-\$16,350	-\$1,502,242		
2028	-\$592,813	-\$670,546	-\$25,698	-\$405,743	-\$18,648	-\$1,713,448		
2029	-\$669,673	-\$757,484	-\$29,030	-\$458,349	-\$21,066	-\$1,935,602		
2030	-\$750,483	-\$848,891	-\$32,533	-\$513,659	-\$23,608	-\$2,169,174		
2031	-\$835,410	-\$944,954	-\$36,215	-\$571,786	-\$26,280	-\$2,414,645		
2032	-\$924,627	-\$1,045,869	-\$40,082	-\$632,849	-\$29,086	-\$2,672,513		
2033	-\$1,018,313	-\$1,151,840	-\$44,143	-\$696,971	-\$32,034	-\$2,943,301		
2034	-\$1,116,659	-\$1,263,082	-\$48,407	-\$764,283	-\$35,127	-\$3,227,558		
2035	-\$1,219,861	-\$1,379,816	-\$52,880	-\$834,918	-\$38,374	-\$3,525,849		
2036	-\$1,328,121	-\$1,502,271	-\$57,573	-\$909,015	-\$41,779	-\$3,838,759		
2037	-\$1,318,317	-\$1,491,181	-\$57,148	-\$902,305	-\$41,471	-\$3,810,422		
2038	-\$1,347,979	-\$1,524,734	-\$58,434	-\$922,607	-\$42,404	-\$3,896,158		
2039	-\$1,360,735	-\$1,539,162	-\$58,987	-\$931,337	-\$42,805	-\$3,933,026		
2040	-\$1,373,872	-\$1,554,021	-\$59,557	-\$940,329	-\$43,219	-\$3,970,998		
2041	-\$1,387,403	-\$1,569,326	-\$60,143	-\$949,590	-\$43,644	-\$4,010,106		
2042	-\$1,273,662	-\$1,440,672	-\$55,213	-\$871,742	-\$40,066	-\$3,681,355		

Table 11b – Projected Impact on Taxing District Permanent Rate Levies - Education

Education						
NW Regional						
	Sherwood SD					
FYE	Perm	Perm	Perm	Subtotal	Total	
2018	-\$21,951	-\$1,290	-\$701	-\$23,942	-\$51,584	
2019	-\$118,132	-\$6,942	-\$3,775	-\$128,849	-\$286,136	
2020	-\$220,153	-\$12,938	-\$7,036	-\$240,127	-\$534,733	
2021	-\$329,343	-\$19,354	-\$10,526	-\$359,223	-\$800,023	
2022	-\$444,710	-\$26,134	-\$14,213	-\$485,057	-\$1,080,267	
2023	-\$566,419	-\$33,286	-\$18,103	-\$617,808	-\$1,375,917	
2024	-\$694,749	-\$40,828	-\$22,204	-\$757,781	-\$1,687,650	
2025	-\$829,989	-\$48,775	-\$26,526	-\$905,290	-\$2,016,168	
2026	-\$972,433	-\$57,146	-\$31,079	-\$1,060,658	-\$2,362,186	
2027	-\$1,122,396	-\$65,959	-\$35,872	-\$1,224,227	-\$2,726,469	
2028	-\$1,280,198	-\$75,232	-\$40,915	-\$1,396,345	-\$3,109,793	
2029	-\$1,446,180	-\$84,986	-\$46,220	-\$1,577,386	-\$3,512,988	
2030	-\$1,620,692	-\$95,242	-\$51,797	-\$1,767,731	-\$3,936,905	
2031	-\$1,804,095	-\$106,020	-\$57,658	-\$1,967,773	-\$4,382,418	
2032	-\$1,996,760	-\$117,342	-\$63,816	-\$2,177,918	-\$4,850,431	
2033	-\$2,199,079	-\$129,231	-\$70,282	-\$2,398,592	-\$5,341,893	
2034	-\$2,411,461	-\$141,712	-\$77,070	-\$2,630,243	-\$5,857,801	
2035	-\$2,634,329	-\$154,809	-\$84,193	-\$2,873,331	-\$6,399,180	
2036	-\$2,868,119	-\$168,548	-\$91,664	-\$3,128,331	-\$6,967,090	
2037	-\$2,846,946	-\$167,304	-\$90,988	-\$3,105,238	-\$6,915,660	
2038	-\$2,911,003	-\$171,068	-\$93,035	-\$3,175,106	-\$7,071,264	
2039	-\$2,938,549	-\$172,687	-\$93,915	-\$3,205,151	-\$7,138,177	
2040	-\$2,966,919	-\$174,354	-\$94,822	-\$3,236,095	-\$7,207,093	
2041	-\$2,996,139	-\$176,071	-\$95,756	-\$3,267,966	-\$7,278,072	
2042	-\$2,750,514	-\$161,637	-\$87,906	-\$3,000,057	-\$6,681,412	

Source: ECONorthwest. Please refer to the explanation of the schools funding in the preceding section

Table 11c – Projected Impact on Property Tax Payers Due to General Obligation Bonds

GO Bond Tax Rate			Property Tax Paid per \$100,000 AV						
FYE	Without UR	With UR	Impact of UR	W	ithout UR		With UR	Im	pact of UR
2018	1.0650	1.0665	0.0015	\$	106.50	\$	106.65	\$	0.15
2019	1.0593	1.0675	0.0082	\$	105.93	\$	106.75	\$	0.82
Total				\$	212.43	\$	213.40	\$	0.97

Source: ECONorthwest. Please refer to the explanation of the impacts of GO bonds in the preceding section

Table 12 shows the projected increased revenue to the taxing jurisdictions after tax increment proceeds are projected to be terminated. These projections are for FYE 2043.

Table 12 – Additional Revenues Obtained after Termination of Tax Increment Financing

		Tax Revenue in FYE 2043 (year after expiration) From Frozen From Excess			
Taxing District	Tax Rate	Base	Value	Total	
General Government					
Washington County	2.2284	\$188,553	\$1,896,853	\$2,085,406	
City of Wilsonville	2.5206	\$178,584	\$2,180,272	\$2,358,856	
Metro	0.0966	\$7,328	\$83,073	\$90,401	
TVF&R	1.5252	\$129,053	\$1,298,277	\$1,427,330	
Port of Portland	0.0701	\$5,932	\$59,670	\$65,602	
Subtotal		\$509,450	\$5,518,145	\$6,027,595	
Education					
Sherwood SD	4.8123	\$407,187	\$4,096,313	\$4,503,500	
PCC	0.2828	\$23,929	\$240,724	\$264,653	
NW Regional ESD	0.1538	\$13,014	\$130,917	\$143,931	
Subtotal		\$444,130	\$4,467,954	\$4,912,084	
Total		\$953,580	\$9,986,099	\$10,939,679	

X. COMPLIANCE WITH STATUTORY LIMITS ON ASSESSED VALUE AND SIZE OF URBAN RENEWAL AREA

State law limits the percentage of both a municipality's total assessed value and the total land area that can be contained in an urban renewal area at the time of its establishment to 25% for municipalities under 50,000 in population. As noted below, the frozen base, including all real, personal, personal, manufactured, and utility properties in the Area, is projected to be \$84,613,785. The total assessed value of the City of Wilsonville, **minus excess value** of the existing urban renewal areas is \$2,508,568,952. Excess value is the assessed value created above the frozen base in the urban renewal area. The total urban renewal assessed value is 7.31% of the total assessed value of the City, minus excess value, below the 25% statutory limitation. The Coffee Creek Urban Renewal Area contains 258.35 acres, including right-of-way, and the City of Wilsonville contains 4,805 acres. After accounting for the acreage in the other urban renewal areas, 24.57% of the City's acreage is in an urban renewal area, below the 25% statutory limitation.

Table 13 – Urban Renewal Area Conformance with Assessed Value and Acreage Limits

Urban Renewal Area	Frozen Base/AV	Acres
West Side URA	\$16,109,831	415
Year 2000 URA	\$44,499,418	454
TIF Zones		
27255 SW 95th Ave	\$17,938,434	26.07
26440 SW Parkway	\$12,582,201	24.98
26755 SW 95th Ave	\$7,675,439	9.76
Coffee Creek	\$84,613,785	258.35
Total in URAs	\$183,419,108	1188.16
City of Wilsonville*	\$2,508,568,952	4,835
Percent of Total	7.31%	24.57%

Source: City of Wilsonville, Clackamas County Assessor *less excess value

XI. RELOCATION REPORT

There is no relocation report required for the Plan. No specific acquisitions that would result in relocation benefits have been identified, however, there are plans to acquire land for infrastructure which may trigger relocation benefits in the future in the Area.

Appendix A: Sources Cited and Reviewed for Coffee Creek Existing Conditions Report Sources appear in order of citation in document.

"Coffee Creek Master Plan" Otak, Inc, DKS Associates, Inc. City of Wilsonville, October 15, 2007.

"Wilsonville Transportation Systems Plan" p 5-5, 5-6, 5-7, 5-17, 5-18, 5-19. DKS Associates and Angelo Planning Group, City of Wilsonville, June 17, 2013.

"City of Wilsonville Water Systems Master Plan" p 81, 107. Keller Associates, City of Wilsonville, September 6, 2012.

"City of Wilsonville Storm Water Master Plan" p 8-19. URS, City of Wilsonville, March, 2012.

"City of Wilsonville Wastewater Collection System Master Plan" p 20, 38, 113, 115, 123. Murray Smith and Associated, Inc. City of Wilsonville, November, 2014.

"City of Wilsonville Parks Master Plan" p 16. MIG, Inc. ECONorthwest, Mayer/Reed , September 17, 2007.

"Coffee Creek Industrial Area Infrastructure Analysis" FCS Group, March 29, 2011.

"Coffee Creek Funding and Marketing Plan" FCS Group, April 5, 2011.

ORDINANCE NO. 796

AN ORDINANCE MAKING CERTAIN DETERMINATIONS AND FINDINGS RELATING TO AND APPROVING THE COFFEE CREEK URBAN RENEWAL PLAN AND DIRECTING THAT NOTICE OF APPROVAL BE PUBLISHED

WHEREAS, the Urban Renewal Agency of the City of Wilsonville ("Agency"), as the duly authorized and acting urban renewal agency of the City of Wilsonville, Oregon, is proposing to undertake certain urban renewal activities in a designated area within the City pursuant to ORS Chapter 457; and

WHEREAS, the Agency, pursuant to the requirements of ORS Chapter 457, has caused the preparation of the Coffee Creek Urban Renewal Plan (the Plan) attached hereto as **Exhibit A** and thereby incorporated herein. The Plan authorizes certain urban renewal activities within the Coffee Creek Urban Renewal Area (the "Area"); and

WHEREAS, the Agency has caused the preparation of a certain Report Accompanying the Coffee Creek Urban Renewal Plan (the Report) attached hereto as **Exhibit B** and thereby incorporated herein to accompany the Plan as required under ORS 457.085(3); and

WHEREAS, the Agency forwarded the Plan and Report to the City's Planning Commission for their review and recommendation. They considered the Plan and Report on July 13, 2016 and passed a resolution recommending to the City Council that the Coffee Creek Urban Renewal Plan is supportive of and in conformance with the applicable goals and policies of the City of Wilsonville Comprehensive Plan. The record of this action is attached hereto as **Exhibit C** and thereby incorporated herein; and

WHEREAS, the Plan and the Report were forwarded on June 21, 2016 to the governing body of each taxing district affected by the Plan, and the Agency has thereafter consulted and conferred with each taxing district; and

WHEREAS, the City Council has not received written recommendations from the governing bodies of the affected taxing districts; and

WHEREAS, on May 17, 2016 the City met with the Washington County Commission to review the Plan, including proposed maximum indebtedness for the Plan; and

WHEREAS, the Washington County governing body approved a Resolution and Order establishing the Coffee Creek Urban Renewal Plan at their October 4, 2016 meeting; and

Ordinance No. 796 60

WHEREAS, the City caused notice of the hearing to be held before the City Council on the Plan, including the required statements of ORS 457.120(3), to be mailed to property owners within City's incorporated limits through the Boones Ferry Messenger and to the property owners of the unincorporated properties by direct mailing. The public notice language is attached hereto as **Exhibit D** and thereby incorporated herein; and

WHEREAS, on August 1, 2016 the City Council held a public hearing to review and consider the Plan, the Report, the recommendation of the Wilsonville Planning Commission and the public testimony received on or before that date and to receive additional public testimony; and

WHEREAS, after consideration of the record presented through this date, the City Council does by this Ordinance desire to approve the Plan.

NOW THEREFORE, THE COUNCIL OF THE CITY OF WILSONVILLE HEREBY ORDAINS THAT:

<u>Section 1</u>. The City Council herby determines and finds that the Plan complies with all requirements of ORS Chapter 457 and the specific criteria of 457.095(1) through (7), in that, based on the information provided in the Report, the Wilsonville Planning Commission recommendation, and the public testimony before the City Council:

- 1. The area designated in the Plan as the Coffee Creek Urban Renewal Area is blighted, as defined by ORS 457.010(1) and is eligible for inclusion within the Plan because of conditions described in the Report in the Section "Existing Physical, Social, and Economic Conditions and Impacts on Municipal Services", including the existence of inadequate streets and other rights of way, open spaces and utilities and underdevelopment of property (ORS 457.010(1)(e) and (g);
- 2. The rehabilitation and redevelopment described in the Plan to be undertaken by the Agency is necessary to protect the public health, safety or welfare of the City because absent the completion of urban renewal projects, the Area will fail to contribute its fair share of property tax revenues to support City services and will fail to develop and/or redevelop according the goals of the City's Comprehensive Plan:
- 3. The Plan conforms to the Wilsonville Comprehensive Plan and provides an outline for accomplishing the projects described in the Plan, as more fully described in the Plan and in the Wilsonville Planning Commission Recommendation;

Ordinance No. 796 61

- 4. The Plan conforms to the Wilsonville Economic Development Plan as more fully described in the Plan;
- 5. The acquisition of real property provided in the Plan is necessary for the development of infrastructure improvements in the Area; because the Agency does not own all the real property interests (e.g., rights-of-way, easements, fee ownership, etc.) that will be required to undertake and complete these projects as described in Chapter V of the Plan and Section IV of the Report; and
- 6. Residential displacement may occur to as a result of acquisition of land to complete infrastructure projects specified in the Plan. If residential displacement take place, the requirements of law will apply to the acquisition and relocation assistance processes and provisions made for displaced persons;
- 7. Adoption and carrying out the Plan is economically sound and feasible in that eligible projects and activities will be funded by urban renewal tax revenues derived from a division of taxes pursuant to section 1c, Article IX of the Oregon Constitution and ORS 457.440 and other available funding as more fully described in the Section "Financial Analysis of the Plan" of the Report;
- 8. The City shall assume and complete any activities prescribed it by the Plan; and
- 9. The Agency consulted and conferred with affected overlapping taxing districts prior to the Plan being forwarded to the City Council.

<u>Section 2</u>: In accordance with the findings set forth above, the public testimony and the information presented to the City Council, the City Council hereby approves the Coffee Creek Urban Renewal Plan and Report subject to approval by Washington County.

<u>Section 3</u>: Following approval by Washington County and the City of Wilsonville City Council, the City Recorder shall forward a copy of this ordinance to the Agency.

<u>Section 4</u>: The Agency shall thereafter deliver a copy of the Plan to Washington County to be recorded in the Records of Washington County, Oregon.

<u>Section 5</u>: The City Recorder, in accordance with ORS 457.115, shall publish notice of the adoption of the Ordinance approving the Plan including the provisions of ORS 457.135, in a Wilsonville newspaper no later than four days following adoption of this Ordinance.

Ordinance No. 796 62

Submitted to the Wilsonville City Council and read the first time at a regular meeting thereof on August 1, 2016 and scheduled for second reading at a regular meeting thereof on October 17, 2016, commencing at the hour of 7 pm at the Wilsonville City Hall.

Signature on file
Sandra C. King, MMC, City Recorder

ENACTED by the City Council on the 17th day of October, 2016, by the following

votes:

Yes:-4-

No:-0-

Sandra C. King, MMC, City Recorder

DATED and signed by the Mayor this day of October, 2016.

Signature on fil

SUMMARY OF VOTES:

Mayor Knapp - Yes

Councilor Starr - Yes

Councilor Lehan - Yes

Councilor Stevens - Yes

Councilor Fitzgerald - Excused

Attachments:

Exhibit A – Coffee Creek Urban Renewal Plan

Exhibit B – Report Accompanying on the Coffee Creek Urban Renewal Plan

Exhibit C – Planning Commission Report and Recommendation on the Coffee Creek Plan

Planning Commission Documents may be viewed at these two links:

Documents: http://www.ci.wilsonville.or.us/DocumentCenter/View/10598

Coffee Creek Urban Renewal PowerPoint Presentation

CC Urban Renewal PC 07.13.2016.Pdf

Exhibit D – Public Notice of Public Hearing for the Coffee Creek Urban Renewal Plan

Ordinance No. 796